

BOARD OF TRUSTEES Regular Meeting August 14, 2024 7:00 p.m.

- 1. CALL MEETING TO ORDER
- 2. <u>PLEDGE OF ALLEGIANCE</u>
- 3. <u>ROLL CALL</u>
- 4. <u>APPROVAL OF AGENDA</u>
- 5. PRESENTATIONS
- 6. PUBLIC HEARINGS
- 7. <u>PUBLIC COMMENT: Restricted to three minutes regarding items on this agenda</u> Note: This is an opportunity for comments only, questions to the Board will not be answered at this time. For specific answers to questions, please call Township Hall (989-772-4600)
- 8. CLOSED SESSION

9. <u>REPORTS/BOARD COMMENTS</u>

- A. Current List of Boards and Commissions Appointments as needed
- B. Board Member Reports

10. CONSENT AGENDA

- A. Communications
- B. Minutes July 24, 2024 Regular Meeting
- C. Accounts Payable
- D. Payroll
- E. Meeting Pay
- F. Fire Reports

11. <u>NEW BUSINESS</u>

- A. Discussion/Action: (Nanney) Introduction and First Reading of a proposed Ordinance to repeal outdated and unenforceable Township ordinances
- B. Discussion/Action: (Smith) Stone Ridge and Meadowbrook Subdivision Paving Special Assessment District Informal Petition
- C. Discussion/Action: (Smith) DWSRF ARPA Grant Division A Type 1 Water Well Bid Approval – Peerless Midwest

- D. Discussion/Action: (Stuhldreher) Consider approval of a Participation Agreement with the City of Mt. Pleasant to formalize funding commitment for the Mid-Michigan/GKB Pathway North Connection Project
- 12. <u>EXTENDED PUBLIC COMMENT: Restricted to 5 minutes regarding any issue</u> Note: This is an opportunity for comments only, questions to the Board will not be answered at this time. For specific answers to questions, please call Township Hall (989-772-4600)

13. MANAGER COMMENTS

14. FINAL BOARD MEMBER COMMENT

15. ADJOURNMENT

Hybrid Meeting Instructions for the Charter Township of Union Board of Trustees Meeting

The public can view all Union Township meetings live by clicking on our <u>YouTube Channel</u>. For those who would like to participate during public comment, you can do so via Zoom.

<u>Click here</u> to participate in the Zoom Meeting via computer or smart phone. (Meeting ID Enter "861 1599 5624" Password enter "926394"). Access to the electronic meeting will open at 6:50 p.m. and meeting will begin at 7:00 p.m.

Telephone conference call, dial (312-626-6799). Enter "861 1599 5624" and the "#" sign at the "Meeting ID" prompt, and then enter "926394" at the "Password" prompt. Lastly, re-enter the "#" sign again at the "Participant ID" prompt to join the meeting.

- All public comments for items on the agenda will be received during the Public Comment section of the Agenda and any issue not on the agenda will be received during the Extended Public Comment section of the Agenda.
- Computer/tablet/smartphone audience: To indicate you wish to make a public comment, please use the "Reactions" icon. **Next, click on the "Raise Hand" icon** near the bottom right corner of the screen.



- To raise your hand for telephone dial-in participants, press *9. You will be called on by the last three digits of your phone number for comments, at which time you will be unmuted by the meeting moderator.
- Please state your name and address for the minutes and keep public comments concise.

You will be called upon once all in-person comments have been received, at which time you will be unmuted by the meeting moderator.

Persons with disabilities needing assistance should call the Township office at (989) 772-4600. Persons requiring speech or hearing assistance can contact the Township through the Michigan Relay Center at 711. A minimum of one (1) business day of advance notice will be necessary for accommodation.

Charter Township

Planning Commissi	on Board Members (9 Me	mbers) 3 year term	
#	F Name	L Name	Expiration Date
1-BOT Representative	James	Thering	11/20/2024
2-Chair	Phil	Squattrito	2/15/2026
3-Vice Chair	Ryan	Buckley	2/15/2025
4-Secretary	Vac	cant	2/15/2025
5 - Vice Secretary	Jessica	Lapp	2/15/2026
6	Stan	Shingles	2/15/2027
7	Paul	Gross	2/15/2025
8	Nivia	McDonald	2/15/2026
9	Thomas	Olver	2/15/2027
Zoning Boar	rd of Appeals Members (!	5 Members, 2 Alternates)	3 year term
#	F Name	L Name	Expiration Date
1-Chair	Liz	Presnell	12/31/2025
2 -Vice Chair	Richard	Barz	12/31/2025
3- PC Rep	Ryan	Buckley	2/15/2025
4 -	Lori	Rogers	12/31/2026
5 -	Eric	Loose	12/31/2024
Alt. #1	David	Coyne	12/31/2024
Alt #2	Brian	Clark	12/31/2026
	Board of Review (3 N	lembers) 2 year term	
#	F Name	L Name	Expiration Date
1	Jeanette	Corbin	12/31/2024
2	Sarvjit	Chowdhary	12/31/2024
3	Bryan	Neyer	12/31/2024
Alt #1	Vac	cant	12/31/2024
Со	nstruction Board of Appe	als (3 Members) 2 year te	rm
#	F Name	L Name	Expiration Date
1	Joseph	Schafer	12/31/2025
2	Andy	Theisen	12/31/2025
3	William	Gallaher	12/31/2025
Hannah's Ba	rk Park Advisory Board (2	Members from Township) 2 year term
1	Mark	Stuhldreher	12/31/2024
2	John	Dinse	12/31/2025
	Chippewa River District L	ibrary Board 4 year term	
1	Ruth	Helwig	12/31/2027
2	Lynn	Laskowsky	12/31/2025



Board Expiration Dates

	EDA Board Members (9 Members) 4 year term							
#	F Name	L Name	Expiration Date					
1-Chair	Thomas	Kequom	4/14/2027					
2-VC/BOT Rep	Bryan	Mielke	11/20/2024					
3	James	Zalud	4/14/2027					
4	Richard	Barz	2/13/2025					
5	Robert	Bacon	1/13/2027					
6	Marty	Figg	6/22/2026					
7	Sarvjit	Chowdhary	6/22/2027					
8	Jeff	Sweet	2/13/2025					
9	David	Coyne	3/26/2026					
	Mid Michigan Area Cable	Consortium (2 Members)						
#	F Name	L Name	Expiration Date					
1	Kim	Smith	12/31/2025					
2	vacan	t seat						
Cultural and	Recreational Commissio	on (1 seat from Township)	3 year term					
#	F Name	L Name	Expiration Date					
1	Robert	Sommerville	12/31/2025					
Mt. Pleasant Airport	Joint Operations and Mg	mt Board (1 seat from Tov	wnship) 3 year term					
#	F Name	L Name	Expiration Date					
1 - Union Township	Rodney	Nanney	12/31/2026					

2024 CHARTER TOWNSHIP OF UNION Board of Trustees Regular Meeting Minutes

A regular meeting of the Charter Township of Union Board of Trustees was held on July 24, 2024, at 7:00 p.m. at the Union Township Hall.

Meeting was called to order at 7:00 p.m.

Smith moved Brown supported to appoint Trustee Bills as temporary Clerk. Vote: Ayes: 5 Nays: 0. Motion carried.

Roll Call Present: Supervisor Mielke, Trustee Bills, Trustee Brown, Trustee Smith and Trustee Thering Excused: Clerk Cody (arrived 7:15 p.m.) Treasurer Rice

Approval of Agenda

Smith moved Bills supported to approve the agenda as presented. Vote: Ayes: 5 Nays: 0. Motion carried.

Presentation

Public Hearing

Public Comment

Open: 7:02 p.m.

Lori Rogers, 2248 Cornerstone Dr., expressed appreciation for what she has learned attending the meetings and emphasized the need for the Democratic and Republican parties to work together. Closed: 7:03 p.m.

Reports/Board Comments

A. Current List of Boards and Commissions – Appointments as needed.

- B. July Monthly Activity Report
- C. Planning Commission, EDA, and ZBA updates by Community and Economic Development Director

D. Board Member Reports

Thering gave an update on the July 18th Planning Commission meeting.

Brown gave an update on the July 22nd City Commissioner meeting.

Smith gave updates on the Isabella County Road Commission meeting and the Isabella County Commissioners meeting.

Mielke gave an update on the July 18th Economic Development Authority meeting

Consent Agenda

- A. Communications
- B. Minutes July 10, 2024 Regular Meeting
- C. Accounts Payable
- D. Payroll
- E. Meeting Pay
- F. Fire Reports
- G. Resolution of support of Mt. Pleasant Brewing, LLC Small Distillery Licensing Application for 3068 Jen's Way
- H. Resolution to authorize Consumers Energy to add a new streetlight for Independence Dr.
- I. 2024 Manhole Rehabilitation Bids
- J. Summerton Road Traffic, Engineering, Speed Study Resolution

Bills moved Smith supported to approve the consent agenda as presented. Roll Call Vote: Ayes: Mielke, Cody, Bills, Brown, Smith, and Thering. Nays: 0. Motion carried.

New Business

A. **Discussion/Action: (Stuhldreher) Policy Governance 2.0 Executive Constraints** Discussion by the board

B. <u>Discussion/Action: (Teall) Policy Governance 2.5 Financial Conditions and Activities</u> Discussion by the board

C. <u>Discussion/Action: (Board of Trustees) Policy Governance 4.4 Township Management Team</u> <u>Performance</u>

Discussion by the board

EXTENDED PUBLIC COMMENT: RESTRICTED TO 5 MINUTES REGARDING ANY ISSUE

Open: 7:41 p.m. No comments were offered. Closed: 7:41 p.m.

MANAGER COMMENTS

- Welcomed the Townships new Skilled Labor Employee, Jacob Plont.
- Gave a reminder that the Hall will be closed to the public, but fully staff, for the election on August 6th.
- Informed the Board to expect to see a Participation Agreement with the City to fund a pathway to Mission Creek Park at the next meeting.

FINAL BOARD MEMBER COMMENT

Brown – Stated for the record that the warrants looked good for the consent agenda Bills – Hopes everyone is enjoying the weather.

Mielke – Primary Election is August 6th and encouraged everyone to get out and exercise their right to vote.

ADJOURNMENT

Bills moved Smith supported to adjourn the meeting at 7:49 p.m. Vote: Ayes: 6. Nays: 0. Motion carried.

APPROVED BY:

Lisa Cody, Clerk

Bryan Mielke, Supervisor

(Recorded by Tera Green)

08/08/2024 06:20 PM User: SHERRIE

CHECK REGISTER FOR CHARTER TOWNSHIP OF UNION CHECK DATE FROM 07/25/2024 - 08/14/2024

DB: Union Check Date Bank Check Vendor Vendor Name Description Amount Bank 101 POOLED CHECKING 08/08/2024 101 716(E) 00146 CONSUMERS ENERGY 1876 S LINCOLN RD 17.82 2279 S MERIDIAN RD 24.86 4511 E RIVER RD 14,285.06 5144 BUDD ST 36.07 5142 BUDD ST. 136.27 1776 E PICKARD RD 126.06 2180 S LINCOLN RD 61.01 2010 S LINCOLN RD 898.07 800 CRAIG HILL RD 46.11 4520 E RIVER RD 196.85 5076 S MISSION RD 1,266.28 900 MULBERRY LN 64.25 5240 E BROOMFTELD RD 1,044.06 2270 NORTHWAY DR 35.55 5525 E REMUS RD 66.13 5537 E BROADWAY RD 71.22 1933 S ISABELLA RD 564.34 1660 BELMONT DR 110.26 2188 E PICKARD RD 104.32 1876 E PICKARD RD 48.97 193.95 2495 E DEERFIELD RD 2424 W MAY ST 716.73 1633 S LINCOLN RD 218.91 2279 S MERIDIAN RD 2,274.00 5319 E AIRPORT 48.63 4797 S MISSION ST BARN 319.70 4795 S MISSION ST 3,601.01 1046 S MISSION ST 98.21 5228 S ISABELLA RD 8,888.55 4822 ENCORE BLVD 111.46 3998 E DEERFIELD RD 63.45 5369 S CRAWFORD RD 55.94 3248 S CONCOURSE DR 151.00 4244 E BLUE GRASS RD 171.88 1605 SCULLY RD 41.67 STREETLIGHT(S) 2,038.45 48858 LED LIGHT RD 502.66 2010 S LINCOLN RD L4 LIGHT 84.84 2055 ENTERPRISE DR MAIN 226.56 39,011.16 V 08/08/2024 101 717(E) 00146 VOID Void Reason: Created From Check Run Process VOID V 08/08/2024 101 718(E) 00146 Void Reason: Created From Check Run Process 08/07/2024 101 719(E) 01105 MASTERCARD MASTERCARD CRAWFORD 135.15 MASTERCARD BEBOW 1,351.79 MASTERCARD WALDRON 225.00 149.90 MASTERCARD DEARING MASTERCARD MCBRIDE 2,702.13 MASTERCARD ROCKAFELLOW 39.99 MASTERCARD RICE 35.98 69.98 MASTERCARD FUSSMAN

MASTERCARD STUHLDREHER

Page: 1/3

008189.16

Page: 2/3

08/08/2024 06:20 PM User: SHERRIE

DB: Union

CHECK REGISTER FOR CHARTER TOWNSHIP OF UNION

CHECK DATE FROM 07/25/2024 - 08/14/2024

Check Date	Bank	Check	Vendor	Vendor Name	Description	Amount
					MASTERCARD HOHLBIEN	56.08
					MASTERCARD OCKERT	832.66
					MASTERCARD THEISEN	26.96
					MASTERCARD NANNEY	80.00
					MASTERCARD PETERS	151.00
					MASTERCARD TEALL	67.83
					MASTERCARD TEALL MASTERCARD COFFELL	224.34
					MADIENCAND COFFEEL	6,337.95
	1.0.1	200 (2)	01105			
3/07/2024	101	720(E)	01105 Vo	VOID id Reason: Created From Check Run	Process	
8/08/2024	101	721(E)	01186	COYNE PROPANE LLC	PROPANE FOR BROADWAY TOWER	300.25
-,,		(_)				
3/14/2024	101	25649	01358	21ST CENTURY MEDIA-MICHIGAN	NOTICE FOR SIDEWALK ORDINANCE 24-02	403.18
					RENTAL INSPECTOR CLASSIFIED AD	895.00
					NOTICE OF PUBLIC HEARING-ZONING ORDINANC	192.15
					BOARD OF TRUSTEES MEETING-JUN 2024	210.50
					NOTICE FOR SIDEWALK ORDINANCE	275.80
					NOTICE OF ADOPTION-PRIVATE ROAD ORDINANC	275.80
					JOB POSTING AD-SKILLED LABORER	549.00
						2,801.43
3/14/2024	101	25650	00020	JAMES ALWOOD	WELL SITE LEASE-JULY 2024	480.32
5/14/2024	TOT	20000	00020	STERES TEMOOD		400.32
3/14/2024	101	25651	01703	AMAZON CAPITAL SERVICES	RESTROOM CLOSED SIGNS FOR PARKS	125.94
					INK MAINTENANCE BOX -SHOP PRINTER	28.41
					DESKTOP WHITEBOARD DRY ERASE BOARD	31.98
						186.33
3/14/2024	101	25652	01893	ASPLUNDH TREE EXPERT	REFUND RENTAL DEPOSIT-JAMESON HALL	250.00
3/14/2024	101	25653	00084	B S & A SOFTWARE	ANNUAL BS&A SUPPORT 8-1-24 TO 8-1-25	9,084.00
3/14/2024	101	25654	01240	BRAUN KENDRICK FINKBEINER PLC	APPRAISAL-JAMESTOWN APARTMENTS LLC	6,500.00
3/14/2024	101	25655	00095	C AND C ENTERPRISES INC	JANITORIAL SUPPLIES FOR TWP HALL	213.50
5/14/2024	TOT	23033	00095	C AND C ENTERTRIBES INC	C-FOLD TOWELS FOR WWTP	144.50
					MULTIFOLD TOWELS FOR WTR PLANT	39.50
					TOWEL, TISSUE, CLOROX WIPES FOR WTR PLAN	212.75
					JANITORIAL SUPPLIES-WWTP	395.05
					C-FOLD TOWELS FOR WWTP	144.50
					JANITORIAL SUPPLIES FOR PARKS	330.90
						1,480.70
3/14/2024	101	25656	00116	CENTRAL PLUMBING	CLEAR PLUGGED TOILET-PARKS	120.00
8/14/2024	101	25657	01784	CIVICPLUS LLC.	MUNICODE ANNUAL SUPPORT 10/1/24-10/1/25	900.00
8/14/2024	101	25658	00129	CMS INTERNET, LLC	REPLACE BATTERY-LIFT STATION #2	67.58
	T 0 T	20000	00120	SHO INTERNET, LEG	COMPUTER USB HUB-BLDG CLERK COMPUTER	45.99
					VEEAM BACKUP RENEWAL & UPGRADE	1,112.74
						1,226.31
3/14/2024	101	25659	01242	CULLIGAN WATER	BOTTLED WATER FOR WTR/SWR DEPT	92.00
3/14/2024	101	25660	00201	ELHORN ENGINEERING COMPANY	BULK CHLORINE/LIQUID AQUADENE	5,941.00
3/14/2024	101	25661	00257	GOURDIE FRASER INC	EGLE DWSRF PROJECT PLAN-PHASE I & II	16,023.13
2/14/2024	101	25662	00261	CDAINCED		721 40
8/14/2024	101	25662	00261	GRAINGER	SURGE PROTECTION-LIFT STN #3 & SPARE	731.49
					PARTS FOR TERTIARY FILTER	184.11
						009^{915.60}
						009

08/08/2024 06:20 PM User: SHERRIE DB: Union

CHECK REGISTER FOR CHARTER TOWNSHIP OF UNION CHECK DATE FROM 07/25/2024 - 08/14/2024

Check Date	Bank	Check	Vendor	Vendor Name	Description	Amount
08/14/2024	101	25664	00290	HOTSY OF MID-MICHIGAN	PUMP MAINTENANCE & OIL CHANGE	400.90
8/14/2024	101	25665	01857	JBS CONTRACTING	PERFORMANCE BOND REFUND	500.00
8/14/2024	101	25666	01982	SHILA KIANDER	IAAO ASSESSING CONFERENCE	40.00
8/14/2024	101	25667	00422	MICHIGAN PIPE & VALVE-MT. PLEASANT	BLIND FLANGE/FF FLG GASKET	162.00
8/14/2024	101	25668	00424	MICHIGAN RURAL WATER ASSN.	ANNUAL MEMBERSHIP DUES	825.00
8/14/2024	101	25669	01255	MID MICHIGAN SECURITY	INSTALLED NEW BATTERY FOR ALARM-TWP HALL	188.80
8/14/2024	101	25670	00463	MT PLEASANT HEATING AND AIR COND	SERVICE AIR CONDITIONING-TWP HALL	147.00
8/14/2024	101	25671	00539	PRINTING SYSTEMS INC	VOTER&AV BALLOT INSTRUCTION SHEETS	302.80
					VOTER ID INFORMATION CARDS	327.41
						630.21
						630.21
8/14/2024	101	25672	01897	ROBERT HALF	TEMP WORKER-ACCT SPECIALIST ROLE	2,095.06
					TEMP WORKER-ACCT SPECIALIST ROLE	2,095.06
					TEMP WORKER-ACCT SPECIALIST ROLE	2,088.83
					TEMP WORKER-ACCT SPECIALST ROLE	1,468.49
						7,747.44
8/14/2024	101	25673	01595	ROMANOW BUILDING SERVICES	JANITORIAL SERVICES TWP HALL-JUL 2024	527.14
					JANITORIAL SERVICES WWTP-JUL 2024	316.29
					JANITORIAL SERVICES WTR PLANT-JUL 2024	316.29
						1,159.72
8/14/2024	101	25674	00597	SHERWIN WILLIAMS	PAINT FOR PARKS	279.74
8/14/2024	101	25675	01979	SMART BUSINESS SOURCE	INK PENS AND CORRECTION TAPE-TWP HALL	76.96
3/14/2024	101	25676	01771	SMART SOURCE LLC	WTR/SWR BILLING CARDS	502.87
3/14/2024	101	25677	00629	STU'S ELECTRIC MOTOR	BALL BEARING SHOP SUPPLIES	502.00
3/14/2024	101	25678	01495	MARK STUHLDREHER	ROTARY DUES AND 1/2 MEMBERSHIP	153.00
3/14/2024	101	25679	00668	UNITED PARCEL SERVICE	SHIPPING FOR WTR PLANT	11.33
8/14/2024	101	25680	01032	UNITED STATES POSTAL SERVICE	REPLENISH PERMIT #11 WATER/SEWER BILLING	1,200.00
8/14/2024	101	25681	01013	USA BLUE BOOK	REPLACEMENT PAPER FILTER W/PREFILTER FOR	454.86
					THERMOMETER AND BUFFER SOLUTION	498.29
						953.15
8/14/2024	101	25682	01314	VERIZON WIRELESS	CELL PHONES 6/16/24 TO 7/15/24	864.58
8/14/2024	101	25683	00703	WASTE MANAGEMENT OF MICHIGAN INC	DUMPSTER SERVICE WTR PLANT-AUG 2024	50.21
					DUMPSTER SERVICE SHOP-AUG 2024	49.71
					DUMPSTER SERVICE WWTP-AUG 2024	290.07
					DUMPSTER SERVICE JAMESON PARK-JUL 2024	121.75
					DUMPSTER SERVICE TWP HALL-AUG 2024	75.44
					DUMPSTER SERVICE MCDONALD PARK-AUG 2024	150.61
						737.79

101 TOTALS:

Total of 41 Checks: Less 3 Void Checks:

Total of 38 Disbursements:

108,788.15 0.00

108,788.15

Charter Township of Union Payroll

Check Date: 8/1/24 Pay Period End Date: 7/27/24

NOTE: PAYROLL TRANSFER NEEDED

General Fund	\$ 47,552.14
Fire Fund	
EDDA	
WDDA	
Sewer Fund	36,477.56
Water Fund	34,284.63
Total To Transfer from Pooled Savings	\$ 118,314.33

NOTE: CHECK TOTAL FOR TRANSFER

Gross Payroll	\$	82,382.91
Employer Share Medicare	-	1,144.60
Employer Share SS		4,894.02
SUI		34.90
Pension-Employer Portion		6,393.62
Workers' Comp		484.42
Life/LTD		634.69
Dental		1,290.60
Health Care		23,385.60
Vision		353.00
Vision Contribution		(176.49)
Health Care Contribution		(2,581.60)
Flex Administrators		-
Cobra/Flex Administration		-
PCORI Fee		74.06
Total Transfer to Payroll Checking	\$	118,314.33

CHARTER TOWNSHIP OF UNION MEETING PAY REQUEST FORM

(See Governance Policy 3.10 for additional details)

BOARD MEMBER:

Connie Lee Bills

MONTH, YEAR:

May, 2024

Date	Meeting	Time A	Total	
MM/DD	· · · · · · · · · · · · · · · · · · ·	1br or less	More than Hr	
5/24	Intergovernmental Affairs Liaison	\checkmark		\$ 50
		· · · · · · · · · · · · · · · · · · ·		
	and the second	•		
· · · · ·				
	······································			
	, 1			
	· · · ·			
l				

Signature:

Date: 7/23/24

- 1. This form is to be filled out by the board member at the conclusion of each calendar month. Request forms should be sent to the Finance Department. Following approval by the Board of Trustees, the meetings will be paid in the next payroll run.
- 2. Only list those meetings that you have attended. For extra meetings that a member of the Board of Trustees attends and are eligible for "meeting pay", \$50 will be paid for meetings that are 1 hour or less and \$75 for meetings over 1 hour. The meeting pay request form must be filled out with the date of the meeting, the name of the meeting attended, the length of the meeting and the pay requested for each meeting.
- 3. The Township Supervisor, Clerk, and Treasurer shall not receive any meeting pay for attending meetings during regular township business hours of Monday through Friday 8:30 am to 4:30 pm.

012

CHARTER TOWNSHIP OF UNION MEETING PAY REQUEST FORM

(See Governance Policy 3.10 for additional details)

BOARD MEMBER:

Connie Lee Bills

MONTH, YEAR:

June, July, 2024

Date MM/DD	Meeting	Time A	ttended More than Hr	Total
6/25	Election Commission			\$ 50
7/2	Election Commission	\checkmark	• · и ⁻	\$ 50
1110				
	and an analysis of the second seco			

Signature:

1. This form is to be filled out by the board member at the conclusion of each calendar month. Request forms should be sent to the Finance Department. Following approval by the Board of Trustees, the meetings will be paid in the next payroll run.

- 2. Only list those meetings that you have attended. For extra meetings that a member of the Board of Trustees attends and are eligible for "meeting pay", \$50 will be paid for meetings that are 1 hour or less and \$75 for meetings over 1 hour. The meeting pay request form must be filled out with the date of the meeting, the name of the meeting attended, the length of the meeting and the pay requested for each meeting.
- 3. The Township Supervisor, Clerk, and Treasurer shall not receive any meeting pay for attending meetings during regular township business hours of Monday through Friday 8:30 am to 4:30 pm.

e mere Salari Mangalari

013

7/23/24

Date:

CHARTER TOWNSHIP OF UNION MEETING PAY REQUEST FORM

(See Governance Policy 3.10 for additional details)

BOARD MEMBER:

Brian Smith

MONTH, YEAR:

June / July 2024

Date MM/DD	Meeting	Time Attended	Total
6/4	BOC Work Session		\$ 50
6/18	BOC Work Session	1	\$ 75
7/2	Election Commission	\checkmark	\$ 50
7/11	County Road Commission	\checkmark	\$ 50
7/16	BOC Work Session	\checkmark	\$ 75
	·····		

Signature: But A. A

Date: $\eta - \partial 4 - \partial 4$

- 1. This form is to be filled out by the board member at the conclusion of each calendar month. Request forms should be sent to the Finance Department. Following approval by the Board of Trustees, the meetings will be paid in the next payroll run.
- 2. Only list those meetings that you have attended. For extra meetings that a member of the Board of Trustees attends and are eligible for "meeting pay", \$50 will be paid for meetings that are 1 hour or less and \$75 for meetings over 1 hour. The meeting pay request form must be filled out with the date of the meeting, the name of the meeting attended, the length of the meeting and the pay requested for each meeting.
- 3. The Township Supervisor, Clerk, and Treasurer shall not receive any meeting pay for attending meetings during regular township business hours of Monday through Friday 8:30 am to 4:30 pm.



Date: Tuesday, July 23, 2024



Alarm Date between

2024-07-14

and 2024-07-20

District	NFIRS Number	Alarm Date	Incident Type Code	Incident Type	Apparatus Name	Personnel Count	Alarms
Union Township	0000503			-			
		7/14/2024 3:01:00 AM	611	Dispatched & canceled en route	ENG 33	2	1
						Total Responding 2	
Union Township	0000505						
		7/14/2024 6:58:21 AM	733	Smoke detector activation due to malfunction	ENG 33	2	1
						Total Responding 2	
Union Township	0000506						
		7/14/2024 7:33:18 PM	736	CO detector activation due to malfunction	ENG 33	2	1
						Total Responding 2	

Union Township	0000512						
		7/16/2024 4:08:22 PM	322	Motor vehicle accident with injuries	ENG 32	2	1
						Total Responding 2	
Union Township	0000515						
		7/18/2024 3:50:40 PM	412	Gas leak (natural gas or LPG)	ENG 33	3	1
						Total Responding 3	
Union Township	0000518						
		7/19/2024 7:20:32 AM	130	Mobile property (vehicle) fire, other	C 31	1	2
		7/19/2024 7:20:32 AM	130	Mobile property (vehicle) fire, other	ENG 33	2	2
		7/19/2024 7:20:32 AM	130	Mobile property (vehicle) fire, other	POV	5	2
						Total Responding 8	

Union Township	0000522						
		7/19/2024 11:26:24 PM	700	False alarm or false call, other	ENG 33	2	1
						Total Responding 2	
	Total Runs					Total	
	7					Responding 21	

Note: Alarms 1=Duty Crew 2=Paged Off Duty Full-time 3=Paged Paid-on-Call Firefighters 4=Paged All



Date: Tuesday, August 6, 2024



Alarm Date between

2024-07-21

and 2024-07-27

District	NFIRS Number	Alarm Date	Incident Type Code	Incident Type	Apparatus Name	Personnel Count	Alarms
Union Township	0000527						
		7/21/2024 7:10:01 AM	745	Alarm system activation, no fire - unintentional	ENG 33	2	1
						Total Responding 2	
Union Township	0000532						
		7/22/2024 9:31:20 AM	311	Medical assist, assist EMS crew	ENG 33	2	1
						Total Responding 2	
Union Township	0000533						
		7/22/2024 10:05:34 AM	324	Motor vehicle accident with no injuries.	ENG 33	2	1
						Total Responding 2	

Union Township	0000537						
		7/23/2024 5:31:23 PM	321	EMS call, excluding vehicle accident with injury	ENG 33	2	1
						Total Responding 2	
	0000542						
	0000542	7/26/2024 8:14:35 AM	745	Alarm system activation, no fire - unintentional	ENG 33	2	1
	0000542		745		ENG 33	2 Total Responding 2	1
Union Township	0000542 Total Runs		745		ENG 33	Total	1

Note: Alarms 1=Duty Crew 2=Paged Off Duty Full-time 3=Paged Paid-on-Call Firefighters 4=Paged All



Date: Tuesday, August 6, 2024



Alarm Date between

2024-07-28

and 2024-08-03

District	NFIRS Number	Alarm Date	Incident Type Code	Incident Type	Apparatus Name	Personnel Count	Alarms
Union Township	0000549						
		7/28/2024 2:46:52 PM	412	Gas leak (natural gas or LPG)	ENG 33	2	1
						Total Responding 2	
Union Township	0000555						
		7/29/2024 9:33:26 AM	321	EMS call, excluding vehicle accident with injury	ENG 33	2	1
						Total Responding 2	
Union Township	0000556						
		7/29/2024 7:16:10 PM	444	Power line down	ENG 33	2	4
		7/29/2024 7:16:10 PM	444	Power line down	POV	12	4

						Total Responding 14	
Union Township	0000559						
		7/31/2024 11:04:00 PM	745	Alarm system activation, no fire - unintentional	ENG 33	2	1
						Total Responding 2	
Union Township	0000561						
		8/1/2024 10:57:07 PM	733	Smoke detector activation due to malfunction	ENG 33	2	1
						Total Responding 2	
Union Township	0000562						
		8/2/2024 1:29:40 AM	311	Medical assist, assist EMS crew	ENG 33	2	1
						Total Responding 2	
	Total Runs 6					Total Responding 24	

Note: Alarms 1=Duty Crew 2=Paged Off Duty Full-time 3=Paged Paid-on-Call Firefighters 4=Paged All



то:	Board of Trustees	Date: July 16, 2024							
FROM:	Mark Stuhldreher, Township Manager		DATE FOR BOARD CONSIDERATION:		8/14/2024				
ACTION REQUESTED: To introduce and conduct a First Reading for a proposed ordinance to repeal outdated and unenforceable Township ordinances.									
	Current Action	Х	Emergency						
F	unds Budgeted: If Yes	Account #	No	N/A X	(

BACKGROUND INFORMATION

Per the Board of Trustees' direction, the Township Administration has evaluated many of the existing Township ordinances, and has prepared updates as needed to be consistent with the Board's Global Ends. As part of that ongoing review and in consultation with the Township Attorney, the following four (4) existing ordinances were determined to be outdated and unenforceable due to conflicts with state laws and other Township ordinances. Accordingly, these ordinances are recommended to the Board of Trustees for repeal:

Junk Yard Ordinance of February 7, 1957.

<u>This ordinance</u> established a requirement for payment of an annual licensing fee of \$25.00 by owners and operators of "*junk yards and places for dismantling, wrecking and disposing of the junk and/or refuse material of* automobiles." The ordinance further set several standards for location and setbacks from roads and "*any residence or house, church, school or any public building,*" similar to zoning requirements.

For administrative purposes, the ordinance references in part "the commissioner of the department of public safety <u>at East Lansing, Michigan</u>." The only enforcement mechanism in the ordinance for noncompliance is "revoking any license herein granted." Nothing in the ordinance requires removal or clean-up of a site where a license has been revoked.

This ordinance has also been in conflict with the equivalent and more comprehensive "junk yard" provisions of the Township's zoning ordinances as adopted in 1971, 1981, 1991, and 2020.

Several junk yards exist in the Township, including a "snowmobile and motorcycle graveyard" at 4101 E. River Road, Top of the Hill Recycling, LLC at735 S Mission Road, and W Wing Auto Parts at 4517 Packard Road. A preliminary review found that this ordinance and annual licensing payment requirement has not been applied to any of these existing businesses.

For these reasons, the Township Administration recommends that this ordinance be repealed.

Ordinance No. 1983-1 Establishing Procedures and Standards re: License to Sell Beer and Wine or Spirits.

<u>Ordinance No. 1983-1</u> purports to establish an additional, Township-based annual licensing requirement for beer, wine, and liquor sales in the Township. However, the Township Attorney has

confirmed that it is in conflict with current state law and should be considered unenforceable. Licensing for businesses that make, transport, or sell beer, wine, and liquor is primarily within the jurisdiction of the State of Michigan. Township jurisdiction is limited to making recommendations to the state Liquor Control Commission related to issuance of a requested license. For these reasons, the Township Administration recommends that this ordinance be repealed.

Adult Entertainment Businesses Ordinance No. 1989-9.

Ordinance No. 1989-9 establishes zoning ordinance-like standards for a set of activities described as *"special regulated uses,"* such as adult bookstores, adult mini motion picture theaters, massage establishments, steam baths, health clubs, taxi dance halls, and establishments for the consumption of beer or intoxicating liquor on the premises which also have adult entertainment. The ordinance sets specific setback standards and requires an application to be submitted to the "Township Zoning Official" for Planning Commission approval.

The ordinance as written appears to inappropriately regulate massage therapists and health clubs as "adult entertainment" businesses. In addition, the standards and review process outlined in this ordinance are in direct conflict with equivalent provisions of the Township's zoning ordinances as adopted in 1991 and 2020. For these reasons, the Township Administration recommends that this ordinance be repealed.

Marihuana Dispensary and Growing Facilities Ordinance No. 2011-04.

<u>Ordinance No. 2011-04</u> was adopted more than five years before the adoption of current state laws that established state and local licensing requirements for various medical and adult-use (recreational) marihuana provisioning centers, growing operations, and related marihuana establishments. Because this ordinance is not consistent with current state laws, it is unenforceable and cannot be used to authorize a local license for any marihuana establishment. It is also in conflict with more recent actions by the Board of Trustees related to prohibition of such establishments in the Township.

For these reasons, the Township Administration recommends that this ordinance be repealed.

SCOPE OF SERVICES

Introduction and First Reading of the proposed Ordinance to repeal the outdated and unenforceable Junk Yard Ordinance of February 7, 1957, Ordinance No. 1983-1 Establishing Procedures and Standards re: License to Sell Beer and Wine or Spirits, the Adult Entertainment Businesses Ordinance No. 1989-9, and the Marihuana Dispensary and Growing Facilities Ordinance No. 2011-04.

JUSTIFICATIONS

Adoption of the proposed Ordinance is necessary to remove certain outdated and unenforceable ordinances from the Township's Code of Ordinances.

GOALS ADDRESSED

Board of Trustees goals addressed by this Ordinance (From Policy 1.0: Global End):

1. Community well-being and common good

Adoption of the proposed Ordinance would help facilitate the effective use of resources (1.0) and ensure fair and nondiscriminatory code enforcement (1.1.1.2).

Costs

NA

TIMETABLE

After a Second Reading and adoption by the Board of Trustees, the Ordinance would take effect on the day immediately following publication of the required notice of adoption.

RESOLUTION

To introduce and conduct a First Reading for a proposed ordinance to repeal outdated and unenforceable Township ordinances.

Resolved by

Seconded by

Yes: No: Absent:

CHARTER TOWNSHIP OF UNION ISABELLA COUNTY, MICHIGAN

ORDINANCE NO. _____

An ordinance adopted under the provisions of the Charter Township Act (Public Act 359 of 1947, as amended, being MCL 42.1 – MCL 42.34) and Public Act 246 of 1945, as amended (Township Ordinances, being MCL 41.181 – MCL41.187) to repeal the outdated and unenforceable Junk Yard Ordinance of February 7, 1957, Ordinance No. 1983-1 Establishing Procedures and Standards re: License to Sell Beer and Wine or Spirits, the Adult Entertainment Businesses Ordinance No. 1989-9, and the Marihuana Dispensary and Growing Facilities Ordinance No. 2011-04, all due to conflicts with state laws and other Township ordinances.

CHARTER TOWNSHIP OF UNION, ISABELLA COUNTY, MICHIGAN HEREBY ORDAINS:

Section 1.0 Repeal the Junk Yard Ordinance of February 7, 1957.

The Junk Yard Ordinance of February 7, 1957 is hereby repealed in its entirety.

Section 2.0 Repeal Ordinance No. 1983-1 Establishing Procedures and Standards re: License to Sell Beer and Wine or Spirits.

Ordinance No. 1983-1 Establishing Procedures and Standards re: License to Sell Beer and Wine or Spirits is hereby repealed in its entirety.

Section 3.0 Repeal the Adult Entertainment Businesses Ordinance No. 1989-9.

The Adult Entertainment Businesses Ordinance No. 1989-9 is hereby repealed in its entirety.

Section 4.0 Repeal the Marihuana Dispensary and Growing Facilities Ordinance No. 2011-04.

The Marihuana Dispensary and Growing Facilities Ordinance No. 2011-04 is hereby repealed in its entirety.

Section 5.0 Publication.

The Clerk for the Township shall cause this Ordinance to be published in the manner required by law.

Section 6.0 Effective Date.

This Ordinance was adopted by the Township Board on ______, 2024, after a first reading by the Township Board of Trustees on June 26, 2024, publication after such first reading as required by Public Act 359 of 1947, as amended, and a second reading held on ______, 2024. This Ordinance shall become effective immediately upon publication of a summary of the ordinance and notice of adoption in a newspaper of general circulation in the Township.

CERTIFICATION OF ADOPTION AND PUBLICATION OF TOWNSHIP ORDINANCE

I, Lisa Cody, the duly elected Clerk of The Charter Township of Union, Isabella County, Michigan, hereby certify that the foregoing Ordinance was adopted at a meeting of the Charter Township of Union Board of Trustees on the _____ day of _____, 2024, at which the following members of the Board of Trustees were present and voted in person as follows:

Board of Trustees	<u>Aye</u>	<u>Nay</u>	<u>Absent</u>	<u>Abstain</u>
Supervisor Bryan Mielke				
Clerk Lisa Cody				
Treasurer Kim Rice				
Trustee Connie Bills				
Trustee Jeff Brown				
Trustee Brian Smith				
Trustee James Thering				

I further certify that a summary and notice of adoption of this Ordinance were published in The Morning

Sun, a newspaper of general circulation in The Charter Township of Union on ______, 2024.

Certification Date: _____, 2024

Lisa Cody, Clerk

I, Bryan Mielke, the duly elected Supervisor of The Charter Township of Union, Isabella County, Michigan, hereby confirm the authenticity of this record and Ordinance.

Bryan Mielke, Supervisor

Date: _____, 2024

Charter Township	REQUEST FOR TOWNSHIP BOARD ACTION
To: Township Board of Trustees	DATE: August 7, 2024
FROM: Kim Smith – Public Service Directo	DATE FOR BOARD CONSIDERATION: August 14, 2024
	val to prepare preliminary project cost estimates and develop the a Paving Special Assessment District for Stone Ridge and
Current Acti	ion <u>X</u> Emergency
Funds Budgeted: If Yes	Account # No N/A X

Finance Approval _____

BACKGROUND INFORMATION

Michigan state statute authorizes townships to make public improvements and provide services to their residents and taxpayers. The special assessment process is one way a township can expend public money for improvements. Act 188 of 1954, as amended, establishes and authorizes townships to utilize special assessment procedures to fund the costs of certain types of improvements. One of the improvements authorized by the act is the construction, improvement, and maintenance of public roads. While the statue allows for townships to initiate a special assessment district, it is typically done by petition of the property owners in a designated area who wish to make an authorized improvement. The township acts in an administrative capacity to establish the district, gather cost estimates, plan the improvement, provide financing, levy and collect special assessment funds to pay off the debt.

The residents of Stone Ridge and Meadowbrook Subdivisions have met the first requirement of this process by submitting an informal petition containing signatures of seventy-four percent (74%) of property owners in favor of pursuing the establishment of a paving special assessment district for their subdivisions. The special assessment district would include all of Stone Ridge Drive and Meadowbrook Drive.

The next step is to conduct a feasibility review in which the informal petition is reviewed by relevant township departments. Projects deemed feasible are brought to the Township Board of Trustees for consideration and approval to move forward with the development of preliminary project cost estimates. The petition before you has been reviewed by the Public Service Department, Assessing Department, and the Township Clerk. The Assessing Department has confirmed that over 74% of the property owners receiving benefit from the improvements have signed the informal petition in favor of the establishment of a paving special assessment district. For citizen initiated public improvement paving projects using PA 188 of 1954 as the underlying statue and when the Township is acting in the role of lender; total project cost

shall include all costs from the time of initial application through the life of the special assessment district except township administrative staff time associated with the project.

If authorized by the Township Board of Trustees, notices will be sent to all affected property owners that an informal petition for improvement was received and reviewed, and a formal petition has been created for circulation. The formal petition will be created by Township personnel and delivered to the original applicant for circulation. If the circulation of the formal petition is successful, an additional (15) steps are required to formally create the Special Assessment District. A copy of the Citizens Guide to Special Assessments (SAD) is included for your review.

SCOPE OF SERVICES

Establishment of a Paving Special Assessment District for Stone Ridge and Meadowbrook Subdivisions to complete a cold milling and a one and a half- inch $(1 \ 1/2'')$ overlay.

JUSTIFICATION

It is recommended the Township Board of Trustees authorize Township staff to move forward with the preparation of preliminary project cost estimates and develop the formal petition for the establishment of a Paving Special Assessment District for Stone Ridge and Meadowbrook Subdivisions.

Preliminary recommendation for the terms of the special assessment district are as follows:

- Cost not to exceed actual cost of project cost
- Interest 3% over the local bank prime or 8% whichever is lower
- Term Length 10 years

Final terms and cost will be established and approved as part of step (9) of the special assessment process.

PROJECT IMPROVEMENTS

Board of Trustees goals addressed by this agreement (From Policy 1.0: Global End).

- 1. Community well-being and common good
- 2. Safety

Costs

TBD

PROJECT TIME TABLE

2025 Construction Season

RESOLUTION

Approval to move forward with the preparation of preliminary project cost estimates and develop the formal petition for the establishment of a Paving Special Assessment District for Stone Ridge and Meadowbrook Subdivisions.

Resolved by ______ Seconded by _____

Yes: No: Absent:

CHARTER TOWNSHIP OF UNION - ISABELLA COUNTY, MICHIGAN

Via Email

JUN 20

INFORMAL PETITION FOR PUBLIC IMPROVEMENT BY SPECIAL ASSESSMENT In accordance with Public Act 188 of 1954, as amended

Richard L. McGuirk		
		989-621-5000
770 StoneRidge DR.		Email
Mt.Pleasant Mt	Zip Code 48858	Property Identification Number 14-019-40-003-09
PUBLIC IMPROVEMENT INFORMATION		
Type of Improvement:		
Public/Private Road	Lighting Syster	n
Water System		
Sanitary Sewer	Other	
Location of Improvement: (please give a detailed description of affected subdivi	sions, streets, and/or	properties to be included in the district)
Street Mill & Aspl	nalt (Overlay
APPLICANT SIGNATURE		
APPLICANT SIGNATURE Richard J. Mc Llurk Name		6/19/2024
Richard J. Mc Luik	INITIAL/DAT	b/19/2024
Ruchand J. Mc Luik Name	INITIAL/DAT	6/19/2024 E AND RETURN TO TOWNSHIP CLERK Approved as submitted
Richard J. Mc Luik		
Ruchand J. Mc Luik Name		Approved as submitted
Ruchand J. Mc Luik Name		Approved as submitted Changes required (seecomments)
Ruchand J. M. Sluck Name TOWNSHIP DEPARTMENT REVIEW Department of Public Service Comments:		Approved as submitted Changes required (seecomments) Not feasible project at this time
Ruchand J. M. Sluck Name TOWNSHIP DEPARTMENT REVIEW Department of Public Service Comments:		Approved as submitted Changes required (seecomments) Not feasible project at this time Approved as submitted
Ruchand J. Mc Sluck Name TOWNSHIP DEPARTMENT REVIEW Department of Public Service Comments: Township r Comments:		Approved as submitted Changes required (seecomments) Not feasible project at this time Approved as submitted Changes required (seecomments)
Ruchand J. Mc Sluck Name TOWNSHIP DEPARTMENT REVIEW Department of Public Service Comments: Township r Comments:		Approved as submitted Changes required (seecomments) Not feasible project at this time Approved as submitted Changes required (seecomments) Approved as submitted



INFORMAL PETITION FOR IMPROVEMENT AND SPECIAL ASSESSMENT DISTRICT

WE, THE UNDERSIGNED, record owners of the respective properties identified below, petition the Township Board of the Charter Township of Union, Isabella County, Michigan to cause an improvement to be made to the:

DUBLIC/PRIVATE ROAD WATER SYSTEMS DISANITARY SEWERS DIGHTING SYSTEMS OF OTHER STREET Mill & Asphalt OVERLY

PRice/Quote to mill and Repare (to be determined by Isabella County Road Commission) Meadowbrook and Stoneridge Drives

And to defray the cost of such improvement, in whole or any part, by special assessment against the property especially benefitted by the improvement, in accordance with

Public Act 188 of 1954, as amended.

				FOR OFFICE USE ONLY	
PRINTED NAME	SIGNATURE	ADDRESS	DATE	PARCEL NUMBER	X
Richard L. McGuirk	Ruhard J. M. Huisb	770 Stoweridge DR.	4/29/2023		
Ryan D. Schlicht	R-Q. Schaht	776 Store ridg Dr	4/29/2023		
Richard L. MGUIRK	Richard S. MESun	850 Meadowbrock DR.	7/11/2023	_	
Lorol m Charl	211Gh	255 minder ladiok	10/11/2020		
Foncy Floorer	ashuy Floorer	290 Meadowbrock	10/28/2023		
HE RECISCIPER	Mate & Reasoner	-795-Meadowbrook	10138/2023		
Julie LaBella	1 Joselle	955 Herdublook	1428 2023		
Apoil Varier from	and for	655 Mahlowbuch	10/28/2023		
John Huster	J.K.	995 Mexdoulond	11/11/2023		
Joe Van Buskirk	(Durge	895 Meadaubrook	11/11/2023		
Gobriel Purrenhage	But Kol	855 Meadow brook	11/11/2023		
Dustin Burch	Dott B.C	-370 Meadousbrasic	11/11/23		
Roy Burtings	than Buyling	825 MEADOWDVOOK	1/11/27		
Ready Dbermesk	Reggy Oronnesk	- 815 Meadowbrook	11/11/23		
EDER LATTREEN KO	The	800 Madebook 12	11/11/23		
Jeff Zarr	Q112	709 Meudowsink a	11.11.23		
Mynn Mc Carloy	Symm Micand >	525 Meudowbrook Dr.	11-11-23		
	Set and the second of the	121.			



CHARTER TOWNSHIP OF UNION, COUNTY OF Isabella INFORMAL PETITION FOR IMPROVEMENT AND

SPECIAL ASSESSMENT DISTRICT

				FOR OFFICE USE ONLY	
PRINTED NAME	SIGNATURE	ADDRESS	DATE	PARCEL NUMBER	x
Kin Gotten	Kan	777 stoneridge	11/11/23		
ENM GUIK	gin	755 Mearbubook	6/19/24		
Ben Humphrey	Billiphing	950 Mensould	ear 4/101/24		
Er c Loore	G Tool	975 Meadowl was		1	
William Brink	N.S.R	250 Mudanbrack			
Martin Stommes	nos	735 Merdoutas			
Grig Schnidt	My hima	775 Magdan	2x001 6/17/20	/	
Krith Anderson	your and				
					-

Preliminary Cost Estimate

Meadowbrook & Stone Ridge Subdivisions

August 7, 2024

TYPE OF WORK:	Cold Milling, 1 -1/2 Inch overlay
---------------	-----------------------------------

STREETS IMPROVED: TOTAL LENGTH: Meadowbrook D Stoneridge Dr 3590 ft 1161 Ft

NUMBER OF LOTS:	
-----------------	--

SUBDIVISION NAME	NO. LOTS
Meadowbrook Drive	33
Stoneridge Drive	6
	39

PROJECT COST*:	ITEM		AMOUNT	
	Engineering			\$0
	Construction	Cold Milling, 1 - 1/2 Inch overlay		\$222,926
				φΖΖΖ,9ΖΟ
	20% Inflation estimate for 2025 Construction			\$44,580
	Legal and Allowable Adminstrative Expenses TOTAL ESTIMATED PROJECT COST			\$13,375
				<mark>\$280,881</mark>
	Less Road Comm Share			\$0
	Less Union Twp Share			\$0
	TOTAL ASSESSMENT*			\$280,881

	Front Lot
Full assessment to front lots	LOT TYPE
COST PER LOT:	

LOT TYPE	LUMP SUM
Front Lot	\$7,202.08

*Notes:

Costs are approximate, actual costs may be more or less based upon 2025 bid unit price. Twenty percent inflation estimate for 2025 construction cost included preliminary cost estimate. Publishing and Legal cost - estimated five percent (5%) of construction cost estimate.

Charter Township Manager DATE: August 6, 2024 To: Mark Stuhldreher - Township Manager DATE: August 6, 2024 FROM: Kim Smith – Public Services Director DATE FOR BOARD CONSIDERATION: August 14, 2024 Action Requested: Approval of the bid from Peerless Midwest for the EGLE Drinking Water State Revolving Fund (DWSRF) ARPA Grant Division A Water Supply Well Development Capital Improvement Project in the amount of \$126,982.00 and authorize the Township Manager to sign the contract. Current Action X Emergency_______ Funds Budgeted: If Yes _____ Account #_____ No ______ N/A _______

Finance Approval _____

Background Information

The Application for the State of Michigan Drinking Water State Revolving Fund (DWSRF) was initiated in November of 2022, with the submittal of an Intent to Apply for the program by Union Township. The DWSRF is a competitive loan / grant program that received Project Plans from over 200 communities for the FY2024 funding cycle.

In February of 2023 Union Township approved a contract with Gourdie Frasier to complete a Preliminary Engineering Project Plan Report. The Township submitted the Project Plan to the Department of Great Lakes and Energy (EGLE) Drinking Water Revolving Fund (DWRF) Loan / Grant program in June 2023. EGLE formally notified the Charter Township of Union in October of 2023 that we were awarded \$10,985,000 in grant funding for the entire scope of projects requested in the Project Plan. A power point presentation to the Township Board providing a high-level overview was completed at the Board of Trustees Meeting on October 25, 2023, which highlighted the following projects.

Treatment Facility Expansion (700 GPM)

- New Well / Transmission Line
- High Service Pump Room Expansion
- Iron Removal Filter Expansion

Watermain Extensions

Pickard / Summerton Road to Broadway Road

Lead Service Line Inventory

- Final Inspection / Verification Inventory due October 16, 2024.
- 466 leads identified as unknown or lead origin.

Due to the complexity and unique scope of each major capital improvement the projects have been separated into Divisions. Utilizing separate Divisions will allow the Township the ability to bid and construct the projects in stages and obtain competitive bids for each separate Division.

The Project Divisions are broken down based on the type of task being completed. These are as follows:

- Division A: Water Supply Well Development
- Division B: Water Main Transmission and Extension
- Division C: Water Treatment Plant Expansion
- Division D: Lead Service Line Inventory

The Township's deadline for bidding of all of the projects is October of 2024. The deadline for completing the full scope of the projects and closeout is September 15, 2026.

Division A Water Supply – Well Development was bid, and sealed bids were received on Friday July 19, 2024, until 4:00 P.M. Two bids were received for this project. The bids are as follows:

Bidder	Amount
Peerless Midwest	\$126,982.00
Northern Pump and Well	\$177,920.00

Scope of Services

The scope of services are as follows:

- Installation of one (1) two-inch monitoring well
- Installation of one (1) twelve-inch test well to be converted to a production well
- Aquifer Analysis
- Water Quality Analysis
- Site Cleanup and Restoration

Justification

Peerless Midwest has completed several projects for Union Township and their bid met the specifications in the bid documents. Approving the bid from Peerless Midwest will allow us to meet the construction schedule for the Division A Well Development Project as well as the final ARPA Grant Project Completion and Closeout date of September 15, 2026.

Project Improvements

Board of Trustees goals addressed by this agreement (From Policy 1.0: Global End).

1. Community well-being and common good

<u>Costs</u>

\$126, 982.00 – Account Number 591-536-972.000 Capital Projects – Water System

Project Time Table

• Division A: Water Supply – Well Development – Substantial Completion October 1, 2024

Resolution

Approval of the bid from Peerless Midwest for the EGLE Drinking Water State Revolving Fund (DWSRF) ARPA Grant Division A Water Supply Well Development Capital Improvement Project in the amount of \$126,982.00 and authorize the Township Manager to sign the contract.

Resolved by _____

Seconded by

Yes: No: Absent:



123 West Front Street Traverse City, Michigan 49684 231.946.5874 10 231.946.3703 10

August 6, 2024

Union Township Board of Trustees Charter Township of Union 2010 South Lincoln Road Mt. Pleasant, MI 48858

Re: Charter Township of Union – Drinking Water State Revolving Fund (DWSRF # 7705A) Letter of Recommendation for Division A: Type I Water Well GFA #23499

Dear Township Board:

We have reviewed the bids received on Friday July 19, 2024 for the above referenced project. The Two (2) responsive bidders to the project and their base bid price are summarized below. The complete bid tabulations for both bidders is attached to this letter for your reference.

Bid

1.	Peerless Midwest, Inc.	\$126,982.00
2.	Northern Well and Pump	\$177,920.00

Peerless Midwest has completed a significant number of well projects for Union Township over the years and therefore has extensive knowledge of your system and a good working relationship with both staff and GFA. Peerless Midwest was also involved in the test well construction, evaluation and EGLE coordination that was originally done on this site in 2023.

Accounting for the information noted above including experience and previous involvement with this project, it is our recommendation to the board that you approve Peerless Midwest Inc. as the low bidder for the bid price amount of \$126,982.00. GFA will be providing all construction oversight, contract and construction management and closeout for this project.

Please contact me if you have any questions.

Very truly yours, Gourdie-Fraser, Inc.

Jennifer Graham, PE Project Manager

enclosures



Charter Township of Union DWSRF Project DW-7705A 2024 Water System Upgrades Division A: Type I Water Well BID RESULTS SUMMARY

				Peerless Midwest, Inc.			Northern Pump & Well				
Item No.	Description	Unit	Estimated Quantity	Bi	d Unit Price		Bid Amount	Bi	d Unit Price	E	Bid Amount
1	Mobilization, Max 5%	1	LS	\$	6,000.00	\$	6,000.00	\$	8,640.00	\$	8,640.00
2	Monitoring Well, 2-inch	200	LF	\$	42.50	\$	8,500.00	\$	60.00	\$	12,000.00
3	Test Well, 12-inch	200	LF	\$	448.00	\$	89,600.00	\$	622.20	\$	124,440.00
4	Aquifer Analysis	1	LS	\$	14,800.00	\$	14,800.00	\$	17,740.00	\$	17,740.00
5	Water Quantity Analysis	1	EA	\$	2,582.00	\$	2,582.00	\$	5,100.00	\$	5,100.00
6	Site Cleanup and Restoration	1	LS	\$	5,500.00	\$	5,500.00	\$	10,000.00	\$	10,000.00
	Total of All Unit Price Bid	Items				\$	126,982.00			\$	177,920.00

REQUEST FOR PROPOSALS EGLE DRINKING WATER STATE REVOLVING FUND (DWSRF): DW-7705A 2024 WATER SYSTEM UPGRADES DIVISION A: TYPE I WATER WELL Union Township, Isabella County

Proposals Due:

4:00 P.M., Friday July 19, 2024

Address Proposals to (mail and/or email):

Attention:

Engineer :

Jennifer Graham, P.E. Gourdie-Fraser, Inc. 123 West Front Street Traverse City, MI 49684 231-946-5874 jennifer@gfa.tc

Scope of Services:

We have been asked by our client, Union Township to solicit proposals from qualified Type 1 well drillers to investigate and evaluate a new groundwater source to meet the growing demands of the community. The Township recently completed initial aquifer investigation at the proposed well site by constructing a 6-inch test well that demonstrated potential to produce 300-600 gpm. The intent of this project is to proceed with next steps of constructing a 12-inch test well including aquifer and water quality analysis capable of producing up to 800 GPM including the installation of one (1) monitoring well. The information contained below are the specific qualifications each well driller must meet in order to provide an accurate proposal.

A preliminary site layout is attached for reference illustrating the approximate proposed well location, access drive and existing monitoring well. In addition, the 6-inch test well investigation report is also attached for reference.

Background Information:

The existing East Side Iron Removal Facility (Isabella Facility) is owned and operated by Union Township and provides municipal water service to the customers within the Township. The facility operates on two (2) 400 gpm and one (1) 700 gpm production wells (Wells #7, #10 and #11) all located at the facility, which provides iron removal treatment utilizing two (2) 750 gpm pressure filters and then distributes water out to system. Well #7, #10 and #11 are all located within the same aquifer.

With limited aquifer capacity at the Isabella Facility, the Township has investigated locations for a new well site to supplement future demand needs of the East Side Pressure District. The proposed well site is a 14-acre township owned parcel located at 5076 South Mission Road, approximately 1.7 miles west of the existing Isabella WTP. It is the intent of this work to demonstrate that a proposed well can be developed at the proposed well site in an aquifer that will be capable of meeting the proposed capacity requirements described previously. The well driller will be responsible to determine the best location and depth of the proposed well that will be able to provide the most flow capacity without impeding any surrounding wells in the area or regional water levels.



Requirements - General:

- This project is funded through the Michigan Clean Water State Revolving Fund Grant (DW-7705A), all state and/or federal funding requirements shall apply.
 - The following waivers apply to this Contract:
 - Certification Regarding Debarment, Suspension & Other Responsibility Matters
 - Davis-Bacon Act Compliance Certification
 - Davis–Bacon Act, as amended (40 U.S.C. 3141–3148) and Contract Work Hours and Safety Standards Act (40 U.S.C. 3701–3708) will be required. In accordance with the statute, contractors must be required to pay wages to laborers and mechanics at a rate not less than the prevailing wages specified in a wage determination made by the U.S. Secretary of Labor.
- All labor and materials shall be installed compliant with Township, DPW, EGLE, EPA and manufacturer's recommendations.
- Contractor shall be responsible for obtaining all local regulatory permits, completing inspections and payment of all associated fees which include but are not limited to plumbing, mechanical, electrical.
- The site can be accessed by an existing temporary access drive, entrance off of E Deerfield Rd. Contractor shall be responsible to perform any additional clearing / drive improvements to accommodate equipment access as needed. Provide a one (1) year full labor and material warranty on all workmanship, material and equipment furnished for this project.
- It is strongly recommended that you make a site visit and perform an evaluation of the existing conditions and proposed scope of work. Coordinate with the DPW for site access:
 - Kim Smith, Public Services Director (989) 772-4600, Ext 224
 - Shawn McBride, Water Operator (989) 621-1361

Terms of Agreement:

General:

- To hold bid open for 90 consecutive calendar days from the bid due date
- To enter into and execute a contract with the Charter Township of Union Insurance:
- Contractor will have Worker's Compensation Insurance in limits required by state law and Comprehensive General Liability Insurance coverage in force for all of its operations under this contract.
 - Insurance shall list Charter Township of Union and Gourdie Fraser as additional insureds.

Bonds:

- The Contractor shall include in the proposal price the cost to provide the following:
 - Maintenance and Guarantee Bond in the amount of 50% of the proposal amount, guarantying for a period of one (1) year from final acceptance of the project work
 - Letter of Surety, licensed to business in the State of Michigan, stating ability to obtain a Performance Bond, and Labor and Material Bond for 100% of the proposal amount.

Shop Drawings/O&M Submittals:

- Provide four (4) copies of material specification sheets and warranty information to Engineer. Do not proceed until written approval is received.
- Coordinate all work with Engineer

Schedule:

• To be completed by October 1, 2024



• All work must be completed within thirty (30) calendar days from the beginning of removal to final clean up. Delays by inclement weather shall be approved by the Engineer.

Drilling and Aquifer Testing

Test Well Construction

Installation of one (1) test well capable of producing up to 800 GPM and installation of one (1) monitoring well. The contractor shall be responsible for coordinating final location with engineer and DPW. The test well shall be used to verify water quality and aquifer capacity to meet proposed operation conditions for facility. This well shall be converted to a production well upon demonstrating satisfactory aquifer results as coordinated with the Township, Engineer and approved by EGLE.

The well shall be constructed in accordance with the State of Michigan Well Construction Code (Rules to Part 127 of Act 368 of the Public Acts of 1978, as amended). All materials in contact with drinking water shall meet ANSI/NSF approval and shall include the following:

Monitoring Well

- 2-inch Schedule 80 Steel casing and be installed in the following manner:
 - Total depth of the well is to be approximately 100 to 200 feet
 - Total length of casing not to exceed 190 feet +/-
 - The annulus is grouted with neat cement grout from the top of the gravel pack to the surface.
 - The static water level in the well is expected to be roughly 3 feet.
- Stainless steel screen
 - Length to be 10 feet +/-
 - Driller shall be responsible for determining sizing and submit to owner for review prior to installation
- Well seal, cap and vent

Test Well

- 12-inch Schedule 80 Steel casing and be installed in the following manner:
 - Total depth of the well is to be approximately 100 to 200 feet
 - Total length of casing not to exceed 180 feet +/-
 - The annulus is grouted with neat cement grout from the top of the gravel pack to the surface.
 - The static water level in the well is expected to be roughly 3 feet.
- Stainless steel screen
 - Length to be 20 feet +/-.
 - Driller shall be responsible for determining sizing and submit to owner for review prior to installation.
- Well shall be equipped with a means to measure the water level.
- Well seal, cap and vent.

Duties

Well Driller shall be responsible for performing the following, in addition to the work outlined above in the Well Construction section. Testing shall be completed compliant with High-capacity wells are subject to DWEHD policy and procedure ODWMA-399-003, *"Aquifer Test Requirements for Public Water Supply Wells,"* under Act 399:

Mobilization



- Performance of well construction log and static water including documentation provided to owner in accordance with the state EGLE Well Code.
- Development of well including conducting a well capacity test at various discharge rates to determine available aquifer capacity for a future production and determine potential influence on adjacent and regional water levels (Mount Pleasant City Wells and Wells #8 / #9 are approximately a quarter mile north of the intersection of Mission / Deerfield Road) as required by EGLE.
 - Driller shall be responsible for monitoring static water levels in proposed well and surrounding existing wells with respect to capacity test.
 - DPW and Engineer will assist driller with communication and coordination with existing well owners.
 - Documentation of all testing and water level observations shall be provided to owner
 - Driller shall be responsible for discharging water to acceptable location that will not cause any soil erosion or sedimentation
- Chemical and radiological water quality sampling shall be performed for proposed well in accordance the state EGLE Well Code including documentation of results to owner including a full Unit 36 Scan, Radiological and PFAS samples, and all sampling required by EGLE for new Type I Water Supply Well.
 - All costs incurred with the sampling and testing shall be the drillers' responsibility
- Well driller shall provide site clean-up upon completion of duties including restoration and/or repair.
- Complete Aquifer Test Analysis and report by a professional Geologist per EGLE Aquifer Testing requirements.

<u>Equipment</u>

Driller shall provide all equipment and materials necessary to complete the work outlined above in the Well Construction and Duties to provide for the well installation, development, yield and drawdown testing, disinfection, water quality sampling, mobilization, and clean-up. They shall include, but are not limited to, the following not stated previously:

- Site access including tree clearing and temporary access drive.
- Temporary Pumping and means of operation.
- Temporary Water and Power Supply
- Flow monitoring and water level measuring devices (pressure transducers accurate to 1/100th) with data logging capabilities.
- Piping, valving and appurtenances
- Discharge hose

Services / Materials Not To Be Included:

The proposal shall not include providing and/or installation of the following items:

- Permanent Pumps / Motors
- Site Electrical
- Distribution Piping
- Drop Pipe

Contractors Proposal Form

Bidders are instructed to submit bids for this project on a unit cost basis as stated in the Proposal. All labor, materials and equipment are considered incidental and to be included in total bid price. All work shall be in compliance with specifications and terms identified in the RFP and applicable laws.



No.	ltem	Unit	Est. Qty.	Unit Price	ltem Cost
1	Mobilization, Max 5%	LS	1	LS	\$6,000.00
2	Monitoring Well, 2-inch	LF	200	\$42.50	\$8,500.00
3	Test Well, 12-inch	LF	200	\$448.00	\$89,600.00
4	Aquifer Analysis	LS	1	LS	\$14,800.00
5	Water Quality Analytics	EA	1	LS	\$2,582.00
6	Site Cleanup and Restoration	LS	1	LS	\$5,500.00
				TOTAL BID	\$126,982.00

Bidders Signature 3 Wasters

Printed Name: Bob Masters

Business Name: Peerless-Midwest, Inc.

Address: 505 Apple Tree Drive, Ionia, MI 48846

Contractor / Well Driller License No.:

Telephone: 616-690-8139

Email: bob.masters@peerlessmidwest.com

The Owner may make such investigations as deemed necessary to determine the ability of the Bidder to perform the Work and the Bidder shall furnish to the Owner all such information and data for this purpose as the Owner may request. The Owner reserves the right to reject any / all bids if the evidence submitted by, or investigation of, such Bidder fails to satisfy the Owner that such Bidder is properly qualified to carry out the work as requested.

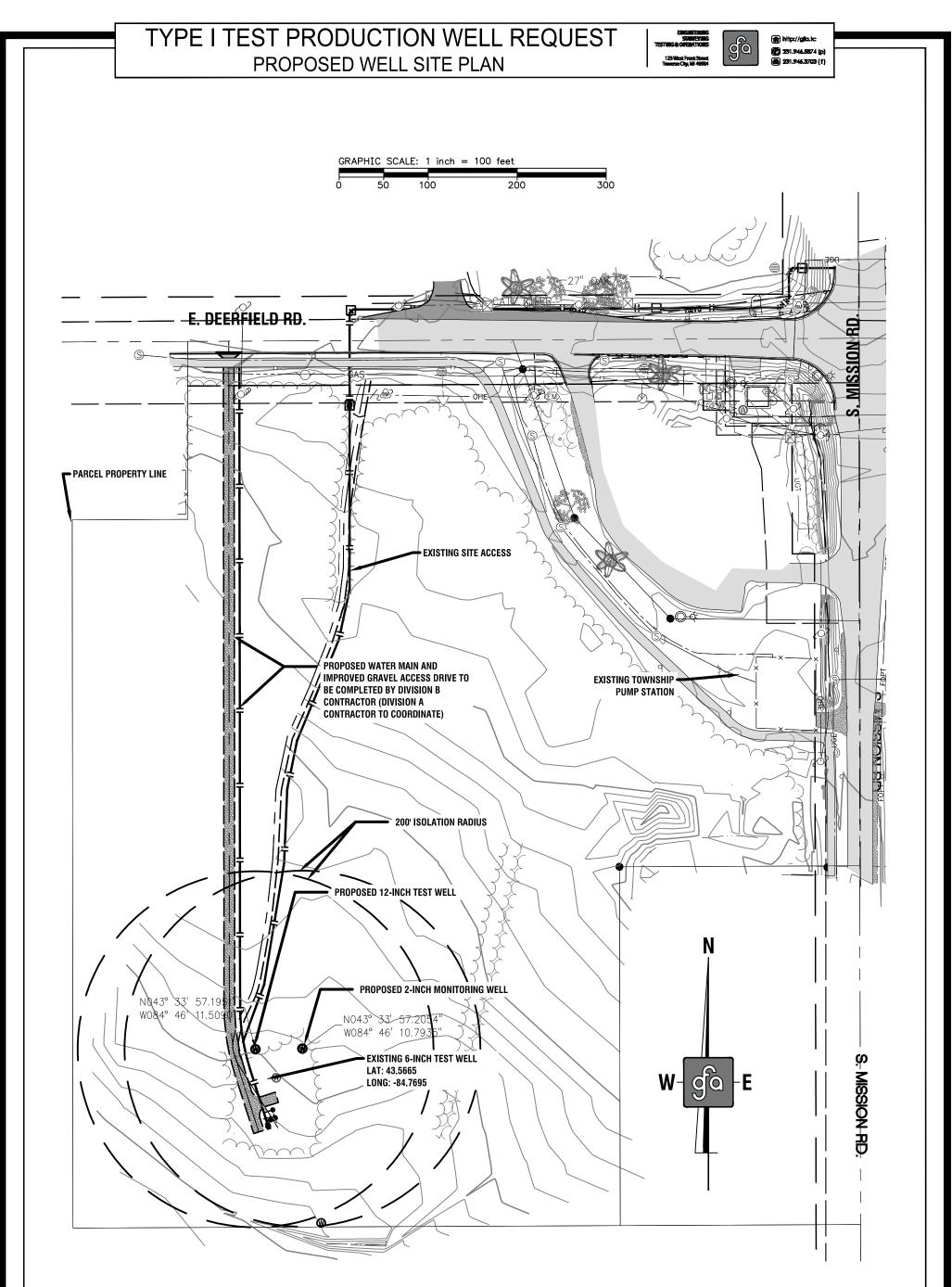
Charter Township of Union reserves the right to accept or reject any or all proposals.





Proposed Site Plan





LEGEND

- PROPOSED TEST WELL
- WATER WELL- RESIDENTIAL, TYPE I AND TYPE II

- 200 FT ISOLATION ZONE

- — — WELL SITE ACCESS ROAD



Technical Specifications



SECTION 02520 - WATER WELLS AND TESTING

PART 1 - GENERAL

1.01 SECTION INCLUDES:

- A. This section encompasses all the work required for water wells including well performance testing. The general scope of the drilling and testing will be as follows;
 - 1. Construction of one (1) 2-inch diameter observation wells at an assumed depth of up to 200 feet. The construction will consist of approximately 2-inch steel casing with up to 10 feet of 2-inch PVC filter packed well screen.
 - 2. Construction of one (1) 12-inch diameter production well at an assumed depth of of up to 200 feet. The construction will consist of approximately of steel casing with up to 20 feet of SSWW filter packed well screen.
 - 3. **Performance testing** consisting of a constant rate well performance test of 24-hours in duration.
 - 4. Plumbness and Alignment Testing.

1.02 REFERENCES:

- A. Groundwater Quality Control Act 368 of the Public Acts of 1978, Part 127. Water Supply and Sewer Systems
- B. American Water Works Association (AWWA) Section A100 Deep Wells.
- C. AWS D1.1 Structural Welding Code
- D. ASTM specification A589-89a, Standard Specification for Seamless and Welded Carbon Steel water well pipe
- E. ASTM F480 14 Standard Specification for Thermoplastic Well Casing Pipe and Couplings Made in Standard Dimension Ratios (SDR), SCH 40 and SCH 80
- F. American Petroleum Institute (API) Specification 5L
- G. Part 127 of the Public Health Code Act 368 of 1978, Water Supply and Sewer Systems, and Administrative Rules, which are collectively known as the "Michigan Water Well Construction and Pump Installation Code."
- H. Grouting of Community Water Supply Wells, ODWMA- Public Water Supply Program, ODWMA-399-016

1.03 QUALITY ASSURANCE

- A. Contractor shall provide at least 3 different references of successful well drilling projects of similar nature/size in the State of Michigan for Municipal Type I Systems.
- B. Contractor must have been in the pump and well business for a minimum of ten (10) years and must be a licensed well driller in good standing and current certification with the state of Michigan.
- C. Safety is of the highest importance, therefore all crew members working on site must be OSHA 40 hour trained and current on certification. Documentation must be provided prior to starting any work.

- D. All well construction shall conform to the Michigan Water Well Construction and Pump Installation Code (Part 127, Act 368, PA 1978 and Administrative Rules).
- E. Materials:
 - 1. Shall bear label, stamp, or other markings of specified testing agency.
 - 2. Comply with NSF 14 for plastic potable-water-service piping. Include marking "NSF-pw" on piping.
 - 3. Comply with NSF 61 for materials for water-service piping and specialties for domestic water.
- F. Well Testing shall conform to EGLE Policy and Procedure WD-03-003: AQUIFER TEST REQUIREMENTS FOR PUBLIC WATER SUPPLY WELLS

1.04 SUBMITTALS:

- A. Well Casing: Mill certificates required, or mill markings shall be clearly visible on all casing sections.
- B. Well screen: provide sieve analysis and screen selection basis.
- C. Drilling Logs: 1 set to ENGINEER.
- D. Well Performance Tests: Report raw data only.

1.05 JOB CONDITIONS:

- A. Contamination: Cap well using threaded, flanged or compression seal when unattended. Prevent contamination of existing water system.
- B. Cleanup: Promptly following well installation. Fill pits and return jobsite to original grade. Ground immediately surrounding casing shall be sloped away from well to prevent surface runoff from ponding around completed well.

1.06 SCHEDULES

- A. Details:
 - 1. Site Location Map/Site Map
 - 2. Existing 6-inch well analysis
 - 3. EGLE Test Well approval

1.07 GUARANTEE

A. The Contractor shall provide a guarantee for their work according to the specifications.

PART 2 - PRODUCTS

2.01 CASING (2-inch Observation Well):

A. Diameter-2-inches, AWWA A100, Section 4.3 Table 3, and ASTM Specification A-589 - heaviest new black steel pipe. Mill stencils shall be clearly visible on all pipe sections.

- B. Joints: Standard solvent weld couplings and fittings.
- C. The casing shall extend from two feet above finished grade to depth of up to 300 feet. Casing shall be placed to provide unobstructed, uniform placement of grout.

CASING (12-inch Test Well):

- A. Conform to AWWA A100, Section 4.3 Table 3, and ASTM Specification A-589 heaviest new black steel pipe. Mill stencils shall be clearly visible on all pipe sections.
- B. Joints: Standard threaded couplings or standard AWS butt welding. Conform to AWWA C206.
- C. The casing shall extend from two feet above finished grade to depth of up to 300 feet.

2.02 GROUT:

A. Neat Cement Grout for all wells. Proportioning: Conform to AWWA A100, Section 7, and Grouting of Community Water Supply Wells, ODWMA- Public Water Supply Program, ODWMA-399-016

2.03 CENTRALIZERS:

A. Material: PVC or stainless steel placed at the bottom and top of the screened section, and at every 40 feet of casing from the top of the screened section to the surface.

2.04 SCREEN:

- A. Continuous slot, wire wound design. Johnson Screen Company or equal.
- B. Material: AISI Type, 304 Stainless Steel with threaded, recessed couplings or welded connections.
- C. End fittings: Provided with screen, shall be type 304 stainless steel, threaded or welded.
- D. Screen Fittings: Same material as the screen. Shall be welded or threaded, watertight, and straight.
- E. Screen slot size: Screen shall be designed based upon the results of the grain size analyses.
- F. Length:
 - a. Monitoring Well: 10 feet
 - b. Test Well: 20 feet but may be field adjusted according to encountered conditions.
- G. Depth Interval: The approximate screen setting will be from 170 to 190 feet below existing grade for Test Well.
- H. Diameter: twelve (12)-inch diameter pipe size for test Well
- I. CONTRACTOR shall ensure that the screen has adequate collapse and tensile strengths.
- J. Centralizers shall be securely attached to the top and bottom of the screen section.
- K. Submit sieve analyses results to ENGINEER for final selection of slot opening.

2.05 GRAVEL PACK:

- A. Selection: In accordance with screen manufacturer's recommendations based on sieve analyses of the formation, and AWWA A100, Section 6.
- 2.06 CAP, VENT, & SEAL
 - A. Shall be watertight and tightly secured to casing. Vent shall be screened.

PART 3 - EXECUTION

3.01 INSTALLATION:

- A. Install permanent casing plumb enabling discharge column, bowl assembly, and fittings to hang free of contact with permanent casing. Seat and seal permanent casing to prevent infiltration of sand, silt and water.
- B. Pressure Grouting Method: Force grout using the tremie method from the bottom of the casing toward the surface continuously in one operation while keeping tremie pipe submerged in grout at all times during the operation.
- C. Well Development Method: Yield maximum water per foot of available draw down and extract maximum practical quantity of sand from water bearing formation such that water produced under normal operating conditions is free of sand.
- D. After completion, cap well with screwed, flanged, or compression seal cap.
- E. Plugging or abandonment requires review by the ENGINEER.

3.02 TESTING AND INSPECTION:

- A. General:
 - 1. Complete, develop, clean and arrange with ENGINEER for required inspections and tests.
 - 2. Provide all equipment, power, water supply and assistance necessary to conduct the performance tests, including suitable gate valve, orifice, pressure gauge, water sample tap, and at least 200 feet of discharge piping and splash pan.
- B. Drillers Log: Provide all information as applicable and in accordance with EGLE Wellogic Water Well and Pump Record Submittals
- C. Bore Hole Surveys:
 - 1. General: The completed well shall be constructed round, plumb, and true to line as defined in this section of the standard. Test for plumbness and alignment will be required by ENGINEER after completed construction of the well. The well must meet AWWA Standards for plumbness and alignment. Testing shall be performed in accordance with AWWA A100-Appendix D.
 - 2. Tolerances: The following tolerances shall be maintained by the CONTRACTOR:
 - a. Plumbness: The maximum allowable horizontal deviation (drift) of the well from the vertical shall not exceed two thirds of the smallest inside diameter of that part of the well being tested per 100 ft of depth.
 - b. Alignment: The alignment must be satisfactory for the successful installation and operation of the permanent pumping equipment such that pump and column hangs freely without contact with permanent casing.

- 3. Departures from the above tolerances shall be corrected by CONTRACTOR at CONTRACTOR'S expense.
- E. Aquifer Testing:
 - 1. Test Procedure:
 - a. Water levels readings will be measured by ENGINEER.
 - b. Pumping rate will be established by ENGINEER, however, the test pump shall be capable of producing up to 800 gpm.
 - c. The pumping duration will be 24 hours with a 24 hour recovery period. The pump shall remain in the production well throughout the recovery period.

3.03.1 ADJUST AND CLEAN:

- A. Chlorination:
 - 1. All well disinfection shall be in accordance with AWWA C654 latest edition.
 - 2. Chlorinate immediately following pumping testing work. Chlorine gas will not be permitted on job site.
 - 3. Procedure: prepare and apply chlorine solution to produce chlorine concentration of 100 ppm residual free chlorine in all parts of the well.
- B. Fill, stabilize and grade all pits and well spoils.
- C. The discharge from all test pumping shall not cause any soil erosion or sedimentation. Location to be coordinated with owner.
- D. Contractor shall be responsible for all site cleanup including restoration.

END OF SECTION 02520



DWSRF Certification Forms



Certification Regarding Debarment, Suspension, and Other Responsibility Matters

The prospective participant certifies, to the best of its knowledge and belief, that it and its principals:

- (1) Are not presently debarred, suspended, proposed for debarment, declared ineligible, or voluntarily excluded from participation in transactions under federal nonprocurement programs by any federal department or agency;
- (2) Have not, within the three year period preceding the proposal, had one or more public transactions (federal, state, or local) terminated for cause or default; and
- (3) Are not presently indicted or otherwise criminally or civilly charged by a government entity (federal, state, or local) and have not, within the three year period preceding the proposal, been convicted of or had a civil judgment rendered against it:
 - (a) For the commission of fraud or a criminal offense in connection with obtaining, attempting to obtain, or performing a public transaction (federal, state, or local) or a procurement contract under such a public transaction;
 - (b) For the violation of federal or state antitrust statutes, including those proscribing price fixing between competitors, the allocation of customers between competitors, or bid rigging; or
 - (c) For the commission of embezzlement, theft, forgery, bribery, falsification or destruction of records, making false statements, or receiving stolen property.

I understand that a false statement on this certification may be grounds for the rejection of this proposal or the termination of the award. In addition, under 18 U.S.C. §1001, a false statement may result in a fine of up to \$10,000 or imprisonment for up to five years, or both.

Name and Title of Authorized Representative

Name of Participant Agency or Firm

Signature of Authorized Representative

Date

□ I am unable to certify to the above statement. Attached is my explanation.



Project Number: _	
-------------------	--

Period From: ______To: _____

Davis-Bacon Act Compliance CERTIFICATION

I certify to the best of my knowledge and belief that the above referenced project:

Complies with Davis-Bacon and Related Acts and U.S. Environmental Protection Agency policy memo dated March 2, 2012, and the Fiscal Year 2012 Consolidated Appropriations Act (P.L.112-74) and that all laborers and mechanics employed by contractors and subcontractors during the above referenced period were paid wages at rates not less than those listed on the prevailing wage rate contained in the contract documents and that all applicable provisions of the Davis-Bacon and Related Acts have been met.

Name of Loan Recipient

Date

Signature of Authorized Representative

Print Name and Title of Authorized Representative

"General Decision Number: MI20240106 04/19/2024

Superseded General Decision Number: MI20230106

State: Michigan

Construction Type: Building

County: Antrim County in Michigan.

BUILDING CONSTRUCTION PROJECTS (does not include single family homes or apartments up to and including 4 stories).

Note: Contracts subject to the Davis-Bacon Act are generally required to pay at least the applicable minimum wage rate required under Executive Order 14026 or Executive Order 13658. Please note that these Executive Orders apply to covered contracts entered into by the federal government that are subject to the Davis-Bacon Act itself, but do not apply to contracts subject only to the Davis-Bacon Related Acts, including those set forth at 29 CFR 5.1(a)(1).

<pre>If the contract is entered into on or after January 30, 2022, or the contract is renewed or extended (e.g., an option is exercised) on or after January 30, 2022:</pre>	<pre> . Executive Order 14026 generally applies to the contract. . The contractor must pay all covered workers at least \$17.20 per hour (or the applicable wage rate listed on this wage determination, if it is higher) for all hours spent performing on the contract in 2024.</pre>
If the contract was awarded on or between January 1, 2015 and January 29, 2022, and the contract is not renewed or extended on or after January 30, 2022:	

The applicable Executive Order minimum wage rate will be

adjusted annually. If this contract is covered by one of the Executive Orders and a classification considered necessary for performance of work on the contract does not appear on this wage determination, the contractor must still submit a conformance request.

Additional information on contractor requirements and worker protections under the Executive Orders is available at http://www.dol.gov/whd/govcontracts.

Modification Number	Publication Date
0	01/05/2024
1	01/19/2024
2	03/08/2024
3	03/15/2024
4	04/05/2024
5	04/19/2024

ASBE0047-005 07/01/2023

	Rates	Fringes
ASBESTOS WORKER/HEAT & FROST INSULATOR		19.78
BOIL0169-002 01/01/2024		
	Rates	Fringes
BOILERMAKER	\$ 39.65	35.68
BRMI0009-024 08/01/2023		
	Rates	Fringes
BRICKLAYER	\$ 34.32	21.69 21.69
CARP0202-002 06/01/2023		
	Rates	Fringes
CARPENTER (Drywall Hanger and Form Work)	\$ 25.61	20.92
CARP1102-005 06/01/2023		
	D /	_ ·

Rates Fringes

MILLWRIGHT.....\$ 32.00

26.52 -----

ENGI0324-021 06/01/2023

	Patas	Eningos
	Rates	Fringes
POWER EQUIPMENT OPERATOR:		
GROUP 1		25.25
GROUP 2 GROUP 3	•	25.25 25.25
GROUP 4		25.25
GROUP 5		25.25
GROUP 6		25.25
Crane operator with main boo	-	' or longer: \$1.50
per hour above the group 1 r		1 1
Crane operator with main boo per hour above the group 1 r	-	or longer: \$3.00
PAID HOLIDAYS: New Year's Da Labor Day, Thanksgiving Day		
220' or longer.		
GROUP 2: Crane operator with longer; tower crane, gantry GROUP 3: Crane; Paver; and Scr GROUP 4: Fork Truck (over 20' GROUP 5: Fork Truck (20' lift GROUP 6: Oiler IRON0025-005 06/01/2022	crane and whi aper; Stiff L lift)	rley derrick eg Derrick
longer; tower crane, gantry GROUP 3: Crane; Paver; and Scr GROUP 4: Fork Truck (over 20' GROUP 5: Fork Truck (20' lift GROUP 6: Oiler	crane and whi aper; Stiff L lift)	rley derrick eg Derrick
longer; tower crane, gantry GROUP 3: Crane; Paver; and Scr GROUP 4: Fork Truck (over 20' GROUP 5: Fork Truck (20' lift GROUP 6: Oiler	crane and whi aper; Stiff L lift) and under for 	rley derrick eg Derrick masonry work)
longer; tower crane, gantry GROUP 3: Crane; Paver; and Scr GROUP 4: Fork Truck (over 20' GROUP 5: Fork Truck (20' lift GROUP 6: Oiler IRON0025-005 06/01/2022	crane and whi aper; Stiff L lift) and under for Rates \$ 31.43	rley derrick eg Derrick masonry work)
<pre>longer; tower crane, gantry GROUP 3: Crane; Paver; and Scr GROUP 4: Fork Truck (over 20' GROUP 5: Fork Truck (20' lift GROUP 6: Oiler IRON0025-005 06/01/2022 IRONWORKER (REINFORCING)</pre>	crane and whi aper; Stiff L lift) and under for Rates \$ 31.43	rley derrick eg Derrick masonry work) Fringes 34.77
<pre>longer; tower crane, gantry GROUP 3: Crane; Paver; and Scr GROUP 4: Fork Truck (over 20' GROUP 5: Fork Truck (20' lift GROUP 6: Oiler IRON0025-005 06/01/2022 IRONWORKER (REINFORCING) IRONWORKER (STRUCTURAL)</pre>	crane and whi aper; Stiff L lift) and under for Rates \$ 31.43	rley derrick eg Derrick masonry work) Fringes 34.77
<pre>longer; tower crane, gantry GROUP 3: Crane; Paver; and Scr GROUP 4: Fork Truck (over 20' GROUP 5: Fork Truck (20' lift GROUP 6: Oiler IRON0025-005 06/01/2022 IRONWORKER (REINFORCING) IRONWORKER (STRUCTURAL) LABO1098-026 07/01/2023</pre>	crane and whi aper; Stiff L lift) and under for Rates \$ 31.43 \$ 34.50	rley derrick eg Derrick masonry work) Fringes 34.77 38.44
<pre>longer; tower crane, gantry GROUP 3: Crane; Paver; and Scr GROUP 4: Fork Truck (over 20' GROUP 5: Fork Truck (20' lift GROUP 6: Oiler IRON0025-005 06/01/2022 IRONWORKER (REINFORCING) IRONWORKER (STRUCTURAL) LABO1098-026 07/01/2023 LABORER</pre>	crane and whi aper; Stiff L lift) and under for Rates \$ 31.43 \$ 34.50	rley derrick eg Derrick masonry work) Fringes 34.77 38.44
<pre>longer; tower crane, gantry GROUP 3: Crane; Paver; and Scr GROUP 4: Fork Truck (over 20' GROUP 5: Fork Truck (20' lift GROUP 6: Oiler IRON0025-005 06/01/2022 IRONWORKER (REINFORCING) IRONWORKER (STRUCTURAL) LABO1098-026 07/01/2023</pre>	crane and whi aper; Stiff L lift) and under for Rates \$ 31.43 \$ 34.50	rley derrick eg Derrick masonry work) Fringes 34.77 38.44
<pre>longer; tower crane, gantry GROUP 3: Crane; Paver; and Scr GROUP 4: Fork Truck (over 20' GROUP 5: Fork Truck (20' lift GROUP 6: Oiler IRON0025-005 06/01/2022 IRONWORKER (REINFORCING) IRONWORKER (STRUCTURAL) LABO1098-026 07/01/2023 LABORER Mason Tender - Brick;</pre>	crane and whi aper; Stiff L lift) and under for Rates \$ 31.43 \$ 34.50	rley derrick eg Derrick masonry work) Fringes 34.77 38.44
<pre>longer; tower crane, gantry GROUP 3: Crane; Paver; and Scr GROUP 4: Fork Truck (over 20' GROUP 5: Fork Truck (20' lift GROUP 6: Oiler IRONW025-005 06/01/2022 IRONWORKER (REINFORCING) IRONWORKER (STRUCTURAL) LABO1098-026 07/01/2023 LABORER Mason Tender - Brick; Mason Tender -</pre>	crane and whi aper; Stiff L lift) and under for Rates \$ 31.43 \$ 34.50 Rates	rley derrick eg Derrick masonry work) Fringes 34.77 38.44

PLUM0085-001 05/04/2023		
	Rates	Fringes
PIPEFITTER (Excluding HVAC Pipe & System Installation) PIPEFITTER (HVAC Pipe	.\$ 38.01	21.73
Installation Only) PLUMBER (Excluding HVAC Pipe	.\$ 38.01	21.73
& System Installation) PLUMBER (HVAC System	.\$ 38.01	21.73
Installation Only)		21.73
* SFMI0669-003 01/02/2024		
	Rates	Fringes
SPRINKLER FITTER (Fire Sprinklers)	.\$ 41.34	26.80
SHEE0007-003 05/01/2023		
	Rates	Fringes
SHEET METAL WORKER (Excluding HVAC Duct & System		
Installation) SHEET METAL WORKER (HVAC Duct Installation Only)		25.07 25.07
* SUMI2011-031 02/14/2011	·	
	Rates	Fringes
CARPENTER, Excludes Drywall Hanging, and Form Work	.\$ 18.58	2.06
CEMENT MASON/CONCRETE FINISHER	.\$ 20.75	5.82
ELECTRICIAN	.\$ 19.12	4.91
GLAZIER	.\$ 17.19 **	3.83
LABORER: Common or General	.\$ 13.55 **	3.55
LABORER: Landscape & Irrigation	.\$ 11.04 **	4.39
OPERATOR: Backhoe/Excavator	.\$ 24.04	6.03

lldozer\$	22.46	7.29
ader/Blade\$	24.04	6.03
ller\$	27.47	8.86
actor\$	19.60	7.31
der\$	24.04	6.03
sh Only\$	16.20 **	2.07
ler\$	16.61 **	2.09
ay\$	16.37 **	2.08
\$	13.64 **	4.58
•	16 56 **	3.50
лскр	10.00	3.30
Flatbed Truck\$	17.44	4.51
	ader/Blade\$ ller\$ actor\$ der\$ sh Only\$ ler\$ ay\$ includes Dump uck\$	<pre>11dozer\$ 22.46 ader/Blade\$ 24.04 11er\$ 27.47 actor\$ 19.60 der\$ 19.60 der\$ 16.20 ** 1er\$ 16.20 ** 1er\$ 16.61 ** ay\$ 16.61 ** ay\$ 16.61 ** Includes Dump uck\$ 16.56 ** Flatbed Truck\$ 17.44</pre>

WELDERS - Receive rate prescribed for craft performing operation to which welding is incidental.

** Workers in this classification may be entitled to a higher minimum wage under Executive Order 14026 (\$17.20) or 13658 (\$12.90). Please see the Note at the top of the wage determination for more information. Please also note that the minimum wage requirements of Executive Order 14026 are not currently being enforced as to any contract or subcontract to which the states of Texas, Louisiana, or Mississippi, including their agencies, are a party.

Note: Executive Order (EO) 13706, Establishing Paid Sick Leave for Federal Contractors applies to all contracts subject to the Davis-Bacon Act for which the contract is awarded (and any solicitation was issued) on or after January 1, 2017. If this contract is covered by the EO, the contractor must provide employees with 1 hour of paid sick leave for every 30 hours they work, up to 56 hours of paid sick leave each year. Employees must be permitted to use paid sick leave for their own illness, injury or other health-related needs, including preventive care; to assist a family member (or person who is like family to the employee) who is ill, injured, or has other health-related needs, including preventive care; or for reasons resulting from, or to assist a family member (or person who is like family to the employee) who is a victim of, domestic violence, sexual assault, or stalking. Additional information on contractor requirements and worker protections under the EO is available at

https://www.dol.gov/agencies/whd/government-contracts.

Unlisted classifications needed for work not included within the scope of the classifications listed may be added after award only as provided in the labor standards contract clauses (29CFR 5.5 (a) (1) (iii)).

The body of each wage determination lists the classification and wage rates that have been found to be prevailing for the cited type(s) of construction in the area covered by the wage determination. The classifications are listed in alphabetical order of ""identifiers"" that indicate whether the particular rate is a union rate (current union negotiated rate for local), a survey rate (weighted average rate) or a union average rate (weighted union average rate).

Union Rate Identifiers

A four letter classification abbreviation identifier enclosed in dotted lines beginning with characters other than ""SU"" or ""UAVG"" denotes that the union classification and rate were prevailing for that classification in the survey. Example: PLUM0198-005 07/01/2014. PLUM is an abbreviation identifier of the union which prevailed in the survey for this classification, which in this example would be Plumbers. 0198 indicates the local union number or district council number where applicable, i.e., Plumbers Local 0198. The next number, 005 in the example, is an internal number used in processing the wage determination. 07/01/2014 is the effective date of the most current negotiated rate, which in this example is July 1, 2014.

Union prevailing wage rates are updated to reflect all rate changes in the collective bargaining agreement (CBA) governing this classification and rate.

Survey Rate Identifiers

Classifications listed under the ""SU"" identifier indicate that no one rate prevailed for this classification in the survey and the published rate is derived by computing a weighted average rate based on all the rates reported in the survey for that classification. As this weighted average rate includes all rates reported in the survey, it may include both union and non-union rates. Example: SULA2012-007 5/13/2014. SU indicates the rates are survey rates based on a weighted average calculation of rates and are not majority rates. LA indicates the State of Louisiana. 2012 is the year of survey on which these classifications and rates are based. The next number, 007 in the example, is an internal number used in producing the wage determination. 5/13/2014 indicates the survey completion date for the classifications and rates under that identifier.

Survey wage rates are not updated and remain in effect until a new survey is conducted.

Union Average Rate Identifiers

Classification(s) listed under the UAVG identifier indicate that no single majority rate prevailed for those classifications; however, 100% of the data reported for the classifications was union data. EXAMPLE: UAVG-OH-0010 08/29/2014. UAVG indicates that the rate is a weighted union average rate. OH indicates the state. The next number, 0010 in the example, is an internal number used in producing the wage determination. 08/29/2014 indicates the survey completion date for the classifications and rates under that identifier.

A UAVG rate will be updated once a year, usually in January of each year, to reflect a weighted average of the current negotiated/CBA rate of the union locals from which the rate is based.

WAGE DETERMINATION APPEALS PROCESS

1.) Has there been an initial decision in the matter? This can be:

- * an existing published wage determination
- * a survey underlying a wage determination
- * a Wage and Hour Division letter setting forth a position on a wage determination matter
- * a conformance (additional classification and rate) ruling

On survey related matters, initial contact, including requests for summaries of surveys, should be with the Wage and Hour National Office because National Office has responsibility for the Davis-Bacon survey program. If the response from this initial contact is not satisfactory, then the process described in 2.) and 3.) should be followed.

With regard to any other matter not yet ripe for the formal process described here, initial contact should be with the Branch of Construction Wage Determinations. Write to:

Branch of Construction Wage Determinations Wage and Hour Division U.S. Department of Labor 200 Constitution Avenue, N.W. Washington, DC 20210

2.) If the answer to the question in 1.) is yes, then an interested party (those affected by the action) can request review and reconsideration from the Wage and Hour Administrator (See 29 CFR Part 1.8 and 29 CFR Part 7). Write to:

Wage and Hour Administrator U.S. Department of Labor 200 Constitution Avenue, N.W. Washington, DC 20210

The request should be accompanied by a full statement of the interested party's position and by any information (wage payment data, project description, area practice material, etc.) that the requestor considers relevant to the issue.

3.) If the decision of the Administrator is not favorable, an interested party may appeal directly to the Administrative Review Board (formerly the Wage Appeals Board). Write to:

Administrative Review Board U.S. Department of Labor 200 Constitution Avenue, N.W. Washington, DC 20210

4.) All decisions by the Administrative Review Board are final.

END OF GENERAL DECISION"

"General Decision Number: MI20240157 05/17/2024

Superseded General Decision Number: MI20230157

State: Michigan

Construction Type: Heavy PIPELINE

Counties: Michigan Statewide.

Note: Contracts subject to the Davis-Bacon Act are generally required to pay at least the applicable minimum wage rate required under Executive Order 14026 or Executive Order 13658. Please note that these Executive Orders apply to covered contracts entered into by the federal government that are subject to the Davis-Bacon Act itself, but do not apply to contracts subject only to the Davis-Bacon Related Acts, including those set forth at 29 CFR 5.1(a)(1).

If the contract is entered into on or after January 30, 2022, or the contract is renewed or extended (e.g., an option is exercised) on or after January 30, 2022:	 Executive Order 14026 generally applies to the contract. The contractor must pay all covered workers at least \$17.20 per hour (or the applicable wage rate listed on this wage determination, if it is higher) for all hours spent performing on the contract in 2024.
If the contract was awarded on or between January 1, 2015 and January 29, 2022, and the contract is not renewed or extended on or after January 30, 2022:	

The applicable Executive Order minimum wage rate will be adjusted annually. If this contract is covered by one of the Executive Orders and a classification considered necessary for

performance of work on the contract does not appear on this wage determination, the contractor must still submit a conformance request.

Additional information on contractor requirements and worker protections under the Executive Orders is available at http://www.dol.gov/whd/govcontracts.

Modification Number	Publication Date
0	01/05/2024
1	05/03/2024
2	05/17/2024

* ENGI0325-012 05/01/2024

Rates

Fringes

Power equipment operators -	
gas distribution and duct	
installation work:	
GROUP 1\$ 37.98	25.25
GROUP 2\$ 34.75	25.25

SCOPE OF WORK: The construction, installation, treating and reconditioning of pipelines transporting gas vapors within cities, towns, subdivisions, suburban areas, or within private property boundaries, up to and including private meter settings of private industrial, governmental or other premises, more commonly referred to as ""distribution work,"" starting from the first metering station, connection, similar or related facility, of the main or cross country pipeline and including duct installation.

Backhoe, crane, grader, mechanic, dozer (D-6 Group 1: equivalent or larger), side boom (D-4 equivalent or larger), trencher(except service), endloader (2 yd. capacity or greater).

GROUP 2: Dozer (less than D-6 equivalent), endloader (under 2 yd. capacity), side boom (under D-4 capacity), backfiller, pumps (1 or 2 of 6-inch discharge or greater), boom truck (with powered boom), tractor (wheel type other than backhoe or front endloader). Tamper (self-propelled), boom truck (with non-powered boom), concrete saw (20 hp or larger), pumps (2 to 4 under 6-inch discharge), compressor (2 or more or when one is used continuously into the second day) and trencher(service). Oiler, hydraulic pipe pushing machine, grease person and hydrostatic testing operator.

LAB01076-005 04/01/2024

MICHIGAN STATEWIDE

Rates

Fringes

LABORER (DISTRIBUTION WORK)

Zone 1\$ 27.16	13.45
Zone 2\$ 25.42	13.45
Zone 3\$ 23.55	13.45
Zone 4\$ 22.92	13.45
Zone 5\$ 22.95	13.45

DISTRIBUTION WORK - The construction, installation, treating and reconditioning of distribution pipelines transporting coal, oil, gas or other similar materials, vapors or liquids, including pipelines within private property boundaries, up to and including the meter settings on residential, commercial, industrial, institutional, private and public structures. All work covering pumping stations and tank farms not covered by the Building Trades Agreement. Other distribution lines with the exception of sewer, water and cable television are included.

Underground Duct Layer Pay: \$.40 per hour above the base pay rate.

Zone 1 - Macomb, Oakland and Wayne
Zone 2 - Monroe and Washtenaw
Zone 3 - Bay, Genesee, Lapeer, Midland, Saginaw, Sanilac,
Shiawassee and St. Clair
Zone 4 - Alger, Baraga, Chippewa, Delta, Dickinson, Gogebic,
Houghton, Iron, Keweenaw, Luce, Mackinac, Marquette,
Menominee, Ontonagon and Schoolcraft
Zone 5 - Remaining Counties in Michigan

WELDERS - Receive rate prescribed for craft performing operation to which welding is incidental.

Note: Executive Order (EO) 13706, Establishing Paid Sick Leave for Federal Contractors applies to all contracts subject to the Davis-Bacon Act for which the contract is awarded (and any solicitation was issued) on or after January 1, 2017. If this contract is covered by the EO, the contractor must provide employees with 1 hour of paid sick leave for every 30 hours they work, up to 56 hours of paid sick leave each year. Employees must be permitted to use paid sick leave for their own illness, injury or other health-related needs, including preventive care; to assist a family member (or person who is like family to the employee) who is ill, injured, or has other health-related needs, including preventive care; or for reasons resulting from, or to assist a family member (or person who is like family to the employee) who is a victim of, domestic violence, sexual assault, or stalking. Additional information on contractor requirements and worker protections under the EO is available at

https://www.dol.gov/agencies/whd/government-contracts.

Unlisted classifications needed for work not included within the scope of the classifications listed may be added after award only as provided in the labor standards contract clauses (29CFR 5.5 (a) (1) (iii)).

The body of each wage determination lists the classification and wage rates that have been found to be prevailing for the cited type(s) of construction in the area covered by the wage determination. The classifications are listed in alphabetical order of ""identifiers"" that indicate whether the particular rate is a union rate (current union negotiated rate for local), a survey rate (weighted average rate) or a union average rate (weighted union average rate).

Union Rate Identifiers

A four letter classification abbreviation identifier enclosed in dotted lines beginning with characters other than ""SU"" or ""UAVG"" denotes that the union classification and rate were prevailing for that classification in the survey. Example: PLUM0198-005 07/01/2014. PLUM is an abbreviation identifier of the union which prevailed in the survey for this classification, which in this example would be Plumbers. 0198 indicates the local union number or district council number where applicable, i.e., Plumbers Local 0198. The next number, 005 in the example, is an internal number used in processing the wage determination. 07/01/2014 is the effective date of the most current negotiated rate, which in this example is July 1, 2014.

Union prevailing wage rates are updated to reflect all rate changes in the collective bargaining agreement (CBA) governing this classification and rate.

Survey Rate Identifiers

Classifications listed under the ""SU"" identifier indicate that no one rate prevailed for this classification in the survey and the published rate is derived by computing a weighted average rate based on all the rates reported in the survey for that classification. As this weighted average rate includes all rates reported in the survey, it may include both union and non-union rates. Example: SULA2012-007 5/13/2014. SU indicates the rates are survey rates based on a weighted average calculation of rates and are not majority rates. LA indicates the State of Louisiana. 2012 is the year of survey on which these classifications and rates are based. The next number, 007 in the example, is an internal number used in producing the wage determination. 5/13/2014 indicates the survey completion date for the classifications and rates under that identifier.

Survey wage rates are not updated and remain in effect until a new survey is conducted.

Union Average Rate Identifiers

Classification(s) listed under the UAVG identifier indicate that no single majority rate prevailed for those classifications; however, 100% of the data reported for the classifications was union data. EXAMPLE: UAVG-OH-0010 08/29/2014. UAVG indicates that the rate is a weighted union average rate. OH indicates the state. The next number, 0010 in the example, is an internal number used in producing the wage determination. 08/29/2014 indicates the survey completion date for the classifications and rates under that identifier.

A UAVG rate will be updated once a year, usually in January of each year, to reflect a weighted average of the current negotiated/CBA rate of the union locals from which the rate is based.

State Adopted Rate Identifiers

Classifications listed under the ""SA"" identifier indicate that the prevailing wage rate set by a state (or local) government was adopted under 29 C.F.R 1.3(g)-(h). Example: SAME2023-007 01/03/2024. SA reflects that the rates are state adopted. ME refers to the State of Maine. 2023 is the year during which the state completed the survey on which the listed classifications and rates are based. The next number, 007 in the example, is an internal number used in producing the wage determination. 01/03/2024 reflects the date on which the classifications and rates under the ?SA? identifier took effect under state law in the state from which the rates were adopted.

WAGE DETERMINATION APPEALS PROCESS

1.) Has there been an initial decision in the matter? This can be:

- * an existing published wage determination
- * a survey underlying a wage determination
- * a Wage and Hour Division letter setting forth a position on a wage determination matter
- * a conformance (additional classification and rate) ruling

On survey related matters, initial contact, including requests for summaries of surveys, should be with the Wage and Hour National Office because National Office has responsibility for the Davis-Bacon survey program. If the response from this initial contact is not satisfactory, then the process described in 2.) and 3.) should be followed.

With regard to any other matter not yet ripe for the formal process described here, initial contact should be with the Branch of Construction Wage Determinations. Write to:

> Branch of Construction Wage Determinations Wage and Hour Division U.S. Department of Labor 200 Constitution Avenue, N.W. Washington, DC 20210

2.) If the answer to the question in 1.) is yes, then an interested party (those affected by the action) can request review and reconsideration from the Wage and Hour Administrator (See 29 CFR Part 1.8 and 29 CFR Part 7). Write to:

Wage and Hour Administrator U.S. Department of Labor 200 Constitution Avenue, N.W. Washington, DC 20210

The request should be accompanied by a full statement of the interested party's position and by any information (wage payment data, project description, area practice material, etc.) that the requestor considers relevant to the issue.

3.) If the decision of the Administrator is not favorable, an interested party may appeal directly to the Administrative Review Board (formerly the Wage Appeals Board). Write to:

Administrative Review Board U.S. Department of Labor 200 Constitution Avenue, N.W. Washington, DC 20210

4.) All decisions by the Administrative Review Board are final.

```
------
```

END OF GENERAL DECISION"



EGLE Test Well Approval Letter





GRETCHEN WHITMER GOVERNOR

STATE OF MICHIGAN DEPARTMENT OF ENVIRONMENT, GREAT LAKES, AND ENERGY BAY CITY DISTRICT OFFICE



June 13, 2024

Kim Smith Union Township 2010 South Lincoln Road Mt. Pleasant, MI 48858

WSSN: 06725 County: Isabella

Dear Kim Smith:

SUBJECT: Union Township – Test Well 12 Approval Updated

The Department of Environment, Great Lakes, and Energy (EGLE), Drinking Water and Environmental Health Division (DWEHD) has reviewed the documentation submitted, and completed a site inspection of the proposed test well 12 (TW-12) location on March 13, 2023. During the latest site visit on May 29, 2024, it was determined a follow up site inspection was not needed prior to the installation of the final TW-12. The proposed capacity of the finished well will be at most 800 gallons per minute. Based on the results of the Adverse Resource Impact (ARI) completed by EGLE's Source Water Unit, TW-12 shall not be pumped more than 12 hours per day to qualify for Zone B.

During the site investigation, it was determined TW-12 was able to meet the minimum isolation distance requirements from major sources of contamination. The Township is also the owner of the minimum 200-foot isolation radius around the wellhead. No isolation distance variance will be required for TW-12.

This letter grants drilling approval to conduct TW-12 site investigation work for the Union Township Community Water Supply. TW-12 will be completed at approximately 43.5659, -84.7698. According to a proposal submitted by Gourdie Fraser on May 3, 2024, TW-12 will utilize a 12-inch schedule 80 steel casing that will extend to a depth no greater than 280 feet. TW-12 is slated to be equipped with a wire wound stainless screen extending 20 feet below the casing.

Union Township has already installed a 6-inch PVC monitoring well to test the aquifer for sustainable well flows. A second monitoring well will be installed on site to monitor the drawdown from TW-12 as required by EGLE policy ODWMA-399-003, *Aquifer Test Requirements for Public Water Supply Wells.* Should conditions prove favorable during the testing and construction of TW-12, Union Township will apply for an Act-399 permit to construct the 12-inch production well.

Once the test well has been drilled, the following documentation must be submitted prior to applying for an Act-399 permit:

- 1. A final site plan showing the exact location of the test well relative to all major and potential sources of contamination. Additionally, the site plan should indicate the 100-year flood elevations relative to the wells.
- 2. A log of the test well. A pump record must also be included.
- 3. The results of a 72-hour pump test. According to EGLE standard policy *ODWMA-399-003 Aquifer Test Requirement for Public Water Supply Wells*, a 72-hour pump test must be completed to determine the reliability of the water source. A copy of the forementioned policy is included in this letter. The final permit will not be issued until the results of the required 72-hour pump test are completed and reviewed by this office.
- 4. Evidence that the annular space between the drill holes and well casings have been properly filled with neat cement grout. This requirement also applies to any observation wells that will remain in the standard isolation area.
- 5. Chemical monitoring must be done on the water from the proposed test well to help determine if there are similarities between the existing observation wells and the proposed test well, and to determine the potability of the water produced from the new well. A copy of the required chemical monitoring is included with this letter. The final permit will not be issued until the chemical monitoring has been completed and reviewed by this office.
- 6. Detailed plans and specifications must be submitted for the test well including depth, diameter, pump setting, pump curves, etc. must be collected at the end of the pump test for analysis. Copies of the analytical results along with conclusions and recommendations on the water quality will need to be included in the Report. Information on EGLE's Drinking Water Laboratory and list of other certified laboratories can be viewed at www.michigan.gov/drinkingwater.

This test well approval letter does not approve TW-12 for use as a production well or connection to a community water supply system. Installation of pump equipment and related appurtenances enabling a connection to the water system is prohibited. Before TW-12 can be switched to production, an Act-399 permit must be submitted to the Bay City District Office. A permit can be submitted electronically through the MiEHDWIS portal for Union Township. The permit application, construction specifications, and plans will need to be completed by an engineer registered in the State of Michigan.

<u>This test well approval letter expires in two years of the date of this letter.</u> This letter does not remove the need for other applicable local, state, or federal approvals or permits. If you should have any questions regarding this letter, please contact me by email at mudds@michigan.gov or by using the information below.

Sincerely,

Show Mull

Shane Mudd District 22 Engineer Bay City District Office Drinking Water and Environmental Health 517-388-3582

Enclosure(s): New Well Chemical Monitoring Requirements *ODWMA-399-003 Aquifer Test Requirement for Public Water Supply Wells*

cc: Shawn McBride, OIC Central Michigan Health Department

CHEMICAL MONITORING REQUIREMENTS FOR NEW COMMUNITY WATER SUPPLY WELLS

PARTIAL CHEMISTRY

(R, 32)* Nitrate Nitrite Fluoride Sulfate Chloride Sodium

WATER QUALITY PARAMETERS

(CORR, 33)* Alkalinity Calcium Conductivity Orthophosphate as PO4 pH (analyze in field) Temperature (analyze in field)

GENERAL METALS

(CPM1, 36ME)* Iron Manganese Copper Zinc

METALS

(CMET2, 36ME)* Arsenic Barium Cadmium Chromium Mercury Antimony Beryllium Nickel Selenium Thallium

CYANIDE

(CCN, 36CN)* Cyanide

VOLATILE ORGANICS (VOC)

(CXVO, 36VO)* Benzene Carbon Tetrachloride o-dichlorobenzene p-dichlorobenzene 1,2-dichloroethane 1,1-dichloroethylene cis-1,2-dichloroethylene trans-1,2dichloroethylene Dichloromethane (methylene chloride) 1,2-dichloropropane Ethylbenzene Monochlorobenzene Styrene Tetrachloroethylene Toluene 1,2,4-trichlorobenzene 1,1,1-trichlorethane 1,1,2-trichlorethane Trichloroethylene Xylenes (total) Vinyl Chloride

SYNTHETIC ORGANICS (SOC)

Pesticides (CXPT, 36PT)* Alachlor Atrazine Benzo(a)pyrene Chlordane Di(2-ethylhexyl) adipate Di(2-ethylhexyl) phthalate Endrin Heptachlor Heptachlor Epoxide Hexachlorobenzene Hexachlorocyclopentadiene Lindane Methoxychlor **Polychlorinated Biphenols** Simazine Toxaphene

SOC (cont.)

Herbicides (CXHB, 36HB)* Dinoseb Pentachlorophenol Picloram 2,4-D 2,4,5-TP (Silvex)

Carbamates

(CXLP, 36LP)* Aldicarb Aldicarb Sulfoxide Aldicarb Sulfone Carbofuran Oxamyl (vydate)

<u>PFAS</u>

(CPFAS, 36PF)* Perfluorobutanesulfonic Acid (PFBS) Perfluorohexane Sulfonic Acid (PFHxS) Perfluorononanoic Acid (PFNA) Perfluoroctane Sulfonic Acid (PFOS) Perfluoroctanoic Acid (PFOA) Perfluorohexanoic Acid (PFHxA) HFPO-DA

RADIOACTIVITY

Uranium (CU, 36ME)* Not performed at EGLE Lab: Gross Alpha Radium 226 Radium 228

A certified laboratory must perform the above testing.

Michigan Department of Environment, Great Lakes, and Energy (EGLE) Laboratory scans may include other contaminants for which monitoring is not mandated.

* EGLE Lab Test Code and Sample Unit

DEQ	OFFICE OF DRINKING WATER AND MUNICIPAL ASSISTANCE POLICY AND PROCEDURE		DEPARTMENT OF ENVIRONMENTAL QUALITY
Original Effective Date:	Subject:		Category:
December 1, 1997	Aquifer Test Requirement		Internal/Administrative
Deviced Defer	for Public Water Supply V Division/Office and Prog		External/Noninterpretive
Revised Date: April 14, 2004	ODWMA-Field Operation	ODWMA-Field Operations Section and Environmental Health Section	
Reformatted Date:	Number: Page:		
January 14, 2013	ODWMA-399-003	1 of 6	

A Department of Environmental Quality (DEQ) Policy and Procedure cannot establish regulatory requirements for parties outside of the DEQ. This document provides direction to DEQ staff regarding the implementation of rules and laws administered by the DEQ. It is merely explanatory; does not affect the rights of, or procedures and practices available to, the public; and does not have the force and effect of law.

INTRODUCTION, PURPOSE, OR ISSUE:

The goal of this policy and procedure is to establish standards for the acquisition of information used in implementing sound groundwater resource management practices. The Office of Drinking Water and Municipal Assistance (ODWMA) has established the following requirements and evaluation criteria for yield tests and hydrogeological assessments on wells serving public water supply systems. The requirements for a yield test are based upon widely accepted practices for conducting an aquifer test for the purpose of estimating potential yields from an aquifer and wells, characterizing the groundwater resource, and managing the groundwater resource.

AUTHORITY:

R 325.10807 (Rule 807), R 325.10809 (Rule 809), R 325.10812 (Rule 812), R 325.10813 (Rule 813), R 325.10814 (Rule 814), and R 325.10830 (Rule 830) of the administrative rules adopted under the Safe Drinking Water Act, 1976 PA 399, as amended, covering the location of wells, isolation area modification, location of wells with respect to major sources of potential contamination, studies of hydrogeological conditions by suppliers of water to Type I and Type IIa public water supplies, studies of suppliers of water of Type IIb and Type III public water supplies, and yield or performance testing requirements.

STAKEHOLDER INVOLVEMENT:

This policy and procedure was vetted before the consulting community through a public meeting in 1995. There were no objections to the policy and procedure. Language was added, such as the requirements for obtaining static water elevations and the determination of the groundwater gradient and direction of flow, at the recommendation of the consulting community.

DEFINITIONS:

High Capacity Well: a well or combination of wells that is or will be equipped with a pump of 70 gallons per minute (gpm) or greater capacity intended to serve a Type I public water supply

Subject: Aquifer Test Requirements for Public Water Supply Wells Number: ODWMA-399-003

Page 2 of 6

system, or a Type II or Type III public water supply system with a pump of 70 gpm or greater capacity where the projected water withdrawal is over 100,000 gallons per day average for any 30 consecutive days.

Hydrogeologic Assessment: a study of hydrogeologic conditions, including a yield test, conducted for the purpose of determining an isolation area or assessing the acceptability of a well location.

Low Capacity Well: a well or combination of wells intended to serve a Type I, Type II, or Type III public water supply system that does not meet the definition of high capacity.

Yield Test: a test completed to determine the long-term production capability and/or drawdown of an aquifer or well.

POLICY:

- 1. Yield Tests for High Capacity Wells: High capacity wells shall be subject to the requirements of this policy and procedure.
- 2. Yield Tests for Low Capacity Wells: The requirements of this policy and procedure may apply to a low capacity well where deemed necessary by the ODWMA. Yield tests on low capacity wells may be required to fulfill all or a portion of this policy and procedure as deemed necessary by the ODWMA.
- 3. Hydrogeological Assessments: Yield tests conducted as part of a hydrogeologic assessment, such as those required under R 325.10830 on a Type I, Type II, or Type III well or a Wellhead Protection Area delineation, shall conform to the requirements of this policy and procedure. Waiver of the requirements for a yield test shall be contingent upon the availability of information on the aquifer necessary to completing the assessment using existing sources of information.
- 4. Replacement of Well Capacity: The requirements of this policy and procedure may be waived where a well intended to serve an existing Type I, Type II, or Type III public water supply is being constructed for the sole purpose of replacing previously existing capacity. Waiver of the requirements shall be contingent upon the availability of existing information that fulfills the requirements and intent of this policy and procedure.

PROCEDURES:

The purpose of an aquifer test is to define aquifer hydraulic characteristics and determine the ability of the aquifer to yield water. Data from an aquifer test shall be subject to a suitable mathematical analysis to predict the effects of continuous pumping with no recharge and determine a safe withdrawal rate from the aquifer. In certain instances, an aquifer test may be required to assess the effects of well interferences, determine if groundwater recharge or barrier boundaries exist, or assess the aquifer's vulnerability to contamination.

Number: ODWMA-399-003

Subject: Aquifer Test Requirements for Public Water Supply Wells

Page 3 of 6

Observation Well Requirements – Aquifer tests shall be conducted using a minimum of two observation wells. The observation wells may consist of adjacent wells terminated in the same aquifer and not in service during the aquifer test, or wells constructed for the sole purpose of obtaining drawdown measurements during the aquifer test. Observation wells shall be completed in the same aquifer and screened at or near the depth of the production well. If the production well terminates in the bedrock, the observation wells shall terminate in the same bedrock formation at approximately the same depth and exhibit a similar interval of open borehole. It is recommended observation wells be located at distances from the production well one to five times the thickness of the aquifer and at right angles to each other. The observation wells shall be located at different distances from the production well.

Location Information – Locations for all wells at the well site or used in the aquifer test (production well and observation wells) shall be obtained. Locations shall be obtained using a global positioning system and reported as latitude and longitude in degrees-minutes-seconds or in degrees to an accuracy of 0.00001 of a degree.

Water Well Records – Water well records for all wells at the site shall be entered into Wellogic or copies of the water well records transmitted to the ODWMA for entry into Wellogic. The water well records shall include complete and accurate location information, which at a minimum is to include the latitude and longitude of the well, the township name, township number, range number, section number, and county name where the wells are located. (Note: Transmittal of water well records to the ODWMA does not preclude the responsibility on the part of the water well driller to retain a copy and transmit a copy of the water well record to the local health department and the owner of the well in accordance with the Michigan Water Well Construction and Pump Installation Code, Part 127, Water Supply and Sewer Systems, of the Public Health Code, 1978 PA 368, as amended, and the administrative rules promulgated thereunder).

Static Water Elevations, Groundwater Gradient, and Direction of Flow – Static water elevations shall be obtained in all wells constructed at the well site or utilized in the aquifer test. Static water elevations shall be provided in feet above mean sea level (ft AMSL) with reference to the National Geodetic Vertical Datum of 1929 or the North American Vertical Datum of 1988. Static water elevations shall be determined by surveying the top-of-casing (ft AMSL), measuring the depth from the top-of-casing to the static water level in the well, and subtracting this depth from the top-of-casing elevation to determine the static water elevation in the wells. All surveyed elevations, depth from the top-of-casing to the static water level, and static water elevations shall be reported to an accuracy of 0.01 feet.

The static water elevations shall be used to determine the groundwater gradient and the direction of groundwater flow. The gradient and direction of groundwater flow shall be determined by "triangulation," at a minimum, on three static water elevations (one from the production well and one each from the two observation wells). Wells may be in such close proximity that obtaining an accurate groundwater gradient and direction of groundwater flow is

Subject: Aquifer Test Requirements for Public Water Supply Wells

Number: ODWMA-399-003

Page 4 of 6

not possible. In such instances the top-of-casing elevation, depth from the top-of-casing to the static water level, and static water elevation shall be provided.

Prior to the Aquifer Test – The collection of background static water levels is required to account for any natural or manmade trends in groundwater level that might impact the outcome of the aquifer test. Before beginning the aquifer test, static water level measurements shall be obtained from the production well and observation wells. Static water level measurements shall be taken at a minimum of one reading every hour for a period of time equal to at least 1/3 of the anticipated length of the aquifer test.

Pumping Rate and Duration – The production well shall be set up and equipped to discharge at or above the desired production rate for the duration of the aquifer test. Provisions shall be made to maintain a constant flow rate from the production well over the course of the aquifer test. Periodic measurement of the flow rate should be made to ensure a constant discharge. Water from the production well shall be discharged in a manner that will not impact water levels in the aquifer or the outcome of the aquifer test. Provisions shall be provided to control or precisely know the time and magnitude of groundwater withdrawals from the aquifer as a result of nearby large capacity wells producing from the same aquifer.

Where a production well is completed in a confined aquifer, the duration of the aquifer test shall be a minimum of 24 hours. Where hydrogeologic data suggests the aquifer is unconfined, the duration of the aquifer test shall be a minimum of 72 hours.

Drawdown and Recovery Measurements – During the aquifer test, drawdown measurements shall be recorded in the production well and observation wells to an accuracy of 0.01 feet. Drawdown measurements shall be made in the production well and observation wells, at a minimum, in accordance with the following schedule:

ELAPSED TIME	MEASUR
0 to 10 minutes	1 per min
10 to 20 minutes	Every 2 m
20 to 60 minutes	Every 5 m
60 to 180 minutes	Every 15
180 to 360 minutes	Every 30
360 minutes to completion	Every 60

MEASUREMENT FREQUENCY

1 per minute Every 2 minutes Every 5 minutes Every 15 minutes Every 30 minutes Every 60 minutes

Upon completion of pumping, measurements of water level recovery shall be obtained from the production and observation wells for a period of time not less than 1/3 the length of the period of pumping. During recovery, measurements shall be made in accordance with the schedule as noted above for drawdown measurements.

The pretest, time-drawdown, and recovery data that is collected shall be provided in both hard copy and digital form to the ODWMA. Where data has been automatically collected in digital form at a frequency greatly in excess of the aforementioned elapsed time and measurement frequency, the data shall be reduced to a reasonable and manageable size and form prior to submittal of the data to the ODWMA.

Subject: Aquifer Test Requirements for Public Water Supply Wells Number: ODWMA-399-003

Page 5 of 6

Analysis of Data – At a minimum, the aquifer hydraulic characteristics transmissivity and storage coefficient shall be determined employing the methods of Cooper and Jacob (1946) or Theis (1935). More complex methods of analysis, including but not limited to the following, should be used where appropriate to the area hydrogeology and response of the aquifer to the withdrawal of groundwater:

Hantush and Jacob, 1955 – leaky-confined conditions Hantush, 1960 – leaky-confined conditions Neuman, 1972 – unconfined conditions and/or delayed yield Neuman, 1974 – unconfined conditions and partial penetration Hantush, 1961 – partial penetration Ferris, et al., 1962 – the presence of boundaries

The analysis of data shall include a prediction of the effects of 100 days pumping at the maximum pumping rate of the permanent pump. The predictions shall include the following:

- Maximum safe withdrawal rate for the production well.
- Projected drawdown in the production well (corrected for well losses where necessary).
- Projected drawdown throughout the aquifer (i.e., distance-drawdown or plan review).

REFERENCES:

- Cooper, H.H., Jr., and C.E. Jacob, 1946. A generalized graphical method for evaluating formation constants and summarizing well field history, Transactions of the American Geophysical Union, Vol. 27, pp. 526-534.
- Ferris, J.G., D.B. Knowles, R.H. Brown, and R.W. Stallman, 1962. *Theory of Aquifer Tests,* Ground-Water Hydraulics, Geological Survey Water-Supply Paper 1536-E, p. 174.
- Hantush, M.S. and C.E. Jacob, 1955. *Non-steady radial flow in an infinite leaky aquifer,* Transactions of the American Geophysical Union, Vol. 36, pp. 95-100.
- Hantush, M.S., 1960. *Modification of the theory of leaky aquifers, Journal of Geophysical* Research, Vol. 65, No. 11, pp. 3713-3725.

Hantush, M.S., 1961. *Drawdown around a partially penetrating well*, Journal of Hydraulic Division, Proceeding of the American Society of Civil Engineers, Vol. 87(HY4), pp. 83-98.

Neuman, S.P., 1972. Theory of flow in unconfined aquifers considering delayed response of the watertable, Water Resources Research, Vol. 11, pp. 1031-1045.

Neuman, S.P., 1974. Effect of partial penetration on flow in unconfined aquifers considering delayed gravity response, Water Resources Research, Vol. 10, No. 2, pp. 303-312.

Subject: Aquifer Test Requirements for Public Water Supply Wells Number: ODWMA-399-003

Page 6 of 6

Theis, C.V., 1935. The relation between the lowering of the piezometric surface and the rate and duration of discharge of a well using ground-water storage, Transactions of the American Geophysical Union, Vol. 16, pp. 519-524.

OFFICE CHIEF APPROVAL:

Line (shekter A'T

Liane J. Shekter Smith, Chief Office of Drinking Water and Municipal Assistance

<u>1/18/2013</u> Date



Existing 6-inch Monitoring Well Analysis Report



lonia, MI / 616.527.0050 Fenton, MI / 810.215.1295



August 29, 2023

Kim Smith, Utilities Director Charter Township of Union Mt. Pleasant, MI

RE: Observation Well Drilling, Construction and APT Analysis- Observation Well 23A, Union Charter Township, Michigan

Dear Mrs. Smith:

Peerless-Midwest, Inc. (PMI) was contracted by the Charter Township of Union, Michigan (Union Township) in collaboration with their Township Engineer, Gourdie Fraser (GFA) to construct an observation well (OW 23A); conduct an aquifer performance test (APT); analyze the APT data sets; determine the 100-day maximum safe yield rating potential for a new future well at the proposed site (The Site) in Union Township, Michigan; and construction details of a 6-inch well that will be converted to a monitoring well upon project completion.

The Site is approximately 2 miles south of downtown Mt. Pleasant, Michigan. OW 23A is located approximately 650 feet west of South Mission Road and 810 feet south of East Deerfield Road. The Site is located on the Mount Pleasant USGS 1:24,000 quadrangle in the northeast quarter of Section 34, Union Township (T14N, R4W), Isabella County, Michigan (Figure 1).

Project Need :

The existing East Side Iron Removal Facility (Isabella Facility) is owned and operated by Union Township and provides municipal water service to the customers within the Township. The facility operates on two (2) 400 gpm and one (1) 700 gpm production wells (Wells #7, #10 and #11) all located at the facility, which provides iron removal treatment utilizing two (2) 750 gpm pressure filters and then distributes water out to system. Well #7, #10 and #11 are all located within the same aquifer. Based on the development and testing of the three (3) Isabella Facility Wells #7, #10, and #11 it was determined that the aquifer is capable of producing a rated capacity of 1100 GPM allowing the Township to have the flexibility to use Well #7 simultaneously with one of the other wells (well #11 or #10 – operating lead / lag).

With limited aquifer capacity at the Isabella Facility, the Township began investigating locations for a new well site to supplement future demand needs of the East Side Pressure District. A feasibility study completed by GFA in November 2021 identified several plausible sites of

which they ultimately selected a 14 acre parcel they owned located at 5076 South Mission Road. In 2022 the Township was successful in obtaining a Source Water Protection Grant from Michigan Department of Environment, Great Lakes and Energy (EGLE) Source Water Protection Grant in 2022 to partially fund further exploration of this site. This year the Township solicited a Request for Proposals (RFP) to retain a well driller to proceed with this work. It was the intent of the RFP scope for the selected contractor to construct and develop an observation well and demonstrate that the aquifer would be capable of meeting the proposed capacity requirements of 400 Gallons Per Minute or greater for future use. This well, upon completion of the analysis will be utilized as a monitoring well for a future test production and associated well pump testing, if applicable.

Geologic/ Hydrogeologic Background

The Michigan Department of Environment, Great Lakes, and Energy (EGLE) identifies the primary unconsolidated material at the Site as end moraines of medium-textured till. Till is typically considered poorly sorted (well-graded), unstratified material. These materials are deposited directly by ice, as compared to meltwater deposits, and are often angular in shape. Given the poorly sorted nature of the materials, till deposits often don't have vertically continuous sand and gravel units required for high-capacity well development and thus aren't typically utilized for this application. Wells completed in these materials are often able to meet the needs of domestic users where sand and gravel lenses are present.

Moraines are the landforms formed by the accumulation of till which are deposited as a result of advances/ retreats of glaciers. End moraines, as their name suggests, form at the terminus, or end, of a glacier. When the glacier stops "advancing" and temporarily pauses (is neither "advancing" or "retreating"), till is continuously deposited, and is able to form a ridge or mound at the end of the glacier, before it starts retreating. As explained above, end moraines are not typically associated with high-capacity wells, given the limited vertical thickness of sand and gravel deposits.

EGLE maps identify the consolidated material near the Site as Saginaw Formation. The Saginaw Formation is identified as Pennsylvanian-aged (323-299 million years ago) and is up to 400 feet thick in areas. The Saginaw Formation is also identified as sandstone and is often combined with the underlying Parma Sandstone, where present. The Saginaw Formation is utilized as an aquifer source where prolific unconsolidated materials are not available.

Well Drilling

In July of 2023, one well was constructed (OW 23A using the direct rotary method. At OW 23A, a thick sequence of glacial till was encountered from ground level to 147 feet below ground level (bgl). This sequence was primarily composed of clay with a thin lens of sand from 90 to 110 feet bgl. A continuous sand and gravel formation was then encountered from 147 feet bgl to at least 160 feet bgl, Only glacial till and clay was found below that depth to 300 feet. OW 23A was completed as a 6-inch diameter PVC-cased well. This well has 150 feet of 6-inch diameter PVC casing set from 2 feet above ground level (agl) to 148 feet bgl and 10 feet of 0.030-inch slot 6-inch diameter stainless steel, wire-wrapped screen from 148 feet bgl to 158 feet bgl. The annular space was filled with Type 1L Neat Cement grout from ground level to 147 feet bgl and silica gravel pack from 147 feet bgl to 158 feet bgl. The static water level was recorded as 12.30 feet below top of casing (btoc).

Aquifer Performance Test

An aquifer performance test (APT) was conducted at the Site to determine the aquifer hydraulic parameters and provide information necessary to determine the 100-day safe yield rating of a proposed future twelve-inch production well located near OW 23A. An 8 hour APT was completed at OW 23A on August 1st, 2023. Water levels were recorded within the well during the background, pumping, and recovery periods at one-minute intervals using pressure transducers equipped with data loggers. Water levels within the well were recorded regularly by field technicians during the pumping period. The well location is shown in Figure 2.

Background Period

Background readings were collected within OW 23A for 21 hours before the test began to document natural fluctuations in water levels. Except for valve adjustments immediately prior to the start of the test, the potentiometric surface varied 0.76 feet in OW 23A during the background period. The minor interference was attributed to nearby high-capacity well operations.

Pumping Period

OW 23A was pumped at a rate of 112 gpm for the duration of the 8-hour APT. The water level within OW 23A before starting the pump was 12.30 feet btoc. The water level within OW 23A after 8 hours of pumping was 96.50 feet btoc, resulting in a specific capacity of 1.33 gallons per minute per foot of drawdown (gpm/ft dd). The graphical representation of transducer data sheets, field data sheets, and reduced transducer drawdown data are provided in Attachment B.

Recovery Period

Recovery readings were recorded by pressure transducers equipped with data loggers within OW 23A for 144 hours after the pump was shut down. Water levels in OW 23A recovered to 95% of the drawdown within 37 minutes and 99% of the drawdown within 6 hours of the pump being turned off. The reduced transducer recovery data is provided in Attachment B.

APT Analysis/ Production Well Design

<u>APT Analysis</u>

The drawdown data from OW 23A were analyzed using the analytical modeling software AQTESOLV® (HydroSOLV, 2007). The Dougherty-Babu (1984) method for a confined aquifer was used for analysis of drawdown data to calculate the transmissivity (**T**) and storativity (**S**). The Theis (1935) method was used for analysis of recovery data to calculate **T** as well. The average **T** is calculated to be 828.8 square feet per day (ft²/day) and the average **S** is calculated to be 8.54 x 10⁻⁵ (unitless). Assuming an aquifer thickness of 13 feet, the average calculated hydraulic conductivity (**K**) is calculated to be 63.754 feet per day (ft/day) and the specific storage (**Ss**) is calculated to be 6.57 x 10⁻⁶ per foot (ft⁻¹). These results are summarized below in Table 1. Copies of the graphical analyses are provided in Attachment C. The aquifer responds confined to pumping, which will prevent the downward migration of contaminants.

Wells	Analysis Method	Transmissivit y (ft²/day)			Specific Storage (ft ⁻¹)		
OW 23A	Dougherty- Babu (1984)	9993		8.54 x 10⁻⁵	6.57 x 10⁴		
OW 23A Recovery	Theis (1935) Recovery	738.3	56.792	-	-		
Average		828.8	63.754	8.54 x 10 ⁻⁵	6.57 x 10 ⁻		

TABLE 1 Well OW 23A Aquifer Performance Test Analysis Results

Safe Yield Analysis

A safe yield is generally determined by extrapolating well performance based on the average hydraulic parameter values and well efficiency results for 100 days of continuous pumping with no recharge to the aquifer. PMI extrapolated data from the 6" well to predict performance for a proposed future 12" production well at the same site location and depth. The 100-day safe yield production rate for this new 12-inch diameter production well (referred to as Well 12 for this report) was calculated using the AQTESOLV® Forward Solution method which is a predicting tool that estimates the drawdown observed in a well using specified pumping rate and hydraulic parameter values as inputs into the appropriate analytical solution. Proposed Well 12 is assumed to be constructed at the same depth with the same lithology as the six-inch well and have the same hydraulic parameters. This forward solution does not take into account any potential interference to any existing production wells in the well field if they were to be ran simultaneously.

Using the AQTESOLV® forward solution, the average hydraulic parameter values summarized in Table 1 were used as input to the Dougherty-Babu (1984) analytical solution and the 100-day safe yield values for Proposed Well 12 was estimated. The forward solution was modeled with Proposed Well 12 pumping at 152 gpm. At this rate, the 100-day predicted drawdown in Proposed Well 12 is 117.82 feet. With an assumed static water level of 12.30 feet btoc at Proposed Well 12, the predicted pumping water level is 130.12 feet. Graphic results with the predicted 100-day drawdown are provided in Attachment D. Based on these calculations, Proposed Well 12 can safely yield 152 gpm for 100 days. Using specific capacity data the well yield is projected to be 175 gpm.

In our experience extrapolating the data from a 6" well to a 12" well, we feel that you can use a multiplier of 2-4 times the transmissivity measured on the small test well due to well loses in the 6" well at high flow rates. Using that data, we estimate you can achieve 300 to 600 gpm out of a properly developed 12" well on this site. There are no guarantees of that quantity. This is the best estimate we can make based upon the data from a single 6" observation well projection.

We recommend based upon the results for the 6" observation well that there is enough data to support further exploring the site and potential further with a 12" test/production well. It is also likely the site could support more than one well, subject to further test drilling and assuming adequate isolation area is available.

Future 12" Well Construction

A sieve analysis was conducted on the interval from 147 to 160 feet below grade. Based on those results, we feel a properly constructed 12" well would have an .080" slot well screen with a

corresponding gravel pack. Thirteen feet of well screen would be used. A graph of the sieve analysis is attached along with a proposed well construction print.

Groundwater Chemistry

Water samples were collected at the time of the testing to evaluate quality compliant with EGLE requirements. The chemistry results are not yet available from the laboratory at the time of this report. We expect those results within two weeks or early September and will be provided upon receipt.

Results and Conclusions

PMI was contracted by Union Township to construct a six-inch well (OW 23A); conduct an APT; analyze the APT data set; and determine the 100-day maximum safe yield rating for a proposed potential future new 12-inch diameter production wells in Union Township, Michigan. The extrapolation was based upon field collected data from a 6-inch well that was constructed onsite. The drawdown data were analyzed using the Dougherty-Babu (1984) method for a confined aquifer. The transmissivity of the aquifer is calculated to be 828.8 ft²/day and the storativity is calculated to be 8.54 x 10⁻⁵. Based upon the results, it is our opinion that this site could support a 12" production well between 300 to 600 gpm with possibility for a second well. The final **allowable final capacity of the proposed future production well will depend on the results of the Adverse Resource Impact** (ARI) as completed by EGLE's Source Water Unit.

EGLE provided a letter of approval in March 2023 supporting the construction of the observation well. However please note the naming convention used in that letter differed as it was referred to as TW12 and is the same well as referred to in this report (OW23A). Please note, the EGLE letter refers to this OW-23A as TW-12 and they are in fact one in the same.

The calculations presented within this report are based upon the current understanding of the aquifer properties at the Site. If future investigations at the Site are conducted, further evaluation of the aquifer is recommended (i.e. additional APTs) to verify the aquifer hydraulic parameters are consistent with the findings of this report. If the aquifer parameters vary at the Site, the safe yield analysis and resulting recommended pump setting should be re-evaluated.

* * *

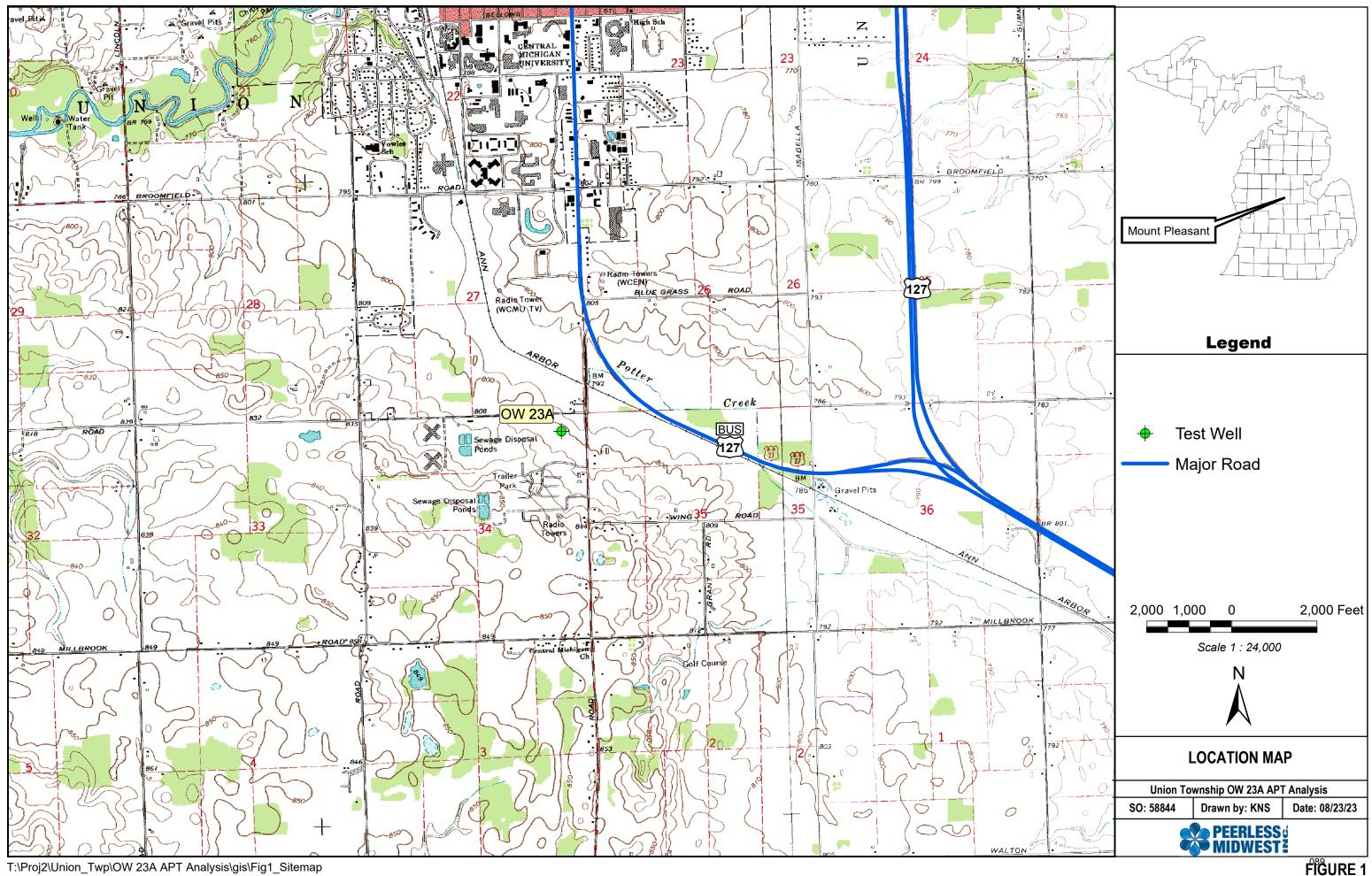
We appreciate the opportunity to provide Union Township with professional hydrogeologic services and look forward to our continued relationship. Should you have any questions or if you would like to discuss this report further, please contact us at your convenience.

Sincerely,

PEERLESS-MIDWEST, INC.

Bob Masters, M.S. - Project Manager/Hydrogeologist

FIGURES



T:\Proj2\Union Twp\OW 23A APT Analysis\gis\Fig1 Sitemap



<u>Attachment A</u>

Well Logs

MICHIGAN DEPARTMENT	OFI	ENVIRONMENT,	GREAT	LAKES,	AND ENERGY
DRINKING WATER	ANI	ID ENVIRONMENT	TAL HEA	I TH DI	VISION

EGLE

TAX NUMBER

WATER WELL AND PUMP RECORD Completion is required under authority of Part 127 of 1978 PA 368, as amended. PERMIT NUMBER

Failure to comply	is a misdemeanor.		
LATITUDE 43,5668 LONGITUDE 84,7695 CO	DUNTY ISabella TOWNSHIP	laion	
DISTANCE & DIRECTION WELL STREET ADDRESS, CITY/ZIP FROM ROAD INTERSECTION	WSSN SOURCE ID/ SECTION WELL NO. 14	TOWN NO. R	ANGE NO.
5 of Deerfield	WELL OWNER NAME Union Tu		1
W of 5. Mission	ADDRESS 2010 S.C.	ncoly	
	Owner Address Same As Well Address?		
DRILLING Rotary Cable Tool Hollow Rod METHOD Jetted Auger/Bored Other	PUMP Det Installed Pump Instal	Second Color	
WELL WELL USE Household Type I Public	Manufacturer		
WELL USE Household Type I Public DEPTH 158 Heat Pump-Supply Irrigation Type II Public	Pump Type Submersible Jet Model Number HP	Other Volts	
Bar Pump-Seturn Industrial Type III Public		Drawdown Seal	
ft. Other Test Well	Length of Drop Pipeft. Diameter of		
DATE COMPLETED WELL TYPE New Replacement	PRESSURE TANK TNot Installed	Buried	
07 1 23 Dry Hole Boring (Uncased) Deepening	Type Diaphragm/Bladder	Galvanized	
CASING Type Z Plastic Steel-Black Steel-Galvanized	Manufacturer I	Nodel	
☐ Other JgintGlued ☐ 9gine	Total Tank Capacity gal.	ssure Relief Valve	Installed
DiameterGluedGluedGluedGluedGluedGluedGluedGluedGluedSDR	Formation Description	Thickness of Stratum	Depth to Bottom of Stratum
Height Above Gradeft. Fittings Drive Shoe Shale Packer	boun day	10	10
in. toft. depth STATIC WATER LEVEL Flowing Flow Rate Before Control	brown clay gray daug gray Sand gray Sand gray clay gray Sand + gravel	80	90
ft. Below GradeG.P.M.	0.0		110
WELL YIELD TEST Pumping Level 158 ft. after hrs. pumping at 300 G.P.M. Output Railer Reinger Reinger Test Pump	gray Sand	20	110
Li All Li Pallet Li Plunget Li Test Tump	avay day	37	园147
SCREEN Not Installed Image: Filter-Packed Diameter	Gran Sand + quarel	23	160
Slot <u>30</u> Length <u>10</u> ft. From <u>148</u> ft. To <u>(58</u> ft.	graf and		
Slot Length ft. From ft. To ft. INSTALLATION Telescoped			
INSTALLATION Telescoped Attached FITTINGS Neoprene Packer Bremer Check			
BLANK Above ft. Other			
WELL GROUTED Fromft. Toft.			
Bentonite Slurry Bentonite Dry Granular Neat Cement No. of Bags 76			
ADDITIVE Lost Circulation Material			
METHOD Grout pipe outside casing Driven dry grout Grout pipe inside casing Displacement plug			
WELLHEAD COMPLETION Ditless Adapter 212 in. Above Grade	USE SECOND SHEET IF NECESSARY		
Basement Offset Well House NEAREST SOURCE OF POSSIBLE CONTAMINATION	Name Mason Ro	e Subcontra	ctor
Type None Distanceft. Direction		0	
Type Distance ft. Direction	PUMP INSTALLER (If different from drilling machine op	erator.)	
ABANDONED WELL PLUGGED Yes No	Name		
Latitude Longitude	WATER WELL CONTRACTOR'S CERTIFICATION: This well and/or pump installation was performed under	my registration	
Casing Diameter in. Depth ft. PLUGGING MATERIAL		22	27
□ Cement/ Bentonite Slurry □ Concrete Grout □ Bentonite Chips	aprilling		
	Registered Bysiness Name	Registration N	No.
No. of Bags Casing Removed? Yes No		Registration N	10.
	Registered Bysiness Name	Registration N	No.
No. of Bags Casing Removed? Yes No REMARKS drilled for Peerless Midwest	Registered Bysiness Name Address 7300 Millett City/State/Zip Junsing	Registration N	NO.
	Registered Bysiness Name Address 7300 Millett	Registration N	1/23

WELL OWNER COPY

MICHIGAN DEPARTMENT OF ENVIRONMENT, GREAT LAKES, AND ENERGY DRINKING WATER AND ENVIRONMENTAL HEALTH DIVISION

and the second second	-	State of the local division of the local div
C	11	
-	-	

WATER WELL AND PUMP RECORD

Completion is required under authority of Part 127 of 1978 PA 368, as amended

TAK NUMDER	y of Part 127 of 1978 PA 368, as amended.	
LATITUDE	PERMIT NUMBER	
LATITUDE 43.5665 LONGITUDE 84.7695	COUNTY Isabella TOWNSHIP Union	
DISTANCE & DIRECTION WELL STREET ADDRESS CITVIZI	D WSSN SOUDOFINI	
FROM ROAD INTERSECTION	WELL NO	D.
S of Deerfield	IT ITA TW	
	WELL OWNER NAME Claum Twp	
W. of S Mission	ADDRESS Zolo S. Lincoly	
	CITY/ZIP Met Pleasant	
DRILLING Rotary Cable Tool Hollow Rod	Owner Address Same As Well Address? Yes the	
METHOD Jetted Auger/Bored Other	PUMP Installed Pump Installation Only	
WELL WELL USE Household Type I Public	Manufacturer	
DEPTH Heat Pump-Supply Diffication	Pump Type Submersible Jet Other	
300 ft. ☐ Heat Pump-Return ☐ Industrial ☐ Type II Public	Model Number HP Volts	_
Test Well	Pump Capacity G.P.M. Drawdown Seal Installed	
DATE COMPLETED WELL TYPE New Replacement	Length of Drop Pipe ft. Diameter of Drop Pipe in PRESSURE TANK Not Installed Buried	n.
07 11 23 Dry Hole Boring (Uncased) Deepening	Type Diaphragm/Bladder Galvanized	
CASING Type Plastic Steel-Black Steel-Galvanized	Manufacturer Model	
Joint Glued Spline Welded Threaded	Total Tank Capacity gal. Pressure Relief Valve Installed	-
Joint Glued Spline Welded Threaded Diameterin. toft. depth SDR	Formation Description Thickness of Depth to	
in. toft. depthSDR	Stratum Bottom o	0.0
Height Above Gradeft. Fittings Drive Shoe Shale Packer	Stratum	
BOREHOLE Diameter 55/8 in to 300 ft. depth		
STATIC WATER LEVEL IFlowing Flow Rate Before Control	ann years 80 gs	
ft. Below GradeG.P.M.	10	
WELL YIELD TEST	adam Soul 70 112	
Pumping Level ft. after hrs. pumping at G.P.M.		
Air Bailer Plunger Test Pump SCREEN Not Installed Filter-Packed Diameterin.		
MATERIAL Stainless Steel Diantic Other	gony Sand + gravel 23 160	
MATERIAL Stainless Steel Plastic Other Slot Length ft. From ft. To ft.	gony sand + goaver 23 [60	
Slot Length ft. From ft. To ft.	gray day 30 190	
Slot Length ft. From ft. To ft. NSTALLATION Telescoped Attached FITTINGS Neoprene Packer Bremer Check SLANK Above ft Other		
BLANK Above ft. Other	gray clay + strips of sand 20 218	
VELL GROUTED Error 1 4 - 100	anna day 90 300	
Bentonite Slurry Bentonite Dry Granular Neat Cement	grag cro	-
Neat Cement with Bentonite Concrete No. of Bags S ADDITIVE Lost Circulation Material Accelerator Retarder		
Accelerator Retarder METHOD Grout pipe outside casing Driven dry grout Grout pipe inside casing Displacement plug		
Grout pipe inside casing Displacement plug		-
VELLHEAD COMPLETION Pitless Adapter 12 in. Above Grade Basement Offset Well House	USE SECOND SHEET IF NECESSARY	
IEAREST SOURCE OF POSSIBLE CONTAMINATION	Name Mason Kosenberry	
ype Distance ft. Direction		
ype Distance ft. Direction	PUMP INSTALLER (If different from drilling machine operator.) Name	
BANDONED WELL PLUGGED		
asing Diameter in. Depth ft	WATER WELL CONTRACTOR'S CERTIFICATION: This well and/or pump installation was performed under my registration.	
LUGGING MATERIAL Veat Cement Bentonite Slurry	Be Well for long 2227	
Cement/ Bentonite Slurry Concrete Grout Bentonite Chips	Registered Business Name / Registration No.	
lo. of Bags Casing Bernoved?Yes No	Address 7300 Millett Aug	
EMARKS drilled for Peerless Midwest	Çity/State/Zip dan song	
est boring for samples, Grouted S	Shuti Alken 7/11/23	
KENDON VELOWNER HE WINDSTAlled	Signature of Registered Contractor Date	

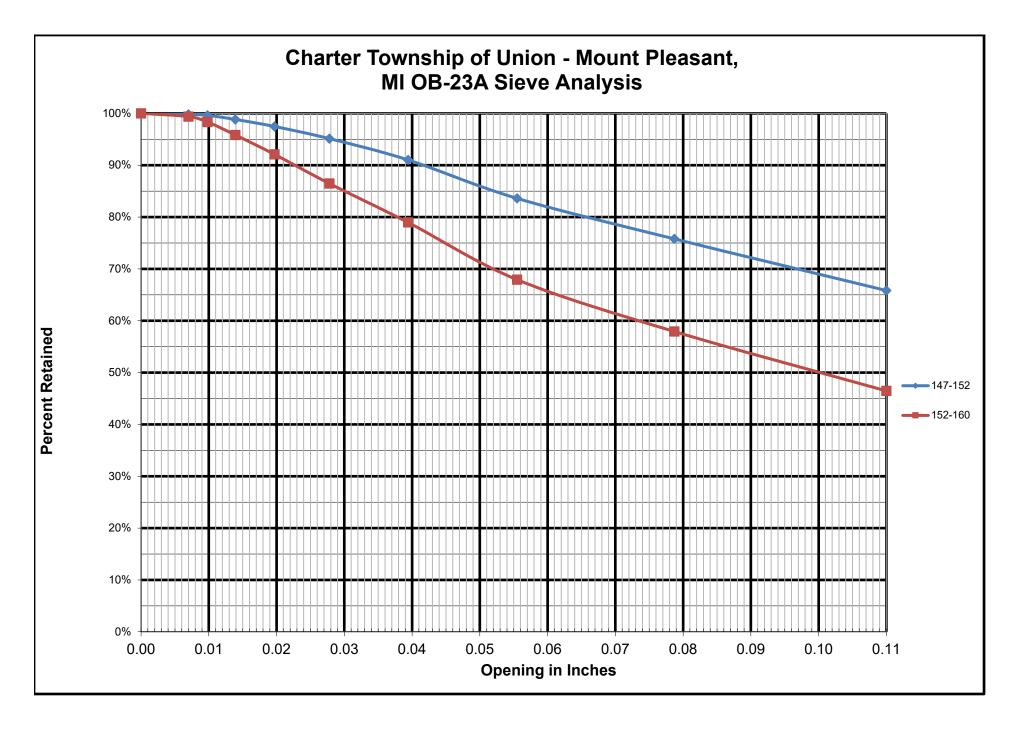
EGLE Environmental Assistance Center Phone: 800-662-9278

MELL OWNER CORV

Michigar093v/EGLE EQP2017 (Rev. 10/2021)

Attachment B

Drawdown Graph, Field Data Sheets, and Condensed Transducer Data Sheets



Location	Customer		Job #		
Well ID	Tare Weight		Date		
interval					
start weight					
0.110					
0.0937					
0.0787					
0.0661					
0.0555					
0.0469					
0.0394					
0.0331					
0.0278					
0.0234					
0.0197					
0.0165					
0.0139					
0.0117					
0.0098					
0.0083					
0.007					
0.0059					
0.0049					
0.0041					
0.0035					
0.0029					
0.0023					
bottom pan					
interval	л г 	1 1			
start weight	┥┝───┼───				
0.110	4				
0.0937	┥┝───┼───				
0.0787	1				
0.0661	┥┝───┼───				
0.0555	1				
0.0469	1				
0.0394	┥┝───┼───				
0.0331	1				
0.0278	┥┝───┼───	+			
0.0234	1	+			
0.0197	┥┝───┼───	+			
0.0165	┥┝───┼───	+			
0.0139	1	+			
0.0139	┥┝───┼───				
0.0098	┥┝───┼───				
0.0083	┥┟───┼───	+		1	
0.007	┥┝───┼───	+			
0.0059	┥┝───┼───	+			
0.0049	┥┝───┼───	+			
0.0041	┥┝───┼───				
0.0035	┥┝───┼───	+			
0.0029	┥┝───┼───	+			
0.0023	┥┝───┼───	+			
	┥┝───┼───				
bottom pan					096

PEERLESS-MIDWEST, INC. Charter Township of Union - Mount Pleasant, MI OB-23A 147-152 ft

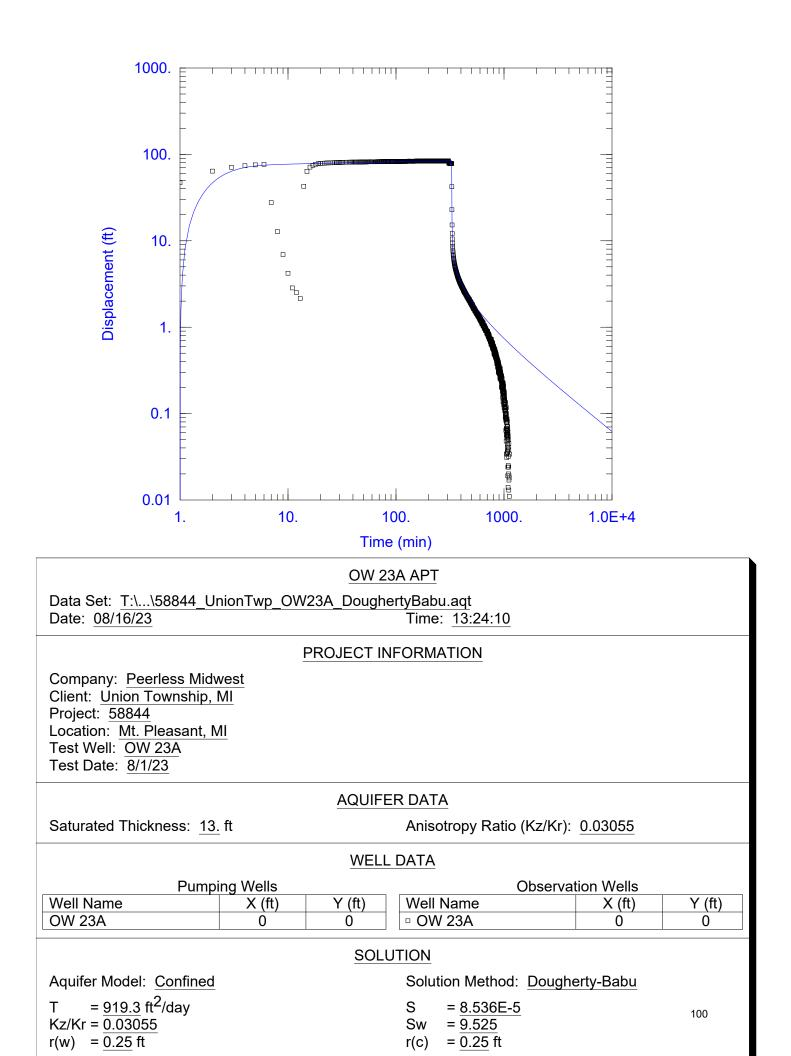
	Inches Opening	mm Opening	bg _{Weight} Retained (g)	ACC Weight Retained	ACC % Retained
	0.11		337	337	65.8%
	0.0787		51	388	75.8%
	0.0555		40	428	83.6%
	0.0394		38	466	91.0%
	0.0278		21	487	95.1%
	0.0197		12	499	97.5%
	0.0139		7	506	98.8%
	0.0098		4	510	99.6%
	0.007		1	511	99.8%
	0		1	512	100.0%
Weight of sample =	512	grams			

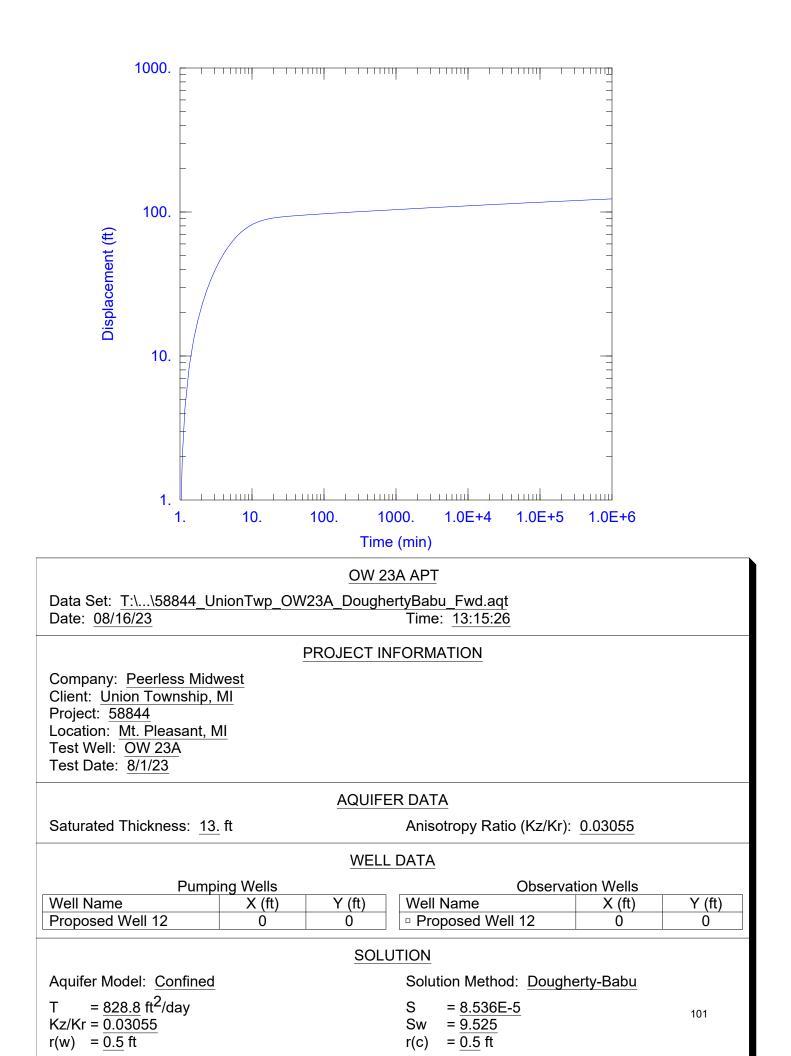
PEERLESS-MIDWEST, INC. Charter Township of Union - Mount Pleasant, MI OB-23A 152-160 ft

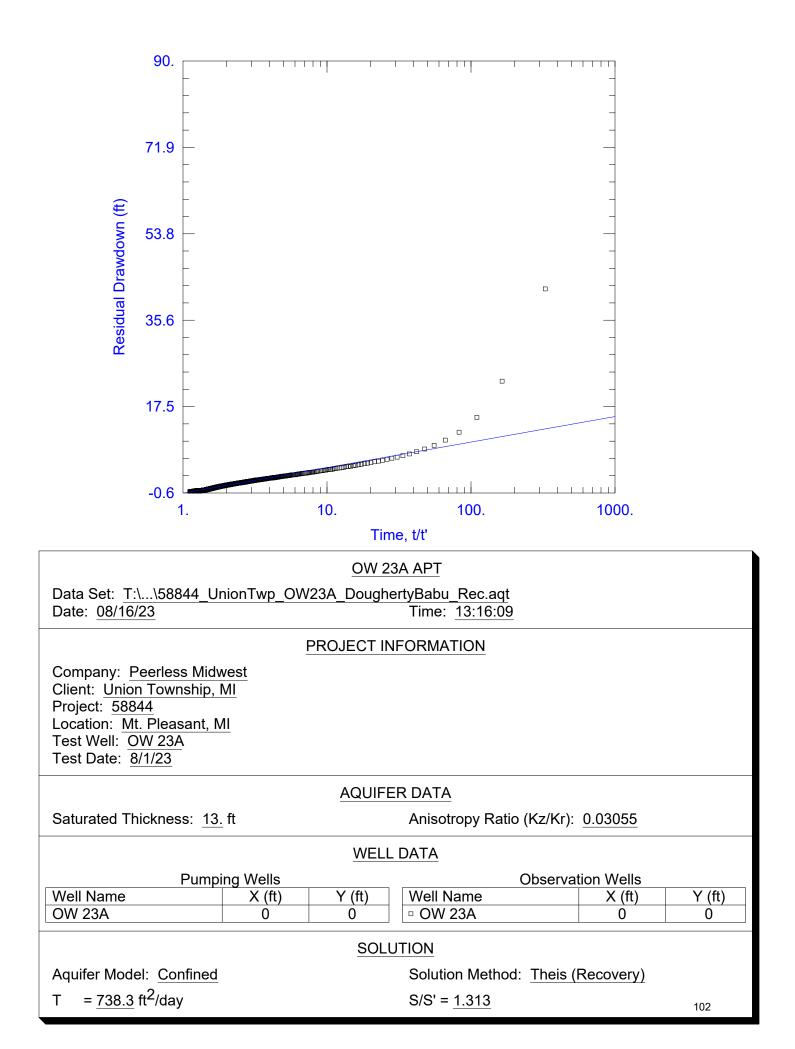
	Inches Opening	mm Opening	bg _{Weight} Retained (g)	ACC Weight Retained	ACC % Retained
	0.11		223	223	46.5%
	0.0787		55	278	57.9%
	0.0555		48	326	67.9%
	0.0394		53	379	79.0%
	0.0278		36	415	86.5%
	0.0197		27	442	92.1%
	0.0139		18	460	95.8%
	0.0098		12	472	98.3%
	0.007		5	477	99.4%
	0		3	480	100.0%
Weight of sample =	480	grams			

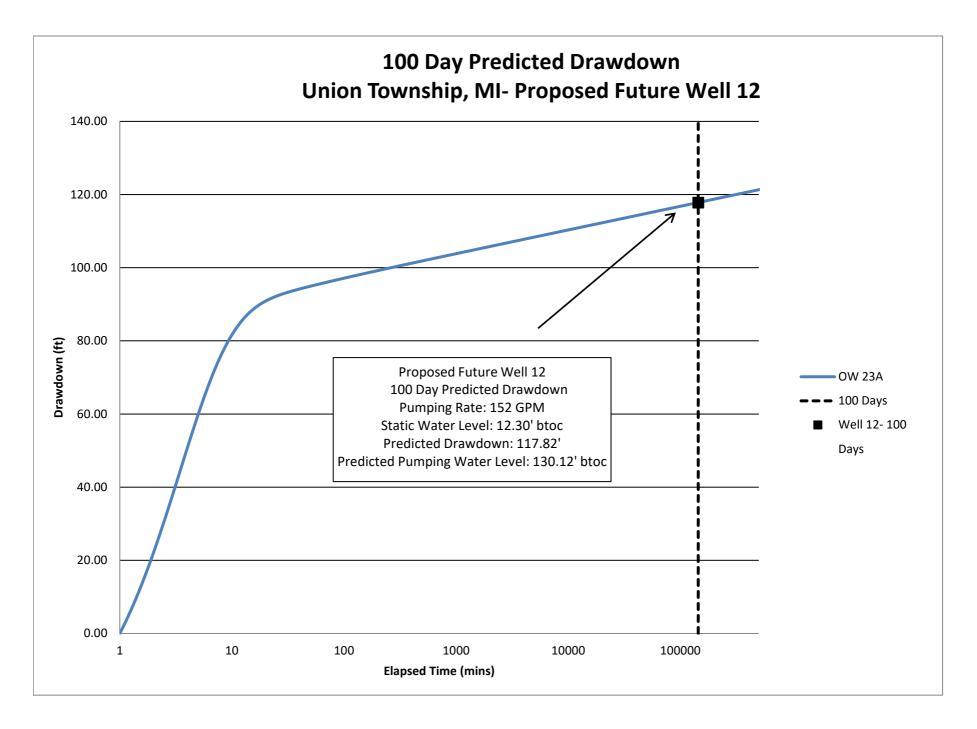
Attachment C

Aqtesolv Analysis Graphs









Attachment D

Forward Solution Graphs

Attachment E

Groundwater Quality Table Groundwater Quality Lab Reports Trace Analytical Laboratories, Inc. 2241 Black Creek Road Muskegon, MI 49444-2673



231-773-5998 Phone 888-979-4469 Fax www.trace-labs.com

September 05, 2023

Katelynn Shail Peerless Midwest Inc. 55860 Russell Industrial Parkway Mishawaka, IN 46545

Phone: (574) 252-4142 Fax: * RE: Trace Project 23H0087 Client Project Union Charter Twp.

Enclosed are your analytical results. The results of this report relate only to the samples listed in the body of this report.

All reports were examined through Trace's validation process to ensure that requirements for quality and completeness were satisfied. All reported analytical results were obtained in accordance with the methods referenced on the reports. Every practical effort was made to meet the reporting limit specifications for this work, however, some results may have raised reporting limits to correct for percent solids.

For clients that require NELAP Accreditation, Trace certifies that these test results meet all requirements of the NELAP Standard, except for those analytes with a "N" notation. These analytes have not been evaluated by NELAP at Trace's discretion and will not be reported unless requested by client.

If you have questions concerning this report, please contact me at 231.773.5998 or by email at dhilleary@trace-labs.com.

Sincerely,

Dia Hillar

Drew Hilleary Project Manager Enclosures

STATE OF MICHIGAN LABORATORY ID: 8001

The Reg level for all analytes with the exception of Lead and Copper is the MCL, for Lead and Copper it is the AL. This report shall not be reproduced, except in full, without the written consent of Trace Analytical Laboratories, Inc. Trace Analytical Laboratories, Inc. 2241 Black Creek Road Muskegon, MI 49444-2673



231-773-5998 Phone 888-979-4469 Fax www.trace-labs.com

SAMPLE SUMMARY

Trace Project ID: Client Project ID:	23H0087 Union Charter Twp.				
Trace ID	Sample ID	Matrix	Collected By	Date Collected	Date Received
23H0087-01	OW23A	Drinking Water	PV	08/01/23 15:15	08/02/23 09:30

CERTIFICATE OF ANALYSIS

STATE OF MICHIGAN LABORATORY ID: 8001

The Reg level for all analytes with the exception of Lead and Copper is the MCL, for Lead and Copper it is the AL.

This report shall not be reproduced, except in full, without the written consent of Trace Analytical Laboratories, Inc.

Trace Analytical Laboratories, Inc. 2241 Black Creek Road Muskegon, MI 49444-2673



231-773-5998 Phone 888-979-4469 Fax www.trace-labs.com

AN EXPLANATION OF TERMS AND SYMBOLS WHICH MAY OCCUR IN THIS REPORT

DEFINITIONS

MS	Matrix Spike
RPD	Relative Percent Difference
DUP	Matrix Duplicate
RDL	Reporting Detection Limit
MCL/AL	Maximum Contamination Limits / Action Levels as set by the Federal Safe Drinking Water Act
Not Detected	Indicates that the compound was not detected at the RDL
TNTC	Too Numerous To Count
	•

Results that are reported in **bold** or **red** have equalled or exceeded the MCL/AL.

DATA QUALIFIERS

Temperature	Note SITE : The analysis was performed on site at the time of sampling.
Analysis: SM 4500 S2D-11	
Sulfide	Note 229 : The MS and MSD recoveries were out of control. The RPD between the MS and MSD was also out of control. The result for this analyte, in the non-spiked version of the sample, must be considered estimated.
Sulfide	Note 404 : The reporting limit was raised due to a dilution required because of matrix interference.
Analysis: SM 4500-H+ B-11	
рН	Note pH : The pH was analyzed at 10:23
Frace ID: T139476-DUP1	
Analysis: SM 4500-H+ B-11	
рН	Note pHa : The pH was analyzed at 10:24
Trace ID: T139675-MSD1	
Analysis: SM 4500 S2D-11	

CERTIFICATE OF ANALYSIS

STATE OF MICHIGAN LABORATORY ID: 8001

The Reg level for all analytes with the exception of Lead and Copper is the MCL, for Lead and Copper it is the AL.

This report shall not be reproduced, except in full, without the written consent of Trace Analytical Laboratories, Inc.



231-773-5998 Phone 888-979-4469 Fax www.trace-labs.com

Sulfide

Note 229 : The MS and MSD recoveries were out of control. The RPD between the MS and MSD was also out of control. The result for this analyte, in the non-spiked version of the sample, must be considered estimated.

CERTIFICATE OF ANALYSIS

STATE OF MICHIGAN LABORATORY ID: 8001

The Reg level for all analytes with the exception of Lead and Copper is the MCL, for Lead and Copper it is the AL.



231-773-5998 Phone 888-979-4469 Fax www.trace-labs.com

ANALYTICAL RESULTS

Sample Location: Union Charter Twp.

Trace ID:23H0087-01Sample Point Description:CT23A			e Collected: e Received:	08/01/23 15 08/02/23 09					
PARAMETERS	RESULTS	RDL	UNITS	PREPARED	BY	ANALYZED	BY	NOTES	MCL
METALS, TOTAL									
Analysis Method: EPA 200.7 Rev. 4.4 Batch: T139726									
Calcium	72	1.0	mg/L	8/8/23 9:49	ckd	8/8/23 19:51	ckd	Ν	No MCL
Iron	* 0.83	0.10	mg/L	8/8/23 9:49	ckd	8/8/23 19:51	ckd	N	0.30
Magnesium	27	1.0	mg/L	8/8/23 9:49	ckd	8/8/23 19:51	ckd	Ν	No MCL
Sodium	16	1.0	mg/L	8/8/23 9:49	ckd	8/8/23 19:51	ckd	Ν	No MCL
Analysis Method: EPA 200.8 Rev. 5.4 Batch: T139776									
Antimony	Not Detected	0.0020	mg/L	8/9/23 8:36	acs	8/9/23 14:34	acs	Ν	0.0060
Arsenic	Not Detected	0.0010	mg/L	8/9/23 8:36	acs	8/9/23 14:34	acs	Ν	0.010
Barium	0.052	0.0050	mg/L	8/9/23 8:36	acs	8/9/23 14:34	acs	Ν	2.0
Beryllium	Not Detected	0.0010	mg/L	8/9/23 8:36	acs	8/9/23 14:34	acs	Ν	0.0040
Cadmium	Not Detected	0.0020	mg/L	8/9/23 8:36	acs	8/9/23 14:34	acs	Ν	0.0050
Chromium	Not Detected	0.010	mg/L	8/9/23 8:36	acs	8/9/23 14:34	acs	Ν	0.10
Copper	Not Detected	0.025	mg/L	8/9/23 8:36	acs	8/9/23 14:34	acs	Ν	1.3
Lead	Not Detected	0.0010	mg/L	8/9/23 8:36	acs	8/9/23 14:34	acs	Ν	0.015
Manganese	0.035	0.020	mg/L	8/9/23 8:36	acs	8/9/23 14:34	acs	Ν	0.050
Nickel	Not Detected	0.010	mg/L	8/9/23 8:36	acs	8/9/23 14:34	acs	Ν	No MCL
Selenium	Not Detected	0.0020	mg/L	8/9/23 8:36	acs	8/9/23 14:34	acs	Ν	0.050
Thallium	Not Detected	0.00050	mg/L	8/9/23 8:36	acs	8/9/23 14:34	acs	Ν	0.0020
Zinc	0.011	0.010	mg/L	8/9/23 8:36	acs	8/9/23 14:34	acs	Ν	5.0
Analysis Method: EPA 245.1 Rev. 3.0 Batch: T139664									
Mercury	Not Detected	0.00020	mg/L	8/8/23 11:00	fs	8/8/23 14:55	ckd	Ν	0.0020
METALS, TOTAL									
Analysis Method: SM 2340 B-11 Batch: [CALC]									
Hardness as CaCO3	290	2.5	mg/L	8/8/23 9:49		8/8/23 19:51	ckd	Ν	No MCL

CERTIFICATE OF ANALYSIS

STATE OF MICHIGAN LABORATORY ID: 8001

The Reg level for all analytes with the exception of Lead and Copper is the MCL, for Lead and Copper it is the AL.



231-773-5998 Phone 888-979-4469 Fax www.trace-labs.com

ANALYTICAL RESULTS

Sample Location: Union Charter Twp. Trace ID: 23H0087-01 Date Collected: 08/01/23 15:15 Sample Point Description: Date Received: 08/02/23 09:30 CT23A PARAMETERS RESULTS ΒY ANALYZED RDL UNITS PREPARED ΒY NOTES MCL

METALS, TOTAL

CERTIFICATE OF ANALYSIS

STATE OF MICHIGAN LABORATORY ID: 8001

The Reg level for all analytes with the exception of Lead and Copper is the MCL, for Lead and Copper it is the AL.



231-773-5998 Phone 888-979-4469 Fax www.trace-labs.com

ANALYTICAL RESULTS

Sample Location: Union Charter Twp.

Trace ID: 23H0087-01 Sample Point Description: CT23/	4		e Collected: e Received:	08/01/23 15 08/02/23 09					
PARAMETERS	RESULTS	RDL	UNITS	PREPARED	BY	ANALYZED	BY	NOTES	MCL
VOLATILE ORGANIC COMPOUN	IDS BY GC-MS								
Analysis Method: EPA 524.2 Batch: T139486									
Dichlorodifluoromethane	Not Detected	0.50	ug/L	8/3/23 8:00	kl	8/3/23 12:59	kl	Ν	No MCL
Chloromethane	Not Detected	0.50	ug/L	8/3/23 8:00	kl	8/3/23 12:59	kl	Ν	No MCL
Vinyl chloride	Not Detected	0.50	ug/L	8/3/23 8:00	kl	8/3/23 12:59	kl	Ν	2.0
Bromomethane	Not Detected	0.50	ug/L	8/3/23 8:00	kl	8/3/23 12:59	kl	Ν	No MCL
Chloroethane	Not Detected	0.50	ug/L	8/3/23 8:00	kl	8/3/23 12:59	kl	Ν	No MCL
Trichlorofluoromethane	Not Detected	0.50	ug/L	8/3/23 8:00	kl	8/3/23 12:59	kl	Ν	No MCL
1,1-Dichloroethene	Not Detected	0.50	ug/L	8/3/23 8:00	kl	8/3/23 12:59	kl	Ν	7.0
Methyl-tert-butyl ether	Not Detected	1.0	ug/L	8/3/23 8:00	kl	8/3/23 12:59	kl	Ν	No MCL
Methylene chloride	Not Detected	0.50	ug/L	8/3/23 8:00	kl	8/3/23 12:59	kl	Ν	5.0
trans-1,2-Dichloroethene	Not Detected	0.50	ug/L	8/3/23 8:00	kl	8/3/23 12:59	kl	Ν	100
1,1-Dichloroethane	Not Detected	0.50	ug/L	8/3/23 8:00	kl	8/3/23 12:59	kl	Ν	No MCL
2-Butanone	Not Detected	1.0	ug/L	8/3/23 8:00	kl	8/3/23 12:59	kl	Ν	No MCL
cis-1,2-Dichloroethene	Not Detected	0.50	ug/L	8/3/23 8:00	kl	8/3/23 12:59	kl	Ν	70
2,2-Dichloropropane	Not Detected	0.50	ug/L	8/3/23 8:00	kl	8/3/23 12:59	kl	Ν	No MCL
Bromochloromethane	Not Detected	0.50	ug/L	8/3/23 8:00	kl	8/3/23 12:59	kl	Ν	No MCL
Tetrahydrofuran	Not Detected	5.0	ug/L	8/3/23 8:00	kl	8/3/23 12:59	kl	Ν	No MCL
Chloroform	Not Detected	0.50	ug/L	8/3/23 8:00	kl	8/3/23 12:59	kl	Ν	80
1,1,1-Trichloroethane	Not Detected	0.50	ug/L	8/3/23 8:00	kl	8/3/23 12:59	kl	Ν	200
1,1-Dichloropropene	Not Detected	0.50	ug/L	8/3/23 8:00	kl	8/3/23 12:59	kl	Ν	No MCL
Carbon tetrachloride	Not Detected	0.50	ug/L	8/3/23 8:00	kl	8/3/23 12:59	kl	Ν	5.0
Benzene	Not Detected	0.50	ug/L	8/3/23 8:00	kl	8/3/23 12:59	kl	Ν	5.0
1,2-Dichloroethane	Not Detected	0.50	ug/L	8/3/23 8:00	kl	8/3/23 12:59	kl	Ν	5.0
Trichloroethene	Not Detected	0.50	ug/L	8/3/23 8:00	kl	8/3/23 12:59	kl	Ν	5.0
1,2-Dichloropropane	Not Detected	0.50	ug/L	8/3/23 8:00	kl	8/3/23 12:59	kl	Ν	5.0
Dibromomethane	Not Detected	0.50	ug/L	8/3/23 8:00	kl	8/3/23 12:59	kl	Ν	No MCL
Bromodichloromethane	Not Detected	0.50	ug/L	8/3/23 8:00	kl	8/3/23 12:59	kl	Ν	80
cis-1,3-Dichloropropene	Not Detected	0.50	ug/L	8/3/23 8:00	kl	8/3/23 12:59	kl	Ν	No MCL
4-Methyl-2-pentanone	Not Detected	1.0	ug/L	8/3/23 8:00	kl	8/3/23 12:59	kl	Ν	No MCL
Toluene	Not Detected	0.50	ug/L	8/3/23 8:00	kl	8/3/23 12:59	kl	Ν	1000

CERTIFICATE OF ANALYSIS

STATE OF MICHIGAN LABORATORY ID: 8001

The Reg level for all analytes with the exception of Lead and Copper is the MCL, for Lead and Copper it is the AL.



231-773-5998 Phone 888-979-4469 Fax www.trace-labs.com

ANALYTICAL RESULTS

Sample Location: Union Charter Twp.

Trace ID: 23H0087-01 Sample Point Description:	CT23A		e Collected: e Received:	08/01/23 15 08/02/23 09					
PARAMETERS	RESULTS	RDL	UNITS	PREPARED	BY	ANALYZED	BY	NOTES	MCL
VOLATILE ORGANIC COM	POUNDS BY GC-MS								
trans-1,3-Dichloropropene	Not Detected	0.50	ug/L	8/3/23 8:00	kl	8/3/23 12:59	kl	Ν	No MCL
1,1,2-Trichloroethane	Not Detected	0.50	ug/L	8/3/23 8:00	kl	8/3/23 12:59	kl	Ν	5.0
1,3-Dichloropropane	Not Detected	0.50	ug/L	8/3/23 8:00	kl	8/3/23 12:59	kl	Ν	No MCL
Tetrachloroethene	Not Detected	0.50	ug/L	8/3/23 8:00	kl	8/3/23 12:59	kl	Ν	5.0
Dibromochloromethane	Not Detected	0.50	ug/L	8/3/23 8:00	kl	8/3/23 12:59	kl	Ν	80
1,2-Dibromoethane (EDB)	Not Detected	0.50	ug/L	8/3/23 8:00	kl	8/3/23 12:59	kl	Ν	No MCL
Chlorobenzene	Not Detected	0.50	ug/L	8/3/23 8:00	kl	8/3/23 12:59	kl	Ν	100
1,1,1,2-Tetrachloroethane	Not Detected	0.50	ug/L	8/3/23 8:00	kl	8/3/23 12:59	kl	Ν	No MCL
Ethylbenzene	Not Detected	0.50	ug/L	8/3/23 8:00	kl	8/3/23 12:59	kl	Ν	700
m,p-Xylene	Not Detected	1.0	ug/L	8/3/23 8:00	kl	8/3/23 12:59	kl	Ν	10000
o-Xylene	Not Detected	0.50	ug/L	8/3/23 8:00	kl	8/3/23 12:59	kl	Ν	10000
Xylenes, total	Not Detected	1.5	ug/L	8/3/23 8:00	kl	8/3/23 12:59	kl	Ν	10000
Styrene	Not Detected	0.50	ug/L	8/3/23 8:00	kl	8/3/23 12:59	kl	Ν	100
Bromoform	Not Detected	0.50	ug/L	8/3/23 8:00	kl	8/3/23 12:59	kl	Ν	80
lsopropylbenzene	Not Detected	0.50	ug/L	8/3/23 8:00	kl	8/3/23 12:59	kl	Ν	No MCL
1,1,2,2-Tetrachloroethane	Not Detected	0.50	ug/L	8/3/23 8:00	kl	8/3/23 12:59	kl	Ν	No MCL
1,2,3-Trichloropropane	Not Detected	0.50	ug/L	8/3/23 8:00	kl	8/3/23 12:59	kl	Ν	No MCL
Bromobenzene	Not Detected	0.50	ug/L	8/3/23 8:00	kl	8/3/23 12:59	kl	Ν	No MCL
n-Propylbenzene	Not Detected	0.50	ug/L	8/3/23 8:00	kl	8/3/23 12:59	kl	Ν	No MCL
2-Chlorotoluene	Not Detected	0.50	ug/L	8/3/23 8:00	kl	8/3/23 12:59	kl	Ν	No MCL
1,3,5-Trimethylbenzene	Not Detected	0.50	ug/L	8/3/23 8:00	kl	8/3/23 12:59	kl	Ν	No MCL
4-Chlorotoluene	Not Detected	0.50	ug/L	8/3/23 8:00	kl	8/3/23 12:59	kl	Ν	No MCL
t-Butyl Benzene	Not Detected	0.50	ug/L	8/3/23 8:00	kl	8/3/23 12:59	kl	Ν	No MCL
1,2,4-Trimethylbenzene	Not Detected	0.50	ug/L	8/3/23 8:00	kl	8/3/23 12:59	kl	Ν	No MCL
sec-Butylbenzene	Not Detected	0.50	ug/L	8/3/23 8:00	kl	8/3/23 12:59	kl	Ν	No MCL
p-Isopropyltoluene	Not Detected	0.50	ug/L	8/3/23 8:00	kl	8/3/23 12:59	kl	Ν	No MCL
1,3-Dichlorobenzene	Not Detected	0.50	ug/L	8/3/23 8:00	kl	8/3/23 12:59	kl	Ν	No MCL
1,4-Dichlorobenzene	Not Detected	0.50	ug/L	8/3/23 8:00	kl	8/3/23 12:59	kl	Ν	75
n-Butylbenzene	Not Detected	0.50	ug/L	8/3/23 8:00	kl	8/3/23 12:59	kl	Ν	No MCL
1,2,3-Trimethylbenzene	Not Detected	0.50	ug/L	8/3/23 8:00	kl	8/3/23 12:59	kl	Ν	No MCL

CERTIFICATE OF ANALYSIS

STATE OF MICHIGAN LABORATORY ID: 8001

The Reg level for all analytes with the exception of Lead and Copper is the MCL, for Lead and Copper it is the AL.



231-773-5998 Phone 888-979-4469 Fax www.trace-labs.com

ANALYTICAL RESULTS

Sample Location: Union Charter Twp.

Trace ID: 23H0087-01 Sample Point Description: CT23A		Date Collected: Date Received:	08/01/23 15:15 08/02/23 09:30				
PARAMETERS	RESULTS	RDL UNITS	PREPARED BY	ANALYZED	BY	NOTES	MCL
VOLATILE ORGANIC COMPOUNDS	BY GC-MS						
1,2-Dichlorobenzene	Not Detected	0.50 ug/L	8/3/23 8:00 kl	8/3/23 12:59	kl	Ν	600
1,2-Dibromo-3-chloropropane	Not Detected	1.0 ug/L	8/3/23 8:00 kl	8/3/23 12:59	kl	Ν	No MCL
Hexachloroethane	Not Detected	0.50 ug/L	8/3/23 8:00 kl	8/3/23 12:59	kl	Ν	No MCL
1,2,4-Trichlorobenzene	Not Detected	0.50 ug/L	8/3/23 8:00 kl	8/3/23 12:59	kl	Ν	70
Hexachlorobutadiene	Not Detected	0.50 ug/L	8/3/23 8:00 kl	8/3/23 12:59	kl	Ν	No MCL
Naphthalene	Not Detected	0.50 ug/L	8/3/23 8:00 kl	8/3/23 12:59	kl	Ν	No MCL
1,2,3-Trichlorobenzene	Not Detected	0.50 ug/L	8/3/23 8:00 kl	8/3/23 12:59	kl	Ν	No MCL
Surrogates:							
4-Bromofluorobenzene	114 %	46-147	8/3/23 8:00 kl	8/3/23 12:59	kl	Ν	
1,2-Dichlorobenzene-d4	116 %	52-135	8/3/23 8:00 kl	8/3/23 12:59	kl	Ν	

CERTIFICATE OF ANALYSIS

STATE OF MICHIGAN LABORATORY ID: 8001

The Reg level for all analytes with the exception of Lead and Copper is the MCL, for Lead and Copper it is the AL.



231-773-5998 Phone 888-979-4469 Fax www.trace-labs.com

ANALYTICAL RESULTS

Sample Location: Union Charter Twp.

Trace ID: 23H0087-01 Sample Point Description: CT23A			e Collected: e Received:	08/01/23 15 08/02/23 09					
PARAMETERS	RESULTS	RDL	UNITS	PREPARED	BY	ANALYZED	BY	NOTES	MCL
WET CHEMISTRY									
Analysis Method: EPA 120.1 Batch: T139519									
Specific Conductance (EC) (µmho/cm at 25.0 C)	600	1.0	umhos/cm	8/3/23 13:14	lc	8/3/23 14:22	lc	Ν	No MCL
Analysis Method: EPA 170.1 Batch: T139491									
Temperature	10.2		°C	8/3/23 9:05	dh	8/3/23 9:06	dh	SITE, N	No MCL
Analysis Method: EPA 300.0 Rev. 2.1 Batch: T139402									
Fluoride	0.53	0.15	mg/L	8/1/23 17:46	jh	8/2/23 13:19	jh	Ν	4.0
Chloride	1.0	1.0	mg/L	8/1/23 17:46	jh	8/2/23 13:19	jh	Ν	250
Nitrate as N	Not Detected	0.10	mg/L	8/1/23 17:46	jh	8/2/23 13:19	jh	Ν	10
Nitrite as N	Not Detected	0.10	mg/L	8/1/23 17:46	jh	8/2/23 13:19	jh	Ν	1.0
Sulfate as SO4	22	3.0	mg/L	8/1/23 17:46	jh	8/2/23 13:19	jh	Ν	250
Analysis Method: EPA 350.1 Rev. 2.0 Batch: T139756									
Ammonia as N	0.35	0.010	mg/L	8/8/23 10:30	jlh	8/8/23 11:58	jlh	Ν	No MCL
Analysis Method: EPA OIA 1677 Batch: T139562									
Cyanide (Free)	Not Detected	0.0050	mg/L	8/4/23 11:07	mr	8/4/23 13:07	mr	Ν	0.20
Analysis Method: SM 2320 B-11 Batch: T139719									
Bicarbonate Alkalinity as CaCO3 at pH 4.5	300	10	mg/L	8/8/23 11:09	aeo	8/8/23 15:13	aeo	Ν	No MCL
Total Alkalinity as CaCO3 at pH 4.5	300	10	mg/L	8/8/23 11:09	aeo	8/8/23 15:13	aeo	Ν	No MCL
Analysis Method: SM 2540 C-15 Batch: T139628									
Total Dissolved Solids	360	20	mg/L	8/7/23 10:06	mr	8/7/23 13:05	mr	N	500

CERTIFICATE OF ANALYSIS

STATE OF MICHIGAN LABORATORY ID: 8001

The Reg level for all analytes with the exception of Lead and Copper is the MCL, for Lead and Copper it is the AL.



231-773-5998 Phone 888-979-4469 Fax www.trace-labs.com

ANALYTICAL RESULTS

Sample Location: Union Charter Twp.

Trace ID: 23H0087-01		Date Collected:	08/01/23 15:15				
Sample Point Description: CT23A		Date Received:	08/02/23 09:30				
PARAMETERS	RESULTS	RDL UNITS	PREPARED BY	ANALYZED	BY	NOTES	MCL
WET CHEMISTRY							
Analysis Method: SM 4500 S2D-11 Batch: T139675							
Sulfide	Not Detected	10 mg/L	8/7/23 14:59 jlh	8/7/23 15:44	jlh	229, 404, N	No MCL
Analysis Method: SM 4500-H+ B-11 Batch: T139476							
рН	7.28	pH Units	8/1/23 15:15 bsv	8/2/23 10:23	nc	рН	No MCL
Analysis Method: SM4500-CO2 B Batch: T140088							
Carbon dioxide	35	0.10 mg/L	8/15/23 11:44 lc	8/15/23 11:45	lc	Ν	No MCL

CERTIFICATE OF ANALYSIS

STATE OF MICHIGAN LABORATORY ID: 8001

The Reg level for all analytes with the exception of Lead and Copper is the MCL, for Lead and Copper it is the AL.



August 16, 2023

Trace Analytical Laboratories, Inc. 2241 Black Creek Road Muskegon, MI 49444-2673

RE: 23H0087

Dear Mr. Jon Mink:

Order No.: 2308381

Guide to Reading Lab Result

Prein&Newhof Laboratory received 1 sample(s) on 8/4/2023 on your behalf. Your test results are provided in your Prein&Newhof Laboratory analytical report. Please carefully review your analytical report, noting the following.

- You can be assured that the sample results meet the Safe Drinking Water Criteria as no analyte tested exceeds the EPA Maximum Contaminant Level unless indicated by an " * " in the "Qual" column.
- You can be assured that all samples were received and analyzed within required holding times unless noted by a "H" in the "Qual" column.
- You can be assured that all quality control data is within laboratory-defined or method-specified acceptance limits unless defined by the addition of an attached Case Narrative document.
- When testing for PFHxS, PFOA, PFOS, MeFOSAA, and EtFOSAA results include both branched and linear isotopes. We extract a Method Blank and analyze it with the preparation batch. Method Blank analytes are within the Reporting Limit (RL).

We use EPA Approved Methods for all regulated parameters. EPA Lab #: MI000014

We are certified by the State of Michigan for Drinking Water Analysis for: Coliform Bacteria, Metals, Cyanide, Minerals, Anions, Volatile Organics, THM's, Haloacetic Acids, and PFAS. Michigan Lab ID#: 0020

To learn more about interpreting your Drinking Water Test Results and reading your Lab Report, follow the link above to view our "Guide to Reading Lab Results". If you have any concerns about your test results or need additional help, please call: 616-364-7600 or email me: sbylsma@preinnewhof.com.

Thank you for trusting Prein&Newhof with your testing needs.

Sincerely,

Strim to gen

Steve Bylsma Laboratory Manager



Analytical Report

(DW) WO#: **2308381** Date Reported: **8/16/2023**

CLIENT: Project:	Trace Analytical La 23H0087	boratories, Inc.		Collection Date Received Date:	8/1/2023 3: 8/4/2023 12	
Lab ID:	2308381-01			Matrix:	DRINKING	G WATER
Client Sample ID:	23H0087-01			Sampled By:	PV	
Location:	25110007 01			Sumplea Dyt	1 1	
Analyses		Result	RL Qua	l Units	MCL	Date Analyzed
	MATER			EPA 537.1		Analysty IS
PFAS, DRINKING	WAIER			EFA 557.1		Analyst: JS
PFBS		< 2.0	2.0	ng/L	420	8/16/2023 7:26:00 AN
PFHxA		< 2.0	2.0	ng/L	400000	8/16/2023 7:26:00 AN
HFPO-DA		< 2.0	2.0	ng/L	370	8/16/2023 7:26:00 AN
PFHxS		< 2.0	2.0	ng/L	51	8/16/2023 7:26:00 AM
PFHpA		< 2.0	2.0	ng/L		8/16/2023 7:26:00 AM
ADONA		< 2.0	2.0	ng/L		8/16/2023 7:26:00 AM
PFOA		< 2.0	2.0	ng/L	8.0	8/16/2023 7:26:00 AM
PFOS		< 2.0	2.0	ng/L	16	8/16/2023 7:26:00 AM
PFNA		< 2.0	2.0	ng/L	6.0	8/16/2023 7:26:00 AM
9CI-PF3ONS		< 2.0	2.0	ng/L		8/16/2023 7:26:00 AM
PFDA		< 2.0	2.0	ng/L		8/16/2023 7:26:00 AM
NMeFOSAA		< 2.0	2.0	ng/L		8/16/2023 7:26:00 AM
NEtFOSAA		< 2.0	2.0	ng/L		8/16/2023 7:26:00 AM
PFUnA		< 2.0	2.0	ng/L		8/16/2023 7:26:00 AM
11CI-PF3OUdS		< 2.0	2.0	ng/L		8/16/2023 7:26:00 AM
PFDoA		< 2.0	2.0	ng/L		8/16/2023 7:26:00 AN
PFTrDA		< 2.0	2.0	ng/L		8/16/2023 7:26:00 AM
PFTA		< 2.0	2.0	ng/L		8/16/2023 7:26:00 AM
Surr: d5-N-EtFOS	SSA	90.6	70 - 130	%Rec		8/16/2023 7:26:00 AM
Surr: M3HFPO-D	A	100	70 - 130	%Rec		8/16/2023 7:26:00 AM
Surr: MPFDA		99.0	70 - 130	%Rec		8/16/2023 7:26:00 AM
Surr: MPFHxA		98.7	70 - 130	%Rec		8/16/2023 7:26:00 AM

Qualifiers:

< Not Detected at the Reporting Limit

MCL Maximum Contaminant Level

RL Reporting Limit

H Holding times for preparation or analysis exceeded

PL Permit Limit

S Spike Recovery outside accepted recovery limits



WO#: 2308381

8/16/2023

Client: Project:	Trace Analy 23H0087	tical Laboratories, Inc.						TestCode:	PFAS-DW		
Sample ID: MB-R2-	-5818	SampType: MBLK	TestCo	de: PFAS-DW	Units: ng/L		Prep Date:	8/4/2023	RunNo: 34	164	
Client ID: PBW		Batch ID: 5818	Test	No: EPA 537.1			Analysis Date:	8/9/2023	SeqNo: 66	9586	
Analyte		Result	PQL	SPK value	SPK Ref Val	%REC	LowLimit H	ighLimit RPD Ref Va	al %RPD	RPDLimit	Qual
PFBS		< 1.8	1.8								
PFHxA		< 1.8	1.8								
HFPO-DA		< 1.8	1.8								
PFHxS		< 1.8	1.8								
PFHpA		< 1.8	1.8								
ADONA		< 1.8	1.8								
PFOA		< 1.8	1.8								
PFOS		< 1.8	1.8								
PFNA		< 1.8	1.8								
9CI-PF3ONS		< 1.8	1.8								
PFDA		< 1.8	1.8								
NMeFOSAA		< 1.8	1.8								
NEtFOSAA		< 1.8	1.8								
PFUnA		< 1.8	1.8								
11CI-PF3OUdS		< 1.8	1.8								
PFDoA		< 1.8	1.8								
PFTrDA		< 1.8	1.8								
PFTA		< 1.8	1.8								
Surr: d5-N-EtFOS	SSA	240		320.0		76.5	70	130			
Surr: M3HFPO-D	A	250		200.0		127	70	130			
Surr: MPFDA		70		80.00		88.1	70	130			
Surr: MPFHxA		75		80.00		93.6	70	130			

Qualifiers:

< Not Detected at the PL Permit Limit

Not Detected at the Reporting Limit

 H
 Holding times for preparation or analysis exceeded

 RL
 Reporting Limit

MCL Maximum Contaminant Level

1

S Spike Recovery outside accepted recovery limits

Original Page 3 of 8



2308381 WO#:

8/16/2023

Client:Trace AnaProject:23H0087	alytical Laboratories, Inc.						Т	estCode:	PFAS-DW		
Sample ID: LCS-MID-5818 A	SampType: LCS-MID	TestCo	de: PFAS-DW	Units: ng/L		Prep Da	te: 8/4/2023	3	RunNo: 34	164	
Client ID: BatchQC	Batch ID: 5818	Test	No: EPA 537.1			Analysis Da	te: 8/9/202	3	SeqNo: 66	9587	
Analyte	Result	PQL	SPK value	SPK Ref Val	%REC	LowLimit	HighLimit	RPD Ref Val	%RPD	RPDLimit	Qual
PFBS	89	1.8	80.00	0	111	70	130				
PFHxA	89	1.8	80.00	0	111	70	130				
HFPO-DA	120	1.8	80.00	0	154	70	130				S
PFHxS	92	1.8	80.00	0	115	70	130				
PFHpA	110	1.8	80.00	0	132	70	130				S
ADONA	92	1.8	80.00	0	115	70	130				
PFOA	91	1.8	80.00	0	113	70	130				
PFOS	92	1.8	80.00	0	115	70	130				
PFNA	90	1.8	80.00	0	112	70	130				
9CI-PF3ONS	93	1.8	80.00	0	116	70	130				
PFDA	86	1.8	80.00	0	108	70	130				
NMeFOSAA	92	1.8	80.00	0	115	70	130				
NEtFOSAA	88	1.8	80.00	0	110	70	130				
PFUnA	83	1.8	80.00	0	104	70	130				
11CI-PF3OUdS	90	1.8	80.00	0	112	70	130				
PFDoA	77	1.8	80.00	0	96.2	70	130				
PFTrDA	65	1.8	80.00	0	80.9	70	130				
PFTA	66	1.8	80.00	0	82.6	70	130				
Surr: d5-N-EtFOSSA	310		320.0		95.4	70	130				
Surr: M3HFPO-DA	260		200.0		129	70	130				
Surr: MPFDA	75		80.00		94.1	70	130				
Surr: MPFHxA	82		80.00		102	70	130				

Qualifiers:

Not Detected at the Reporting Limit < PL Permit Limit

H Holding times for preparation or analysis exceeded RL Reporting Limit

MCL Maximum Contaminant Level

S Spike Recovery outside accepted recovery limits

Original Page 4 of 8



2308381 WO#:

Client:Trace AProject:23H008	Analytical Laboratories, Inc. 37						T	TestCode:	PFAS-DW		
Sample ID: 2308038-04ADU	P SampType: DUP	TestCo	de: PFAS-DW	Units: ng/L		Prep Date	e: 8/4/20 2	23	RunNo: 34	164	
Client ID: BatchQC	Batch ID: 5818	Test	No: EPA 537.1			Analysis Date	e: 8/9/20 2	23	SeqNo: 66	9858	
Analyte	Result	PQL	SPK value	SPK Ref Val	%REC	LowLimit	HighLimit	RPD Ref Val	%RPD	RPDLimit	Qual
PFBS	< 1.6	1.6						0	0	30	
PFHxA	< 1.6	1.6						0	0	30	
HFPO-DA	< 1.6	1.6						0	0	30	
PFHxS	< 1.6	1.6						0	0	30	
PFHpA	< 1.6	1.6						0	0	30	
ADONA	< 1.6	1.6						0	0	30	
PFOA	< 1.6	1.6						0	0	30	
PFOS	< 1.6	1.6						0	0	30	
PFNA	< 1.6	1.6						0	0	30	
9CI-PF3ONS	< 1.6	1.6						0	0	30	
PFDA	< 1.6	1.6						0	0	30	
NMeFOSAA	< 1.6	1.6						0	0	30	
NEtFOSAA	< 1.6	1.6						0	0	30	
PFUnA	< 1.6	1.6						0	0	30	
11CI-PF3OUdS	< 1.6	1.6						0	0	30	
PFDoA	< 1.6	1.6						0	0	30	
PFTrDA	< 1.6	1.6						0	0	30	
PFTA	< 1.6	1.6						0	0	30	
Surr: d5-N-EtFOSSA	260		290.9		88.8	70	130		0	0	
Surr: M3HFPO-DA	160		181.8		89.1	70	130		0	0	
Surr: MPFDA	60		72.73		82.2	70	130		0	0	
Surr: MPFHxA	63		72.73		86.9	70	130		0	0	

Qualifiers:

<

Not Detected at the Reporting Limit

H Holding times for preparation or analysis exceeded

MCL Maximum Contaminant Level

S Spike Recovery outside accepted recovery limits

Original Page 5 of 8

RL Reporting Limit



2308381 WO#:

8/16/2023

	ce Analytical Laboratories, Inc. 10087						T	estCode: F	PFAS-DW		
Sample ID: 2307173-07A	MS SampType: MS-HIGH	TestCo	de: PFAS-DW	Units: ng/L		Prep Da	te: 8/4/202	3	RunNo: 34	164	
Client ID: BatchQC	Batch ID: 5818	Test	No: EPA 537.1			Analysis Da	te: 8/9/202	3	SeqNo: 669	9863	
Analyte	Result	PQL	SPK value	SPK Ref Val	%REC	LowLimit	HighLimit	RPD Ref Val	%RPD	RPDLimit	Qual
PFBS	180	1.6	185.2	0	97.2	70	130				
PFHxA	150	1.6	185.2	0	83.0	70	130				
HFPO-DA	170	1.6	185.2	0	89.7	70	130				
PFHxS	180	1.6	185.2	0	97.1	70	130				
PFHpA	160	1.6	185.2	0	87.7	70	130				
ADONA	170	1.6	185.2	0	89.1	70	130				
PFOA	180	1.6	185.2	0	96.3	70	130				
PFOS	180	1.6	185.2	0	95.2	70	130				
PFNA	160	1.6	185.2	0	86.8	70	130				
9CI-PF3ONS	180	1.6	185.2	0	95.3	70	130				
PFDA	160	1.6	185.2	0	87.8	70	130				
NMeFOSAA	150	1.6	185.2	0	83.5	70	130				
NEtFOSAA	140	1.6	185.2	0	76.6	70	130				
PFUnA	220	1.6	185.2	0	117	70	130				
11CI-PF3OUdS	170	1.6	185.2	0	92.9	70	130				
PFDoA	270	1.6	185.2	0	144	70	130				S
PFTrDA	210	1.6	185.2	0	112	70	130				
PFTA	170	1.6	185.2	0	90.0	70	130				
Surr: d5-N-EtFOSSA	160		296.3		55.6	70	130				S
Surr: M3HFPO-DA	150		185.2		82.4	70	130				
Surr: MPFDA	61		74.07		82.5	70	130				
Surr: MPFHxA	62		74.07		83.8	70	130				

Qualifiers:

<

Not Detected at the Reporting Limit

H Holding times for preparation or analysis exceeded RL Reporting Limit

MCL Maximum Contaminant Level

S Spike Recovery outside accepted recovery limits

Original Page 6 of 8



WO#: 2308381

8/16/2023

Client: Project:	Trace Analytical Laboratories, Inc. 23H0087 TestCode: PFAS-DW											
Sample ID: LCS-hi Client ID: BatchC	•	SampType: LCS-HIGH Batch ID: 5841		de: PFAS-DW No: EPA 537.1			Prep Dat Analysis Dat	te: 8/14/20 te: 8/16/20		RunNo: 34 2 SeqNo: 67 2		
Analyte		Result	PQL	SPK value	SPK Ref Val	%REC	LowLimit	HighLimit	RPD Ref Val	%RPD	RPDLimit	Qual
Surr: d5-N-EtFO	SSA	230		320.0		70.4	70	130				
Surr: M3HFPO-D	A	190		200.0		93.6	70	130				
Surr: MPFDA		77		80.00		96.8	70	130				
Surr: MPFHxA		75		80.00		93.9	70	130				

Qualifiers:

MCL Maximum Contaminant Level

S Spike Recovery outside accepted recovery limits

Original Page 7 of 8

H
 Holding times for preparation or analysis exceeded

 RL
 Reporting Limit



231-773-5998 Phone 888-979-4469 Fax www.trace-labs.com

SUBCONTRACT ORDER

23H0087

SENDING LABORATORY:

Trace Analytical Laboratories, Inc. 2241 Black Creek Road Muskegon, MI 49444 Phone: 231.773.5998

RECEIVING LABORATORY:

Prein and Newhof 3260 Evergreen Drive NE Grand Rapids, MI 49525 Phone :(616) 364-7600

8381-1

Project Manager: Drew Hilleary	Note Our New Email address:	TraceSubOut@trace-labs.com

PO# 23H0087

Sample ID: CT23A 23H0087-01	Matrix: Drinking Water	Sampled: 08/01/23 15:15	TAT: Standard
			Sampled By: PV
Analysis Needed:			

PFAS Drinking Water- EGLE List with Field Blank

MA	8/2/23	APB	814/23	12:40p	92
Released By	Date	Received By		Date'	
					Page 8 of 8
Released By	Date	Received By		Date	C .



Environment Testing

ANALYTICAL REPORT

PREPARED FOR

Attn: Jon Mink Trace Analytical Laboratories 2241 Black Creek Road Muskegon, Michigan 49444 Generated 9/5/2023 10:48:22 AM

JOB DESCRIPTION

23H0087

JOB NUMBER

810-72398-1

EOL.

Eurofins Eaton Analytical South Bend 110 S Hill Street South Bend IN 46617





Eurofins Eaton Analytical South Bend

Job Notes

This report may not be reproduced except in full, and with written approval from the laboratory. The results relate only to the samples tested. For questions please contact the Project Manager at the e-mail address or telephone number listed on this page.

The test results in this report relate only to the samples as received by the laboratory and will meet all requirements of the methodology, with any exceptions noted. This report shall not be reproduced except in full, without the express written approval of the laboratory. All questions should be directed to the Eurofins Eaton Analytical, LLC Project Manager.

Authorization

Ven fulner Generated 9/5/2023 10:48:22 AM

Authorized for release by Karen Fullmer, Project Manager Karen.Fullmer@et.eurofinsus.com (574)233-4777

Table of Contents

Cover Page	1
Table of Contents	3
Definitions/Glossary	4
Case Narrative	5
Detection Summary	6
Client Sample Results	7
Surrogate Summary	9
Tracer Carrier Summary	10
QC Sample Results	11
QC Association Summary	16
Lab Chronicle	18
Certification Summary	19
Method Summary	21
Sample Summary	22
Chain of Custody	23
Receipt Checklists	26

Qualifiers		3
GC/MS Semi V		
Qualifier	Qualifier Description	
*+	LCS and/or LCSD is outside acceptance limits, high biased.	
J	Result is less than the RL but greater than or equal to the MDL and the concentration is an approximate value.	5
GC Semi VOA		
Qualifier	Qualifier Description	
J	Result is less than the RL but greater than or equal to the MDL and the concentration is an approximate value.	
Rad		
Qualifier	Qualifier Description	
U	Result is less than the sample detection limit.	8
Glossary		g
Abbreviation	These commonly used abbreviations may or may not be present in this report.	
¤	Listed under the "D" column to designate that the result is reported on a dry weight basis	
%R	Percent Recovery	
CFL	Contains Free Liquid	
CFU	Colony Forming Unit	
CNF	Contains No Free Liquid	
DER	Duplicate Error Ratio (normalized absolute difference)	
Dil Fac		13
DL DA DE IN	Detection Limit (DoD/DOE)	
DL, RA, RE, IN	Indicates a Dilution, Re-analysis, Re-extraction, or additional Initial metals/anion analysis of the sample	
DLC	Decision Level Concentration (Radiochemistry)	
EDL LOD	Estimated Detection Limit (Dioxin)	
LOQ	Limit of Detection (DoD/DOE) Limit of Quantitation (DoD/DOE)	
MCL	EPA recommended "Maximum Contaminant Level"	
MDA	Minimum Detectable Activity (Radiochemistry)	
MDC	Minimum Detectable Activity (Radiochemistry) Minimum Detectable Concentration (Radiochemistry)	
MDL	Method Detection Limit	
ML	Minimum Level (Dioxin)	
MPN	Most Probable Number	
MQL	Method Quantitation Limit	
NC	Not Calculated	
ND	Not Detected at the reporting limit (or MDL or EDL if shown)	
NEG	Negative / Absent	
POS	Positive / Present	
PQL	Practical Quantitation Limit	
PRES	Presumptive	
QC	Quality Control	
RER	Relative Error Ratio (Radiochemistry)	
RL	Reporting Limit or Requested Limit (Radiochemistry)	
RPD	Relative Percent Difference, a measure of the relative difference between two points	
TEF	Toxicity Equivalent Factor (Dioxin)	
TEQ	Toxicity Equivalent Quotient (Dioxin)	
TNTC	Too Numerous To Count	

Job ID: 810-72398-1

Laboratory: Eurofins Eaton Analytical South Bend

Narrative

Job Narrative 810-72398-1

Receipt

The sample was received on 8/3/2023 9:45 AM. Unless otherwise noted below, the sample arrived in good condition, and, where required, properly preserved and on ice. The temperature of the cooler at receipt time was 0.6°C

GC/MS Semi VOA

Method 525.2_PREC: The low level laboratory control sample (LLCS) associated with sample 810-72398-1, for preparation batch 810-68357 and analytical batch 810-68473 recovered outside control limits (50-150%) for the following analytes: Heptachlor (163%) and Heptachlor epoxide (153%). These analytes were biased high in the LLCS and were not detected in the associated samples; therefore, the data have been reported.

No additional analytical or quality issues were noted, other than those described above or in the Definitions/ Glossary page.

GC Semi VOA

No additional analytical or quality issues were noted, other than those described above or in the Definitions/ Glossary page.

HPLC/IC

No additional analytical or quality issues were noted, other than those described above or in the Definitions/ Glossary page.

Gas Flow Proportional Counter

Method 900.0: Gross Alpha and Gross Beta batch 623627Any minimum detectable concentration (MDC), critical value (DLC), or Safe Drinking Water Act detection limit (SDWA DL) is sample-specific unless otherwise stated elsewhere in this narrative. Radiochemistry sample results are reported with the count date/time applied as the Activity Reference Date.23H0087-01 CT23A (810-72398-1), (LCS 160-623627/2-A), (MB 160-623627/1-A), (280-179974-C-1-A), (280-179974-C-1-D DU) and (280-179974-C-1-B MS)

Method 903.0: Radium 226 batch 623455Any minimum detectable concentration (MDC), critical value (DLC), or Safe Drinking Water Act detection limit (SDWA DL) is sample-specific unless otherwise stated elsewhere in this narrative. Radiochemistry sample results are reported with the count date/time applied as the Activity Reference Date.23H0087-01 CT23A (810-72398-1), (LCS 160-623455/2-A), (MB 160-623455/1-A), (310-261947-C-6-A), (310-261947-C-6-B MS) and (310-261947-C-6-C MSD)

Method 904.0: Radium-228 batch 623456The LCS recovered at (130%). The limits in our LIMS system at 75-125 reflect the requirements of a regulatory agency that represents a large amount of our work. However the samples associated with this LCS are not from this agency and are therefore held to our in-house statistical limits of (63-150%) per method requirements. The LCS passes, no further action is required (LCS 160-623456/2-A)

Method 904.0: Radium 228 batch 623456Any minimum detectable concentration (MDC), critical value (DLC), or Safe Drinking Water Act detection limit (SDWA DL) is sample-specific unless otherwise stated elsewhere in this narrative. Radiochemistry sample results are reported with the count date/time applied as the Activity Reference Date.23H0087-01 CT23A (810-72398-1), (LCS 160-623456/2-A), (MB 160-623456/1-A), (310-261947-C-6-D), (310-261947-C-6-E MS) and (310-261947-C-6-F MSD)

No additional analytical or quality issues were noted, other than those described above or in the Definitions/ Glossary page.

Rad

No additional analytical or quality issues were noted, other than those described above or in the Definitions/ Glossary page.

Client Sample ID: 23H0087-01 CT23A

No Detections.

Lab Sample ID: 810-72398-1

This Detection Summary does not include radiochemical test results.

RL

0.011

0.65

Unit

ug/L

ug/L

D

Prepared

08/04/23 07:09

08/04/23 07:09

Analyte

Heptachlor epoxide

Di(2-ethylhexyl)adipate

Client Sample ID: 23H0087-01 CT23A Date Collected: 08/01/23 15:15 Date Received: 08/03/23 09:45

Method: EPA 525.2 - Semivolatile Organic Compounds (GC/MS)

Result Qualifier

*+

<0.011

<0.65

Lab Sample ID: 810-72398-1 Matrix: Drinking Water

Analyzed

08/06/23 00:16

08/06/23 00:16

Di(2 oui)iionji/aaipato	0.00		0.00	g/ =		00/01/20 01.00	00/00/20 00.10	•
Di (2-ethylhexyl)phthalate	<0.65		0.65	ug/L		08/04/23 07:09	08/06/23 00:16	1
Hexachlorobenzene	<0.11		0.11	ug/L		08/04/23 07:09	08/06/23 00:16	1
Simazine	<0.076		0.076	ug/L		08/04/23 07:09	08/06/23 00:16	1
Alachlor	<0.11		0.11	ug/L		08/04/23 07:09	08/06/23 00:16	1
Atrazine	<0.11		0.11	ug/L		08/04/23 07:09	08/06/23 00:16	1
Benzo[a]pyrene	<0.022		0.022	ug/L		08/04/23 07:09	08/06/23 00:16	1
gamma-BHC (Lindane)	<0.022		0.022	ug/L		08/04/23 07:09	08/06/23 00:16	1
Endrin	<0.011		0.011	ug/L		08/04/23 07:09	08/06/23 00:16	1
Methoxychlor	<0.11		0.11	ug/L		08/04/23 07:09	08/06/23 00:16	1
Heptachlor	<0.011	*+	0.011	ug/L		08/04/23 07:09	08/06/23 00:16	1
Hexachlorocyclopentadiene	<0.11		0.11	ug/L		08/04/23 07:09	08/06/23 00:16	1
Surrogate	%Recovery	Qualifier	Limits			Prepared	Analyzed	Dil Fac
2-Nitro-m-xylene	97		70 - 130			08/04/23 07:09	08/06/23 00:16	1
Perylene-d12	102		70 - 130			08/04/23 07:09	08/06/23 00:16	1
Triphenylphosphate	112		70 - 130			08/04/23 07:09	08/06/23 00:16	1
- Method: EPA 505 - Organochlo	rine Pesticides/I	PCBs (GC)						
Analyte		Qualifier	RL	Unit	D	Prepared	Analyzed	Dil Fac
PCB-1016	<0.080		0.080	ug/L		08/08/23 09:15	08/09/23 02:22	1
PCB-1221	<0.10		0.10	ug/L		08/08/23 09:15	08/09/23 02:22	1
PCB-1232	<0.10		0.10	ug/L		08/08/23 09:15	08/09/23 02:22	1
PCB-1242	<0.10		0.10	ug/L		08/08/23 09:15	08/09/23 02:22	1
PCB-1248	<0.10		0.10	ug/L		08/08/23 09:15	08/09/23 02:22	1
PCB-1254	<0.10		0.10	ug/L		08/08/23 09:15	08/09/23 02:22	1
PCB-1260	<0.10		0.10	ug/L		08/08/23 09:15	08/09/23 02:22	1
Chlordane (technical)	<0.10		0.10	ug/L		08/08/23 09:15	08/09/23 02:22	1
Toxaphene	<0.50		0.50	ug/L		08/08/23 09:15	08/09/23 02:22	1
Total PCBs as DCB (Qualitative)	<0.10		0.10	ug/L		08/08/23 09:15	08/09/23 02:22	1
- Method: EPA 515.3 - Herbicides	s (GC)							
Analyte	Result	Qualifier	RL	Unit	D	Prepared	Analyzed	Dil Fac
2,4,5-T	<0.50		0.50	ug/L		08/11/23 07:32	08/15/23 04:16	1
2,4,5-TP (Silvex)	<0.10		0.10	ug/L		08/11/23 07:32	08/15/23 04:16	1
2,4-D	<0.10		0.10	ug/L		08/11/23 07:32	08/15/23 04:16	1
Acifluorfen	<1.0		1.0	ug/L		08/11/23 07:32	08/15/23 04:16	1
Bentazon	<0.50		0.50	ug/L		08/11/23 07:32	08/15/23 04:16	1
DCPA (acid degradates)	<0.50		0.50	ug/L		08/11/23 07:32	08/15/23 04:16	1
Dalapon	<1.0		1.0	ug/L		08/11/23 07:32	08/15/23 04:16	1
Dicamba	<0.10		0.10	ug/L		08/11/23 07:32	08/15/23 04:16	1
Dinoseb	<0.10		0.10	ug/L		08/11/23 07:32	08/15/23 04:16	1

RL

0.50

0.70

0.50

0.50

0.50

0.90

0.50

1.0

0.50

1.0

RL

3.00

Total

Uncert.

(2**σ**+/-)

2.24

Unit

ug/L

MDC Unit

2.10 pCi/L

D

Prepared

Prepared

08/10/23 07:35

Analyte

Aldicarb

Carbaryl

Carbofuran

Methiocarb

Methomyl

Oxamyl

Analyte

Gross Alpha

Aldicarb sulfone

Aldicarb sulfoxide

Baygon (Propoxur)

3-Hydroxycarbofuran

Client Sample ID: 23H0087-01 CT23A Date Collected: 08/01/23 15:15 Date Received: 08/03/23 09:45

Method: EPA 531.2 - Carbamate Pesticides (HPLC) - Dissolved

Method: EPA 900.0 - Gross Alpha and Gross Beta Radioactivity

3.00

Result Qualifier

Result Qualifier

<0.50

<0.70

<0.50

<0.50

<0.50

<0.90

<0.50

<1.0

<0.50

<1.0

Count

Uncert.

(2**σ**+/-)

2.22

~ ~ · · · · •

Lab Sample ID: 810-72398-1 Matrix: Drinking Water

Analyzed

08/09/23 18:16

08/09/23 18:16

08/09/23 18:16

08/09/23 18:16

08/09/23 18:16

08/09/23 18:16

08/09/23 18:16

08/09/23 18:16

08/09/23 18:16

08/09/23 18:16

Analyzed

08/11/23 21:44

Dil Fac

1

1

1

1

1

1

1

1

Dil Fac

1

Method: EPA 903.0) - Radium-226	(GFPC)								
			Count	Total						
			Uncert.	Uncert.						
Analyte	Result	Qualifier	(2σ+/-)	(2σ+/-)	RL	MDC	Unit	Prepared	Analyzed	Dil Fac
Radium-226	0.259		0.120	0.122	1.00	0.148	pCi/L	08/09/23 09:52	08/31/23 12:13	1
Carrier	%Yield	Qualifier	Limits					Prepared	Analyzed	Dil Fac
Ba Carrier	86.3		30 - 110					08/09/23 09:52	08/31/23 12:13	1

Method: EPA 904.0 - Radium-228 (GFPC)

			Count	Iotai						
			Uncert.	Uncert.						
Analyte	Result	Qualifier	(2σ+/-)	(2σ+/-)	RL	MDC	Unit	Prepared	Analyzed	Dil Fac
Radium-228	0.441	U	0.394	0.396	1.00	0.624	pCi/L	08/09/23 10:11	08/22/23 15:01	1
Carrier	%Yield	Qualifier	Limits					Prepared	Analyzed	Dil Fac
Ba Carrier	86.3		30 - 110					08/09/23 10:11	08/22/23 15:01	1
Y Carrier	80.4		30 - 110					08/09/23 10:11	08/22/23 15:01	1

Method: TAL-STL Ra226_Ra228 Pos - Combined Radium-226 and Radium-228

			Count	Total						
			Uncert.	Uncert.						
Analyte	Result	Qualifier	(2σ+/-)	(2σ+/-)	RL	MDC	Unit	Prepared	Analyzed	Dil Fac
Radium 226 and 228	0.701		0.412	0.414	5.00	0.624	pCi/L		09/05/23 11:40	1

132

9/5/2023

Method: 525.2 - Semivolatile Organic Compounds (GC/MS) Matrix: Drinking Water

Percent Surrogate Recovery (Acceptance Limits) PRY 2NMX TPP Lab Sample ID Client Sample ID (70-130) (70-130) (70-130) 810-72398-1 23H0087-01 CT23A 97 102 112 LCS 810-68357/2-A Lab Control Sample 103 106 108 LLCS 810-68357/3-A Lab Control Sample 102 105 114 MB 810-68357/1-A Method Blank 100 103 106 Surrogate Legend 2NMX = 2-Nitro-m-xylene PRY = Perylene-d12 TPP = Triphenylphosphate Method: 515.3 - Herbicides (GC) **Matrix: Drinking Water** Prep Type: Total/NA Percent Surrogate Recovery (Acceptance Limits) DCPAA2

Lab Sample ID	Client Sample ID	(70-130)
810-72398-1	23H0087-01 CT23A	101
LLCS 810-68950/2-B	Lab Control Sample	101
MB 810-69283/1-B	Method Blank	101
Surrogate Legend		
DCPAA = 2,4-Dichloroph	nenylacetic acid	

133

9/5/2023

Prep Type: Total/NA

Job ID: 810-72398-1

Method: 903.0 - Radium-226 (GFPC)

Matrix: Drinking Water

_		
		Ва
Lab Sample ID	Client Sample ID	(30-110)
810-72398-1	23H0087-01 CT23A	86.3
LCS 160-623455/2-A	Lab Control Sample	79.9
MB 160-623455/1-A	Method Blank	86.5
Tracer/Carrier Legend		

Ba = Ba Carrier

Method: 904.0 - Radium-228 (GFPC)

Matrix: Drinking Water

				Percent Yield (Acceptance Limits)
		Ва	Y	
Lab Sample ID	Client Sample ID	(30-110)	(30-110)	
810-72398-1	23H0087-01 CT23A	86.3	80.4	
LCS 160-623456/2-A	Lab Control Sample	79.9	78.9	
MB 160-623456/1-A	Method Blank	86.5	78.9	

Tracer/Carrier Legend

Ba = Ba Carrier Y = Y Carrier Prep Type: Total/NA

Prep Type: Total/NA

5

8

Method: 525.2 - Semivolatile Organic Compounds (GC/MS)

Lab Sample ID: MB 810-68357/1-A Matrix: Drinking Water

Analysis Batch: 68473

	MB	MB						
Analyte	Result	Qualifier	RL	Unit	D	Prepared	Analyzed	Dil Fac
Heptachlor epoxide	<0.010		0.010	ug/L		08/04/23 07:09	08/05/23 13:57	1
Di(2-ethylhexyl)adipate	<0.60		0.60	ug/L		08/04/23 07:09	08/05/23 13:57	1
Di (2-ethylhexyl)phthalate	<0.60		0.60	ug/L		08/04/23 07:09	08/05/23 13:57	1
Hexachlorobenzene	<0.10		0.10	ug/L		08/04/23 07:09	08/05/23 13:57	1
Simazine	<0.070		0.070	ug/L		08/04/23 07:09	08/05/23 13:57	1
Alachlor	<0.10		0.10	ug/L		08/04/23 07:09	08/05/23 13:57	1
Atrazine	<0.10		0.10	ug/L		08/04/23 07:09	08/05/23 13:57	1
Benzo[a]pyrene	<0.020		0.020	ug/L		08/04/23 07:09	08/05/23 13:57	1
gamma-BHC (Lindane)	<0.020		0.020	ug/L		08/04/23 07:09	08/05/23 13:57	1
Endrin	<0.010		0.010	ug/L		08/04/23 07:09	08/05/23 13:57	1
Methoxychlor	<0.10		0.10	ug/L		08/04/23 07:09	08/05/23 13:57	1
Heptachlor	<0.010		0.010	ug/L		08/04/23 07:09	08/05/23 13:57	1
Hexachlorocyclopentadiene	<0.10		0.10	ug/L		08/04/23 07:09	08/05/23 13:57	1
	МВ	МВ						

Surrogate	%Recovery	Qualifier	Limits	Prepared	Analyzed	Dil Fac
2-Nitro-m-xylene	100		70 - 130	08/04/23 07:09	08/05/23 13:57	1
Perylene-d12	103		70 - 130	08/04/23 07:09	08/05/23 13:57	1
Triphenylphosphate	106		70 - 130	08/04/23 07:09	08/05/23 13:57	1

Lab Sample ID: LCS 810-68357/2-A Matrix: Drinking Water Analysis Batch: 68473

	Spike	LCS	LCS				%Rec	
Analyte	Added	Result	Qualifier	Unit	D	%Rec	Limits	
Heptachlor epoxide	1.99	2.41		ug/L		121	70 - 130	
Di(2-ethylhexyl)adipate	1.99	2.13		ug/L		107	70 - 130	
Di (2-ethylhexyl)phthalate	1.99	2.15		ug/L		108	70 - 130	
Hexachlorobenzene	1.99	2.43		ug/L		123	70 - 130	
Simazine	1.99	2.12		ug/L		107	70 - 130	
gamma-BHC (Lindane)	1.99	2.40		ug/L		121	70 - 130	
Endrin	1.99	2.48		ug/L		125	70 - 130	
Methoxychlor	1.99	2.34		ug/L		118	70 - 130	
Heptachlor	1.99	2.42		ug/L		122	70 - 130	
Hexachlorocyclopentadiene	1.99	2.33		ug/L		117	70 - 130	

	LCS	LCS	
Surrogate	%Recovery	Qualifier	Limits
2-Nitro-m-xylene	103		70 - 130
Perylene-d12	106		70 - 130
Triphenylphosphate	108		70 - 130

Lab Sample ID: LLCS 810-68357/3-A Matrix: Drinking Water

Analysis Batch: 68473

Analysis Batch: 68473							Pre	p Batch: 68357
	Spike	LLCS	LLCS				%Rec	
Analyte	Added	Result	Qualifier	Unit	D	%Rec	Limits	
Heptachlor epoxide	0.00978	0.0149	*+	ug/L		153	50 - 150	
Di(2-ethylhexyl)adipate	0.587	0.643		ug/L		110	50 - 150	
Di (2-ethylhexyl)phthalate	0.587	0.651		ug/L		111	50 - 150	

Client Sample ID: Method Blank Prep Type: Total/NA Prep Batch: 68357

Client Sample ID:	Lab Control Sample
	Bron Type: Total/NA

Prep Type: Total/NA

Client Sample ID: Lab Control Sample

Eurofins Eaton Analytical South Bend

Prep Batch: 68357

5 6 7

9

135 9/5/2023

Prep Type: Total/NA

Method: 525.2 - Semivolatile Organic Compounds (GC/MS) (Continued)

Lab Sample ID: LLCS 810-68357	/ 3-A						Clie	nt Sample	ID: Lab Control	
Matrix: Drinking Water									Prep Type:	Total/N
Analysis Batch: 68473									Prep Batc	h: <mark>6835</mark>
		Sp	ike	LLCS	LLCS				%Rec	
Analyte		Ado	ed	Result	Qualifier	Unit	D	%Rec	Limits	
Hexachlorobenzene		0.09	78	0.107		ug/L		109	50 - 150	
Simazine		0.06	85	0.0570	J	ug/L		83	50 - 150	
gamma-BHC (Lindane)		0.01	96	0.0204		ug/L		104	50 - 150	
Endrin		0.009	78	0.0143		ug/L		147	50 - 150	
Methoxychlor		0.09	78	0.0750	J	ug/L		77	50 - 150	
Heptachlor		0.009	78	0.0160	*+	ug/L		163	50 - 150	
Hexachlorocyclopentadiene		0.09	78	0.104		ug/L		107	50 - 150	
Surragata	LLCS LLCS		c							
Surrogate2	%Recovery Quali	fier Limit								
-										
Perylene-d12	105	70 - 1								
Triphenylphosphate	114	70 - 1	30							
ethod: 505 - Organochlorii	ne Pesticides	/PCBs (GC)								
.ab Sample ID: MB 810-68718/1	•							Client S	ample ID: Metho	d Bla
Atrix: Drinking Water	-A							Chefft 3		
-									Prep Type:	
Analysis Batch: 68785	МВ	МВ							Prep Batc	n: 687
Analyte		Qualifier	RL		Unit		D	Prepared	Analyzed	Dil F
PCB-1016	<0.080		0.080		ug/L		08	8/08/23 09:11	08/08/23 21:35	
PCB-1221	<0.10		0.10		ug/L		08	8/08/23 09:11	08/08/23 21:35	
PCB-1232	<0.10		0.10		ug/L		08	8/08/23 09:11	08/08/23 21:35	
PCB-1242	<0.10		0.10		ug/L		08	/08/23 09:11	08/08/23 21:35	
PCB-1248	<0.10		0.10		ug/L		08	8/08/23 09:11	08/08/23 21:35	
PCB-1254	<0.10		0.10		ug/L		08	8/08/23 09:11	08/08/23 21:35	
PCB-1260	<0.10		0.10		ug/L		08	8/08/23 09:11	08/08/23 21:35	
Chlordane (technical)	<0.10		0.10		ug/L		08	8/08/23 09:11	08/08/23 21:35	
Toxaphene	<0.50		0.50		ug/L		08	8/08/23 09:11	08/08/23 21:35	
Total PCBs as DCB (Qualitative)	<0.10		0.10		ug/L			8/08/23 09:11	08/08/23 21:35	
_ab Sample ID: LLCS 810-68718	/2-4						Clie	nt Samnle	ID: Lab Control	Samn
							01101	in oumpio	Prep Type:	
Matrix: Lirinking Water									Prep Batc	
									%Rec	
		Sn	ike	LLCS	LLCS				/0100	
Analysis Batch: 68785		Sp		LLCS Result		Unit	Б	%Rec	l imits	
Analysis Batch: 68785		Sp Add 	ed		Qualifier	Unit ug/L	<u>D</u>	%Rec	Limits 50 - 150	
Analysis Batch: 68785 Analyte Chlordane (technical)		Ado	ed	Result	Qualifier			75	50 - 150	
Analysis Batch: 68785 Analyte Chlordane (technical) _ab Sample ID: LLCS 810-68718	/3- A	Ado	ed	Result	Qualifier			75	50 - 150	
Analysis Batch: 68785 Analyte Chlordane (technical) Lab Sample ID: LLCS 810-68718 Matrix: Drinking Water	/3 -A	Ado	ed	Result	Qualifier			75	50 - 150 ID: Lab Control Prep Type:	Total/N
Analysis Batch: 68785 Analyte Chlordane (technical) Lab Sample ID: LLCS 810-68718 Matrix: Drinking Water	/3- A	Add	ed	Result 0.0750	Qualifier J			75	50 - 150 ID: Lab Control Prep Type: Prep Batc	Total/N
Matrix: Drinking Water Analysis Batch: 68785 Analyte Chlordane (technical) Lab Sample ID: LLCS 810-68718 Matrix: Drinking Water Analysis Batch: 68785	/3 -A	Add	ed	Result 0.0750	Qualifier			75 T	50 - 150 ID: Lab Control Prep Type:	Total/N

Eurofins Eaton Analytical South Bend

136

9/5/2023

Method: 515.3 - Herbicides (GC)

Lab Sample ID: LLCS 810-6 Matrix: Drinking Water	8950/2-B						C	lient	Sample	D: Lab Control Prep Type: ⁻	
Analysis Batch: 69510										Prep Batcl	h: 68950
			Spike	LLCS	LLCS					%Rec	
Analyte			Added	Result	Qualifier	Unit		D	%Rec	Limits	
2,4,5-TP (Silvex)			0.100	0.110		ug/L			110	48 - 148	
2,4-D			0.200	0.164		ug/L			82	24 - 138	
Dinoseb			0.200	0.220		ug/L			110	39 - 141	
Pentachlorophenol			0.0400	0.0229	J	ug/L			57	30 - 171	
Picloram			0.100	<0.10		ug/L			25	24 - 150	
	LLCS LLC	s									
Surrogate	%Recovery Qua	lifier	Limits								
2,4-Dichlorophenylacetic acid	101		70 - 130								
· -											
Lab Sample ID: MB 810-692	83/1-B								Client Sa	mple ID: Metho	
Matrix: Drinking Water										Prep Type:	
Analysis Batch: 69510										Prep Batcl	h: <mark>692</mark> 83
	MB										
Analyte		Qualifier	RI		Unit		<u>D</u>		repared	Analyzed	Dil Fac
2,4,5-T	<0.50		0.50		ug/L				1/23 07:32	08/14/23 15:38	1
2,4,5-TP (Silvex)	<0.10		0.10		ug/L				1/23 07:32	08/14/23 15:38	1
2,4-D	<0.10		0.10		ug/L				1/23 07:32	08/14/23 15:38	1
Acifluorfen	<1.0		1.0		ug/L				1/23 07:32	08/14/23 15:38	1
Bentazon	<0.50		0.50		ug/L				1/23 07:32	08/14/23 15:38	1
DCPA (acid degradates)	<0.50		0.50)	ug/L			08/11	1/23 07:32	08/14/23 15:38	1
Dalapon	<1.0		1.0)	ug/L				1/23 07:32	08/14/23 15:38	1
Dicamba	<0.10		0.10)	ug/L			08/1′	1/23 07:32	08/14/23 15:38	1
Dinoseb	<0.10		0.10)	ug/L			08/11	1/23 07:32	08/14/23 15:38	1
Pentachlorophenol	<0.040		0.040)	ug/L			08/11	1/23 07:32	08/14/23 15:38	1
Picloram	<0.10		0.10)	ug/L			08/1 ⁻	1/23 07:32	08/14/23 15:38	1
	МВ	МВ									
Surrogate	%Recovery	Qualifier	Limits					Pi	repared	Analyzed	Dil Fac
2,4-Dichlorophenylacetic acid	101		70 - 130	-				08/1	1/23 07:32	08/14/23 15:38	1

Method: 531.2 - Carbamate Pesticides (HPLC)

Lab Sample ID: MBL 810-68725/1-A Matrix: Drinking Water Analysis Batch: 68948					Client S	ample ID: Metho Prep Type: Di	
	MBL MBL						
Analyte	Result Qualifie	er RL	Unit	D	Prepared	Analyzed	Dil Fac
Aldicarb	<0.20	0.50	ug/L			08/09/23 15:09	1
Aldicarb sulfone	<0.20	0.70	ug/L			08/09/23 15:09	1
Aldicarb sulfoxide	<0.20	0.50	ug/L			08/09/23 15:09	1
Baygon (Propoxur)	<0.20	0.50	ug/L			08/09/23 15:09	1
Carbaryl	<0.20	0.50	ug/L			08/09/23 15:09	1
Carbofuran	<0.30	0.90	ug/L			08/09/23 15:09	1
3-Hydroxycarbofuran	<0.20	0.50	ug/L			08/09/23 15:09	1
Methiocarb	<0.40	1.0	ug/L			08/09/23 15:09	1
Methomyl	<0.30	0.50	ug/L			08/09/23 15:09	1
Oxamyl	<0.30	1.0	ug/L			08/09/23 15:09	1

Job ID: 810-72398-1

Method: 900.0 - Gross Alpha and Gross Beta Radioactivity

Lab Sample ID: MB 160-	623627/1	I -A						Client Sa	ample ID: Metho	od Blar
Matrix: Drinking Water									Prep Type:	
Analysis Batch: 623916									Prep Batch	
,,			Count	Total						
	МВ	МВ	Uncert.	Uncert.						
Analyte	Result	Qualifier	(2 σ +/-)	(2σ+/-)	RL	MDC	Unit	Prepared	Analyzed	Dil F
Gross Alpha	0.7990		0.686	0.692	3.00	1.07	pCi/L	08/10/23 07:35	08/11/23 20:30	
										•
Lab Sample ID: LCS 160	-6236277	2-A						Client Sample	ID: Lab Control	
Matrix: Drinking Water									Prep Type:	
Analysis Batch: 623932					Total				Prep Batch	: 6236
		Spike	1.00	LCS	Uncert.				%Rec	
Analyte		Added	Result		(2σ+/-)	RL	MDC	Unit %Rec	Limits	
Gross Alpha		<u>Added</u> 49.6	62.15		9.22	3.00		pCi/L 125	70 - 130	
ethod: 903.0 - Radiu	ım-226				-					
Lab Sample ID: MB 160-								Client Sc	ample ID: Metho	d Bla
Addrix: Drinking Water	020400/1	-74						Chefit 3d	Prep Type:	
Analysis Batch: 626304									Prep Type. Prep Batch	
-marysis Daton. 020304			Count	Total					i iep batch	. 0204
	мв	МВ	Uncert.	Uncert.						
Analyte		Qualifier	(2σ+/-)	(2σ+/-)	RL	MDC	Unit	Prepared	Analyzed	Dil
Radium-226	0.0000	U	0.0740	0.0740	1.00	0.147		08/09/23 09:52	08/31/23 12:12	
	МВ	МВ								
Carrier	%Yield		Limits					Prepared	Analyzed	Dil I
Ba Carrier	86.5		30 - 110					08/09/23 09:52	08/31/23 12:12	
Lab Sample ID: LCS 160	-623455/	'2-A						Client Sample	ID: Lab Control	Sam
Matrix: Drinking Water									Prep Type:	Total/I
Analysis Batch: 626304									Prep Batch	: 6234
					Total					
		Spike	LCS	LCS	Uncert.				%Rec	
Analyte		Added	Result	Qual	(2σ+/-)	RL	MDC	Unit %Rec	Limits	
Radium-226		11.3	10.25		1.09	1.00	0.116	pCi/L 90	90 - 110	
105	LCS									
	Qualifier	Limits								
Ba Carrier 79.9	quamer	30 - 110	-							
ethod: 904.0 - Radiu	ım-228									
Lab Sample ID: MB 160-								Client Sr	ample ID: Metho	od Bla
Matrix: Drinking Water	520-700/1								Prep Type:	
Analysis Batch: 625104									Prep Batch	
			Count	Total					op Baton	
	MB	МВ	Uncert.	Uncert.						
			(2σ+/-)	(2σ+/-)	RL	MDC	Unit	Prepared	Analyzed	Dil I
Analyte	Result	Qualifier	(=0.17)					08/09/23 10:11	08/22/23 15:01	
	Result 0.4438		0.365	0.368	1.00	0.567	poi/L	00/09/23 10.11	00/22/20 10:01	
	0.4438	U		0.368	1.00	0.567	poi/L	00/09/20 10.11	00/22/20 10:01	
Radium-228	0.4438 MB	U MB	0.365	0.368	1.00	0.567	pow			Dil I
Radium-228 Carrier	0.4438 MB %Yield	U	0.365 Limits	0.368	1.00	0.567	powe	Prepared	Analyzed	Dil F
Analyte	0.4438 MB	U MB	0.365	0.368	1.00	0.567	μοι/ε			_ Dil H

Method: 904.0 - Radium-228 (GFPC) (Continued)

Lab Sample Matrix: Drink											D: Lab Contro Prep Type:	
Analysis Bat	ch: 625104										Prep Batcl	h: 623456
-						Total					·	
			Spike	LCS	LCS	Uncert.					%Rec	
Analyte			Added	Result	Qual	(2σ+/-)	RL	MDC	Unit	%Rec	Limits	
Radium-228			7.94	10.35		1.45	1.00	0.596	pCi/L	130	80 - 120	
	LCS	LCS										
Carrier	%Yield	Qualifier	Limits									
Ba Carrier	79.9		30 _ 110									
Y Carrier	78.9		30 - 110									

Client Sample ID

Method Blank

23H0087-01 CT23A

Lab Control Sample

Lab Control Sample

GC/MS Semi VOA

Prep Batch: 68357 Lab Sample ID

MB 810-68357/1-A

LCS 810-68357/2-A

LLCS 810-68357/3-A

810-72398-1

QC Association Summary

Prep Type

Total/NA

Total/NA

Total/NA

Total/NA

Matrix

Drinking Water

Drinking Water

Drinking Water

Drinking Water

Method

525.2

525.2

525.2

525.2

Prep Batch

Lab Sample ID	Client Sample ID	Ргер Туре	Matrix	Method	Prep Batcl
810-72398-1	23H0087-01 CT23A	Total/NA	Drinking Water	525.2	6835
MB 810-68357/1-A	Method Blank	Total/NA	Drinking Water	525.2	68357
LCS 810-68357/2-A	Lab Control Sample	Total/NA	Drinking Water	525.2	68357
LLCS 810-68357/3-A	Lab Control Sample	Total/NA	Drinking Water	525.2	68357
GC Semi VOA					
Prep Batch: 68718					
Lab Sample ID	Client Sample ID	Prep Type	Matrix	Method	Prep Batch
810-72398-1	23H0087-01 CT23A	Total/NA	Drinking Water	505	
MB 810-68718/1-A	Method Blank	Total/NA	Drinking Water	505	
LLCS 810-68718/2-A	Lab Control Sample	Total/NA	Drinking Water	505	
LLCS 810-68718/3-A	Lab Control Sample	Total/NA	Drinking Water	505	
Analysis Batch: 68785					
Lab Sample ID	Client Sample ID	Ргер Туре	Matrix	Method	Prep Batch
810-72398-1	23H0087-01 CT23A	Total/NA	Drinking Water	505	68718
MB 810-68718/1-A	Method Blank	Total/NA	Drinking Water	505	68718
LLCS 810-68718/2-A	Lab Control Sample	Total/NA	Drinking Water	505	68718
LLCS 810-68718/3-A	Lab Control Sample	Total/NA	Drinking Water	505	68718
Prep Batch: 68950					
Lab Sample ID	Client Sample ID	Prep Type	Matrix	Method	Prep Batch
LLCS 810-68950/2-B	Lab Control Sample	Total/NA	Drinking Water	515.3	
Cleanup Batch: 68972					
Lab Sample ID	Client Sample ID	Prep Type	Matrix	Method	Prep Batch
LLCS 810-68950/2-B	Lab Control Sample	Total/NA	Drinking Water	Aliquot	68950
Prep Batch: 69283					
Lab Sample ID	Client Sample ID	Prep Type	Matrix	Method	Prep Batch
810-72398-1	23H0087-01 CT23A	Total/NA	Drinking Water	515.3	
MB 810-69283/1-B	Method Blank	Total/NA	Drinking Water	515.3	
Cleanup Batch: 69305					
Lab Sample ID	Client Sample ID	Prep Type	Matrix	Method	Prep Batch
810-72398-1	23H0087-01 CT23A	Total/NA	Drinking Water	Aliquot	69283
MB 810-69283/1-B	Method Blank	Total/NA	Drinking Water	Aliquot	69283
Analysis Batch: 69510 _					
Lab Sample ID	Client Sample ID	Ргер Туре	Matrix	Method	Prep Batch
810-72398-1	23H0087-01 CT23A	Total/NA	Drinking Water	515.3	69305
MB 810-69283/1-B	Method Blank	Total/NA	Drinking Water	515.3	69305
MD 010-03203/1-D		1010111	5		

Eurofins Eaton Analytical South Bend

140 9/5/2023

QC Association Summary

Job ID: 810-72398-1

HPLC/IC Filtration Batch: 68725

Lab Sample ID	Client Sample ID	Prep Type	Matrix	Method	Prep Batch
810-72398-1	23H0087-01 CT23A	Dissolved	Drinking Water	Filtration	
MBL 810-68725/1-A	Method Blank	Dissolved	Drinking Water	Filtration	
Analysis Batch: 68948					
Lab Sample ID	Client Sample ID	Ргер Туре	Matrix	Method	Prep Batch
810-72398-1	23H0087-01 CT23A	Dissolved	Drinking Water	531.2	68725
MBL 810-68725/1-A	Method Blank	Dissolved	Drinking Water	531.2	68725
Rad					
Prep Batch: 623455					
Lab Sample ID	Client Sample ID	Prep Type	Matrix	Method	Prep Batch
810-72398-1	23H0087-01 CT23A	Total/NA	Drinking Water	PrecSep-21	
MB 160-623455/1-A	Method Blank	Total/NA	Drinking Water	PrecSep-21	
LCS 160-623455/2-A	Lab Control Sample	Total/NA	Drinking Water	PrecSep-21	
Prep Batch: 623456					
Lab Sample ID	Client Sample ID	Prep Type	Matrix	Method	Prep Batch
810-72398-1	23H0087-01 CT23A	Total/NA	Drinking Water	PrecSep_0	
MB 160-623456/1-A	Method Blank	Total/NA	Drinking Water	PrecSep_0	
LCS 160-623456/2-A	Lab Control Sample	Total/NA	Drinking Water	PrecSep_0	
Prep Batch: 623627					
Lab Sample ID	Client Sample ID	Ргер Туре	Matrix	Method	Prep Batch
810-72398-1	23H0087-01 CT23A	Total/NA	Drinking Water	Evaporation	
MB 160-623627/1-A	Method Blank	Total/NA	Drinking Water	Evaporation	
LCS 160-623627/2-A	Lab Control Sample	Total/NA	Drinking Water	Evaporation	

141

9/5/2023

Client Sample ID: 23H0087-01 CT23A Date Collected: 08/01/23 15:15 Date Received: 08/03/23 09:45

Lab Sample ID: 810-72398-1

Matrix: Drinking Water

-	Batch	Batch		Dilution	Batch			Prepared
Prep Type	Туре	Method	Run	Factor	Number	Analyst	Lab	or Analyzed
Total/NA	Prep	525.2	_		68357	MR	EA SB	08/04/23 07:09
Total/NA	Analysis	525.2		1	68473	TD	EA SB	08/06/23 00:16
Total/NA	Prep	505			68718	KB	EA SB	08/08/23 09:15 - 08/08/23 16:11
Total/NA	Analysis	505		1	68785	JV	EA SB	08/09/23 02:22
Total/NA	Prep	515.3			69283	GL	EA SB	08/11/23 07:32
Total/NA	Cleanup	Aliquot			69305	GL	EA SB	08/11/23 10:07
Total/NA	Analysis	515.3		1	69510	СМ	EA SB	08/15/23 04:16
Dissolved	Filtration	Filtration			68725	НВ	EA SB	08/08/23 10:17
Dissolved	Analysis	531.2		1	68948	RS	EA SB	08/09/23 18:16
Total/NA	Prep	Evaporation			623627	MST	EET SL	08/10/23 07:35
Total/NA	Analysis	900.0		1	623931	FLC	EET SL	08/11/23 21:44
Total/NA	Prep	PrecSep-21			623455	KAC	EET SL	08/09/23 09:52
Total/NA	Analysis	903.0		1	626304	FLC	EET SL	08/31/23 12:13
Total/NA	Prep	PrecSep_0			623456	KAC	EET SL	08/09/23 10:11
Total/NA	Analysis	904.0		1	625104	FLC	EET SL	08/22/23 15:01
Total/NA	Analysis	Ra226_Ra228 Pos		1	626554	EMH	EET SL	09/05/23 11:40
This procedure us	ses a method stipul	ated length of time for the p	process. Bo	th start and end t	imes are disp	layed.		

Laboratory References:

EA SB = Eurofins Eaton Analytical South Bend, 110 S Hill Street, South Bend, IN 46617, TEL (574)233-4777 EET SL = Eurofins St. Louis, 13715 Rider Trail North, Earth City, MO 63045, TEL (314)298-8566

Laboratory: Eurofins Eaton Analytical South Bend

Unless otherwise noted, all analytes for this laboratory were covered under each accreditation/certification below.

uthority		Program	Identification Number	Expiration Date
ichigan		State	9926	06-30-24
The following analytes the agency does not of		rt, but the laboratory is not certified	by the governing authority. This list ma	ay include analytes for w
Analysis Method	Prep Method	Matrix	Analyte	
505	505	Drinking Water	Total PCBs as DCB (Qualitativ	re)
515.3	515.3	Drinking Water	2,4,5-T	
515.3	515.3	Drinking Water	Acifluorfen	
515.3	515.3	Drinking Water	Bentazon	
515.3	515.3	Drinking Water	DCPA (acid degradates)	
531.2		Drinking Water	Baygon (Propoxur)	
		Drinking Water	Methiocarb	

Laboratory: Eurofins St. Louis

All accreditations/certifications held by this laboratory are listed. Not all accreditations/certifications are applicable to this report.

Authority	Program	Identification Number	Expiration Date
Alaska (UST)	State	20-001	05-06-25
ANAB	Dept. of Defense ELAP	L2305	04-06-25
ANAB	Dept. of Energy	L2305.01	04-06-25
ANAB	ISO/IEC 17025	L2305	04-06-25
Arizona	State	AZ0813	12-08-23
California	Los Angeles County Sanitation Districts	10259	06-30-22 *
California	State	2886	06-30-24
Connecticut	State	PH-0241	03-31-25
Florida	NELAP	E87689	06-30-24
HI - RadChem Recognition	State	n/a	06-30-24
Illinois	NELAP	200023	11-30-23
lowa	State	373	12-01-24
Kansas	NELAP	E-10236	10-31-23
Kentucky (DW)	State	KY90125	12-31-23
Kentucky (WW)	State	KY90125 (Permit KY0004049)	12-31-23
Louisiana	NELAP	04080	06-30-22 *
Louisiana (All)	NELAP	04080	06-30-24
Louisiana (DW)	State	LA011	12-31-23
Maryland	State	310	09-30-24
Massachusetts	State	M-MO054	06-30-24
MI - RadChem Recognition	State	9005	06-30-24
Missouri	State	780	06-30-25
Nevada	State	MO000542020-1	07-31-24
New Jersey	NELAP	MO002	06-30-24
New Mexico	State	MO00054	06-30-24
New York	NELAP	11616	03-31-24
North Carolina (DW)	State	29700	07-31-24
North Dakota	State	R-207	06-30-24
Oregon	NELAP	4157	09-01-24
Pennsylvania	NELAP	68-00540	02-28-24
South Carolina	State	85002001	06-30-23 *
Texas	NELAP	T104704193	07-31-24

* Accreditation/Certification renewal pending - accreditation/certification considered valid.

Laboratory: Eurofins St. Louis (Continued)

All accreditations/certifications held by this laboratory are listed. Not all accreditations/certifications are applicable to this report.

Authority	Program	Identification Number	Expiration Date
US Fish & Wildlife	US Federal Programs	058448	07-31-24
USDA	US Federal Programs	P330-17-00028	05-18-26
Utah	NELAP	MO000542021-14	07-31-23 *
Virginia	NELAP	10310	06-15-25
West Virginia DEP	State	381	10-31-23

* Accreditation/Certification renewal pending - accreditation/certification considered valid.

Method Summary

Client: Trace Analytical Laboratories Project/Site: 23H0087

Method	Method Description	Protocol	Laboratory
525.2	Semivolatile Organic Compounds (GC/MS)	EPA	EASB
505	Organochlorine Pesticides/PCBs (GC)	EPA	EA SB
515.3	Herbicides (GC)	EPA	EA SB
531.2	Carbamate Pesticides (HPLC)	EPA	EA SB
900.0	Gross Alpha and Gross Beta Radioactivity	EPA	EET SL
903.0	Radium-226 (GFPC)	EPA	EET SL
904.0	Radium-228 (GFPC)	EPA	EET SL
Ra226_Ra228	Combined Radium-226 and Radium-228	TAL-STL	EET SL
Pos 505	Extraction, Organochlorine Pesticides/PCBs	EPA	EA SB
505 515.3	Extraction, Organochome Pesticides/PCBs	EPA-DW	EA SB
525.2	Extraction of Semivolatile Compounds	EPA	EA SB EA SB
Aliquot	Preparation, Extract aliquot	None	EA SB
Evaporation	Preparation, Evaporation	None	EET SL
Filtration	Sample Filtration	None	EA SB
PrecSep_0	Preparation, Precipitate Separation	None	EET SL
PrecSep-21	Preparation, Precipitate Separation (21-Day In-Growth)	None	EET SL

Protocol References:

EPA = US Environmental Protection Agency

EPA-DW = "Methods For The Determination Of Organic Compounds In Drinking Water", EPA/600/4-88/039, December 1988 And Its Supplements. None = None

TAL-STL = TestAmerica Laboratories, St. Louis, Facility Standard Operating Procedure.

Laboratory References:

EA SB = Eurofins Eaton Analytical South Bend, 110 S Hill Street, South Bend, IN 46617, TEL (574)233-4777 EET SL = Eurofins St. Louis, 13715 Rider Trail North, Earth City, MO 63045, TEL (314)298-8566

145

9/5/2023

Sample Summary

Lab Sample ID	Client Sample ID	Matrix	Collected	Received
810-72398-1	23H0087-01 CT23A	Drinking Water	08/01/23 15:15	08/03/23 09:45

Carrier Tracking Com State of Ongin: State of	Chain of Custody Record
Total Total Earth Creak Road Den Requested: PMSID: Earth Creak Road Den Requested: TA Representation: PMSID: Earth Creak Road Den Data Requested: TA Representation: PMSID: PMSID: Earth Creak Road Den Data Requested: TA Representation: 23:0005 PMSID: PMSID: PMSID: Reference Den Data Requested: TA Representation: 23:0005 PMSID: PMSID: <th>Carrier Tracking</th>	Carrier Tracking
Creak Road Den Requesterie: PWSID: Creak Road LA Requesterie: A No Markin Creak Road LA Requesterie: A No Markin Sector 220-067 A No Markin Sector 220-067 A No Markin Sector 220-067 22-0667 A No Markin Sector 22-0667 22-0667 A No Markin Sector 22-0667 Semple Return Markin Sector 22-0660 Semple Return Markin Sector 23-061 1/1/23 15-15 G Markin Sector 23-061 1/1/1/1/1/1/1/1/1/1/1 Markin Markin Markin Sector 23-07 10-1 10 10 10 <td< th=""><th>State of Origin: Burofinset.com</th></td<>	State of Origin: Burofinset.com
Creek Foad De Date Requested (days): Internation Internation B(Te) 2340067 Aborn 2340067 B(Te) 2340067 B(Te) 2340067 B(Te) 2340067 B(Te) 2340067 B(Te) 2340067 B(Te) 2340067 Soows 350045 Soows 350045 Soows 350045 Soows 350045 Soows 350045 Soows 350045 Soows 361723 Soows 361723 Soows 361723 Soows 361723 Soows 361723 Soows 361723	
Interaction	
ORTE A No Comparison Propect: A No 96 (Tel) 2014 2014 2014 2014 96 (Tel) 2014 2014 2014 2014 2014 96 (Tel) 2014 201	dest.
(Tel) Do # NO # NO # ServeloB1 Alterior WO # NO # NO # ServeloB1 Matrix 294.0081 Present 294.0081 Present 294.0081 Present 294.0081 Present 294.0081 ServeloB1 Present 294.001 ServeloB1 Present 217.15 G Present Present 217.15 G Present Present Present Present 204.001 Present Present Present 204.001 Present Present Present 204.001 Present Present Present Present Present Present Present Present	A No
WD #: WD #: 231-0087 291-0087 Prevat 291-0087 SSOWE: 291-0087 SSOWE: 291-0087 SSOWE: 291-0087 SSOWE: 291-0087 STORE 291-0087 STORE 291-0087 STORE 291-0087 STORE 291-0087 STORE 291-018 STORE 201-018	рерия ечери
Prevent #: Prevent #: SSOW: SSOW: SSOW: SSOW: SSOW: Namble SSOW: Namble SSOW: Namble SSOW: Sample SSOW: Namble SSOW: Sample Sample Netter Source Sample Sample Netter Sample Sample Source Sample Sample Mattrin Sample <	tix3 et
SSOWR: SSOWR: Type Type Type Sample Date Sample Date Sample Date The Sample Date Sample Date The Sample Date Sample Date Sample Date Sample Date Sample Date Sample Date The Sample Date Sample Date Sample Date Sample Date The Sample Date Sample Date Sample Date Date	les d Acid
Matrix Sample Date Sample Date Natrix Time Sample Date Time Cross. Cons. Sample Date Sample Date Sample Date Sample Cross. Cons. Sample Date Sample Date Sample Date Sample Cross. Cons. Sample Date Sample Date Sample Date Sample Cross. Cons. Sample Date Sample Date Sample Date Cons. Cons. Sample Date Date Date Date Date	etanh Ibsiovi
B/1/23 15:15 G Water B/1/23 15:15 G Water B/1/23 15:15 G Water B/1/23 15:15 G Dinkling B/1/2 1 Dinkling Dinkling B/1/2 1 Dinkling Dinkling B/1/2 1 Dinkling Dinkling B/1/2 1 Dinkling Dinkling	T T T T T T T T T T T T T T T T T T T
Br/1/23 15:15 G Dmikling Image: Second	
Material Material Image: State of the	G Drinking X X X X X X
Image: State of the state o	
1 1 1 1 1 1 1 1 1 <td></td>	
Identification of the second o	or Anceptable-RW
10 Skin Intent Poison B Unknown Radiological 1 Poison B Unknown Radiological 1 Date: Intent Intent	
is Skith Internit Poisson B Unknown Radiological In , Other (specify) DateTime: 6/2/23 17:00 DateTime: 6/2/23 17:00 DateTime: 6/2/23 17:00 DateTime: Company DateTime: Company Company DateTime: Company	
is Skin Initiant Poison B Unknown Radiological (, Other (specify) DateTime: 8/2/23 17:00 Company DateTime: bateTime: 0.2/23 17:00 Company DateTime: Company	
V, Other (specify) Date: Date: Special Instructions/OC Requirements: Date/Time: 8/2/3 17:00 Time: Method of Shipment: Date/Time: 8/2/3 17:00 Company Received by: Fedex Date/Time: B Date/Time: Company Received by: Fedex Date/Time: B Date/Time: Company Received by: Fedex Date/Time: B	
Date/Time: Bate: Time: Method of Support Date/Time: 8/2/23 17:00 Company Received by: Fedex Date/Time: Trace Trace Date/Time: Company Received by: Fodex Date/Time: Company Received by: Fodex	Special Instructions/OC Requirements:
Date/Time: 8/2/23 17:00 Company Received by: Fedex Date/Time: Company Received by: Acceived by: Date/Time: Company Received by: Acceived by:	Method of S
Date/Time: Company Received by: Date/Time: Company Received by:	iny Received by: Fedex
Date/Time: Company Received by: / / / / /	Received by:
	Company Received by A MY Day
Custody Seals Intact: Custody Seal No.: A Vee A No.	Cooler Temperature(s) 25 and Other Remarks:

Relinquished by:	0 0	Relinquished by	Place Philiplatuilat	Entropy Aut Relinquished by:		Deliverable Requested: 1, 11, 11, 1V, Other (specify)	Possible Hazard Identification Unconfirmed	Note: Since laboratory accreditations are subject to change. Eurofins Eaton Analytical, LLC places the ownership of method, analyte & accreditation compliance upon our subcontract laboratories. This sample shipment is forwarded under chain-of-custody. If the laboratory does not currently maintain accreditation in the State of Origin listed above for analysis/tests/matrix being analyzed, the samples must be shipped back to the Eurofins Eaton Analytical, LLC laboratory or other instructions will be provided. Any changes to accreditation status should be brought to Eurofins Eaton Analytical, LLC attention immediately. If all requested accreditations are current to date, return the signed Chain of Custody attesting to said compliance to Eurofins Eaton Analytical, LLC.				23H0087-01 CT23A (810-72398-1)			Sample Identification - Client ID (1 at ID)	Site:	Project Name: 23H0087	Email	Phone: 314-298-8566(Tel) 314-298-8757(Fax)	State, Zip: MO, 63045	City Earth City	Address: 13715 Rider Trail North,	TestAmerica Laboratories, Inc.	Shipping/Receiving	Client Information (Sub Contract Lab)	South Bend, IN 46617 Phone: 574-233-4777 Fax: 574-233-8207
	Date/Time:	Date/Time:	Date/Time;			Primary Deliverable Rank: 2		Analytical, LLC places the c is/tests/matrix being analyz ditations are current to date			_	8/1/23	X			SSOW#	Project #: 81000263	WO #	PO #		TAT Requested (days):	Due Date Requested: 9/6/2023		PTIONE.	Sampler.	
			3 1100	Date:	7	able Rank: 2		ed, the samples m , return the signed				Eastern	1		¢9						ays):	ed:				Chain of
	Company	Company	0 Elitary					od, analyte & accre ust be shipped bac Chain of Custody a				prinking Wat	Preservation Code:	G=grab) BT=Tissue, A=Air												Chain of Custody Record
			4	l ime:	!	Speci	Samp	ditation compliance < to the Eurofins Ea Ittesting to said con				Wate X		F P	Field Filtered S Perform MS/MS 00.0/Evaporation	SD (Y	s or	No)	1	a (St 1	ouis)		Accreditations Requision State - Michigan	E-Mail Karen.Fullmer@et.eu	Fullmer, Karen	y Record
	Received by:	Received by:	Received by:			Special Instructions/QC Requirements:	Sample Disposal (A fee may be assessed if samples are retained longer than 1 Return To Client Disposal By Lab Archive For	upon our subcontract laboratori ton Analytical, LLC laboratory or pliance to Eurofins Eaton Analy				× × ×		91 91 R	03.0/PrecSep_2 04.0/PrecSep_0 ta226_228GFPC St. Louis)	1 EPA	903.0 904.0 -	- Radi Radiu	um 226 m 228	5 (St. Lo (St. Lou	ouis) uis)	Analysis	ccreditations Required (See note): State - Michigan	@et.eurofinsus.com	L.	
				Method of		ments:	Disposal By Lab	es. This sample shipn other instructions will tical, LLC.					N. W. L. M.			_						Requested		Michigan	Camer Tracking No(s):	
	Date/Time:	Date/Time:	Date/Time:	Method of Shipment:	2		amples are retai	nent is forwarded und be provided. Any chi							otal Number o	ofear	taine								1 NO(S):	
							tained longer thar Archive For	der chain-of-custody. anges to accreditatic				5 SUWA - KL mu		T		Other:	14 0		G - Amchlor H - Ascorbic Acid	D - Nitric Acid E - NaHSO4	B - NaOH C - Zn Acetate	Preservation Codes:	Job #: 810-72398-1	Page 1 of 1	810-28766.1	🔅 eurofins
	Company	Company	Company				n 1 month) Months	. If the laboratory does no on status should be broug				to meet RL. If RL is not met, contact PM to		special instructions/Note:			Y - Trizma Z - other (specify)	V - MCAA W - pH 4-5		P - Na204S Q - Na2SO3 R - Na2S2O3	N - None O - AsNaO2	Codes: M - Hexane				1S Environment Testing

Eurofins Eaton	Analytical Sout	ם Bend
110 S Hill Street		

Chain of Chetody Do



🏤 eurofins

110 S Hill Street South Bend, IN 46617	Chain of (Chain of Custody Record	ord				🐺 eurofins	Environment Testing
Phone: 574-233-4777 Fax: 574-233-8207	Samoler	MO 4c I						,
Client Information (Sub Contract Lab)		Fullmer, Karen	Karen		Carrier Iracking No(s)	10(5):	COC No: 810-28766.1	
uent contact: Shipping/Receiving	Phone:	E-Mail: Karen F	ultmer@et.eurofins	us.com	State of Origin: Michidan		Page Page 1 of 1	
Company TestAmerica Laboratories, Inc.		Acc	Accreditations Required (See note). State - Michigan	e note).			Job #: 810 77208 1	
Adress. 13715 Rider Trail North,	Due Date Requested: 9/6/2023			Analvsis Reguested	enuested		Preservation Codes:	des:
Dity	TAT Requested (days):		-				A - HCL	M - Hexane N - None
Earth City state. Zp MO, 63045			St. Louis) st. Louis)				B - NaOH C - Zn Acetate D - Nitric Acid F - NaHSOA	0 - AsNaO2 P - Na2O4S Q - Na2SO3
Phone: 314-298-8566(Tel) 314-298-8757(Fax)	PO #.		s) 872 () 822 m				F - MeOH G - Amchlor	R - Na2S203 S - H2SO4 T - TSP Doderahvdrate
	# OM	of No	erose nuibeЯ muibe§				100 C 100 C	U - Acetone V - MCAA
Project Name 23H0087	Project #: 81000263	SOY) (- 0.00e - 0.50e 1 - 0.40					W - pH 4-5 Y - Trizma Z - other (specifu)
Site	SSOW#	Admsé	A93 no A93 h 8 A93 (of cont	
Sample (dentification - Client ID (Lab ID)	Sample Date Time G=g	Sample Matrix 6 Type (W=water, 1 (C=comp, 0=wateroid, 1 G=grab) BT=Tusue, AmAur)	Perform MS/M. 900.0/Evaporatio 903.0/PrecSep_0 904.0/PrecSep_0 RaZZ6_Z28GFPC	(siuo) .38)			T T T T T T T T T	Special Instructions/Note.
	X						N	
23H0087-01 CT23A (810-72398-1)	8/1/23 15:15 Eastern	brinking Wate	× × ×	×			5 SDWA - RL must to meet RL If RL	SDWA - RL must be met, extend count time to meet RL If RL is not met contact PM to
						_		
							1973	
				_			0.45	
ore: Since aboratory accretitations are subject to change. Eurolins Eaton Analytical, LLC places the ownership of method, analyte & accreditation compliance upon our subcontract laboratories. This sample shipment is forwarded under chain-of-custody. If the laboratory does not urrently maintain accreditation in the State of Origin listed above for analysis/tests/matrix being analyzed, the samples must be shipped back to the Eurofins Eaton Analytical. LLC laboratory or other instructions will be provided. Any changes to accreditation status should be brough to current is farmanted in the State of Origin listed above for analysis/tests/matrix being analyzed, the samples must be shipped back to the Eurofins Eaton Analytical. LLC laboratory or other instructions will be provided. Any changes to accreditation status should be brough to current in date, return the signed Chain of Custody attesting to said compliance to Eurofins Eaton Analytical. LLC attention immediately. If all requested accreditations are current to date, return the signed Chain of Custody attesting to said compliance to Eurofins Eaton Analytical. LLC attention immediately. If all requested accreditations are current to date, return the signed Chain of Custody attesting to said compliance to Eurofins Eaton Analytical. LLC	n Analytical. LLC places the ownership of method, sis/lests/matrix being analyzed, the samples must editations are current to date, return the signed Ch	analyte & accreditation com be shipped back to the Eurc ain of Custody attesting to s	bliance upon our subcor fins Eaton Analytical, Ll aid compliance to Eurof	tract laboratories -C laboratory or o ns Eaton Analytic	This sample shipme ther instructions will be al. LLC.	nt is forwarded un provided. Any cl	der chain-of-custody. If hanges to accreditation s	the laboratory does not tatus should be brought to
Possible Hazard Identification			Sample Disposal (A 1	A fee may be	assessed if san	ples are reta	Sample Disposal (A fee may be assessed if samples are retained longer than 1 month)	month)
Jeliverable Requested: I, II, III, IV, Other (specify)	Primary Deliverable Rank: 2		Special Instructions/QC Requirements	/QC Requiren	ents:		AICIIVE FUI	Months
Empty Kit Relinquished by:	Date:	Time:	ē		Method of Shipment:	ipment:		
Peters Deblie Duith F	Date/Time;	Company	Received by:	t		Date/Time:		Company
teinquished of FED EX		Company	Received by		inater		0 8 2022	Company
telinquished by:	Date/Time:	Company	Received by		•	ate/Time:		Company
Custody Seals Intact: Custody Seal No.: △ Yes △ No			Cooler Temperature(s) °C and Other Remarks	e(s) °C and Other	Remarks:			
								Ver: 06/08/2021
		15 16	13 14		9 10	7 8	5 6	

Login Sample Receipt Checklist

Client: Trace Analytical Laboratories

Login Number: 72398 List Number: 1 Creator: Blackburn, Kelly

Question	Answer	Comment
The cooler's custody seal, if present, is intact.	True	
Sample custody seals, if present, are intact.	True	
Samples were received on ice.	True	
Cooler Temperature is acceptable.	True	
Cooler Temperature is recorded.	True	
COC is present.	True	
COC is filled out in ink and legible.	True	
COC is filled out with all pertinent information.	True	
There are no discrepancies between the containers received and the COC.	True	
Samples are received within Holding Time (excluding tests with immediate HTs)	True	
Sample containers have legible labels.	True	
Containers are not broken or leaking.	True	
Sample collection date/times are provided.	True	
There is sufficient vol. for all requested analyses, incl. any requested MS/MSDs	True	
Containers requiring zero headspace have no headspace or bubble is <6mm (1/4").	True	
Samples do not require splitting or compositing.	True	
Container provided by EEA	True	

List Source: Eurofins Eaton Analytical South Bend

Job Number: 810-72398-1

Client: Trace Analytical Laboratories

Login Number: 72398 List Number: 2

Creator: Pinette, Meadow L

Question	Answer	Comment
Radioactivity wasn't checked or is = background as measured by a survey meter.</td <td>True</td> <td></td>	True	
The cooler's custody seal, if present, is intact.	True	
Sample custody seals, if present, are intact.	True	
The cooler or samples do not appear to have been compromised or tampered with.	True	
Samples were received on ice.	N/A	
Cooler Temperature is acceptable.	True	
Cooler Temperature is recorded.	True	
COC is present.	True	
COC is filled out in ink and legible.	True	
COC is filled out with all pertinent information.	True	
Is the Field Sampler's name present on COC?	True	
There are no discrepancies between the containers received and the COC.	True	
Samples are received within Holding Time (excluding tests with immediate HTs)	True	
Sample containers have legible labels.	True	
Containers are not broken or leaking.	True	
Sample collection date/times are provided.	True	
Appropriate sample containers are used.	True	
Sample bottles are completely filled.	True	
Sample Preservation Verified.	True	
There is sufficient vol. for all requested analyses, incl. any requested MS/MSDs	True	
Containers requiring zero headspace have no headspace or bubble is <6mm (1/4").	True	
Multiphasic samples are not present.	True	
Samples do not require splitting or compositing.	True	
Residual Chlorine Checked.	N/A	

Job Number: 810-72398-1

List Source: Eurofins St. Louis

List Creation: 08/08/23 02:01 PM

Trace Analytical Laboratories, Inc. 2241 Black Creek Road Muskegon, MI 49444-2673



231-773-5998 Phone 888-979-4469 Fax www.trace-labs.com

	Sign Released By						105/01 3:15 PM. CT 2:	No. Collected Collected	Project Name: Under Choulton Th	Results provided end of business day, requires prior approval	3 Day*	Turnaround Requirements: XI Standard. 5-10 Davs	Email Address:	Office Phone: 574-252-4142 Cel	City, State, Zip Code: Ionia, MI 48846	Mailing Address: 505 Apple Tree Dr.	Report To:	Company Name: Peerless Midwest	Report Results To:	ANALYTICAL LABORATORIES, INC.		Į1
In executing this Chain of Custo	Received By						3A	Client Sample ID	Two).		W = Water SL = Sludge	S = Soil / Solid		Cell Phone:							(T)	
client acknowledges	Date Time						D 20 x x x x x	Metals Field Filtered (Y / N) Matrix Number of Containers Cool HCI HNO ₃ HSSO ₄	Sampled By: Dience Weekow	D = Drinking Water		d WI = Wines	Billing Email Address: accountspayable@peerfessmidwest.com	Phone Number: 574-254-9650	City, State, Zip Code: Mishawaka, IN 46545	Billing Address (if different): 55860 Russell Industrial Parkway	Contact Name: Tia	PO #	Bill To:	Muskegon, MI 49444-2673	Trace Analytical Laboratories, Inc.	CHAIN-OF-CUSTODY RECORD
orth at www.trace-labs.com/terms-of-agr	Released By						×××××××××	Total Alk Ammoni Free CN Partial C VOC Gross Alp	k, Co a, C(, Typ Chem bha, R	D2 B le 1 M Rad 22	undl 1etal		e@peerlessmidwest.com		6545	sell Industrial Parkway				www.trace-labs.com	Phone 231.773.5998	CORD
eement.	Received By						XXX	SOC - E PFAS Low Lev				Analysis Requested		Sampling Time:	MeOH L	Soil Volatiles Preserve	Checked By:	Logged By:	Trace Use:	23) –	Page_
	Date Time				,	Field Temp = 50.3	Field pH = 2.3	Remarks							Low Level Lab	Soil Volatiles Preserved (circle if applicable):	SB	NC		1 200H 87	Trace ID No.	eof

CERTIFICATE OF ANALYSIS

STATE OF MICHIGAN LABORATORY ID: 8001

The Reg level for all analytes with the exception of Lead and Copper is the MCL, for Lead and Copper it is the AL.

This report shall not be reproduced, except in full, without the written consent of Trace Analytical Laboratories, Inc.

Trace Analytical Laboratories, Inc. 2241 Black Creek Road Muskegon, MI 49444-2673



231-773-5998 Phone 888-979-4469 Fax www.trace-labs.com

Sa 23H0087 Peerless Midwest Inc. Project Manager: Drew Hilleary		Original Observation Corrected Temperature IR-9 (CF: -0.4°C)	IK-10 (CF: +0.2°C) K IR-12 (CF: -0.4°C) SR1 (CF: -0.2°C) SR2 (CF: -0.1°C) Temp Blank Client Sample
Sample Receipt			
Yes No Received on ice or other coolant Colored Coole of the coolant Coole of the coolant Provide the coolant Custody seals present Trace Courier	Yes No Custody seals inta		Dther
Sample Condition			
Yes No N/A All sample containers arrived und Sufficient sample to run requeste Correct chemical preservative ad Samples preserved at Trace Chemical preservation verified, c pH 0-2.5 (Lot: HC201 Air bubbles absent from VOAs Chain of Custody (COC) Yes No All bottle labels agree with COC COC filled out properly COC signed by client	ed analyses ded to samples 	and the concernance of	Other
Notes:			
Form 70-A.50 Effective 7/28/23			TRACE Analytical Laboratories, Inc.

CERTIFICATE OF ANALYSIS

STATE OF MICHIGAN LABORATORY ID: 8001

The Reg level for all analytes with the exception of Lead and Copper is the MCL, for Lead and Copper it is the AL.

This report shall not be reproduced, except in full, without the written consent of Trace Analytical Laboratories, Inc.

REQUEST FOR PROPOSALS EGLE DRINKING WATER STATE REVOLVING FUND (DWSRF): DW-7705A 2024 WATER SYSTEM UPGRADES DIVISION A: TYPE I WATER WELL Union Township, Isabella County

Proposals Due:

4:00 P.M., Friday July 19, 2024

Address Proposals to (mail and/or email):

Attention:

Engineer :

Jennifer Graham, P.E. Gourdie-Fraser, Inc. 123 West Front Street Traverse City, MI 49684 231-946-5874 jennifer@gfa.tc

Scope of Services:

We have been asked by our client, Union Township to solicit proposals from qualified Type 1 well drillers to investigate and evaluate a new groundwater source to meet the growing demands of the community. The Township recently completed initial aquifer investigation at the proposed well site by constructing a 6-inch test well that demonstrated potential to produce 300-600 gpm. The intent of this project is to proceed with next steps of constructing a 12-inch test well including aquifer and water quality analysis capable of producing up to 800 GPM including the installation of one (1) monitoring well. The information contained below are the specific qualifications each well driller must meet in order to provide an accurate proposal.

A preliminary site layout is attached for reference illustrating the approximate proposed well location, access drive and existing monitoring well. In addition, the 6-inch test well investigation report is also attached for reference.

Background Information:

The existing East Side Iron Removal Facility (Isabella Facility) is owned and operated by Union Township and provides municipal water service to the customers within the Township. The facility operates on two (2) 400 gpm and one (1) 700 gpm production wells (Wells #7, #10 and #11) all located at the facility, which provides iron removal treatment utilizing two (2) 750 gpm pressure filters and then distributes water out to system. Well #7, #10 and #11 are all located within the same aquifer.

With limited aquifer capacity at the Isabella Facility, the Township has investigated locations for a new well site to supplement future demand needs of the East Side Pressure District. The proposed well site is a 14-acre township owned parcel located at 5076 South Mission Road, approximately 1.7 miles west of the existing Isabella WTP. It is the intent of this work to demonstrate that a proposed well can be developed at the proposed well site in an aquifer that will be capable of meeting the proposed capacity requirements described previously. The well driller will be responsible to determine the best location and depth of the proposed well that will be able to provide the most flow capacity without impeding any surrounding wells in the area or regional water levels.



Requirements - General:

- This project is funded through the Michigan Clean Water State Revolving Fund Grant (DW-7705A), all state and/or federal funding requirements shall apply.
 - The following waivers apply to this Contract:
 - Certification Regarding Debarment, Suspension & Other Responsibility Matters
 - Davis-Bacon Act Compliance Certification
 - Davis—Bacon Act, as amended (40 U.S.C. 3141–3148) and Contract Work Hours and Safety Standards Act (40 U.S.C. 3701–3708) will be required. In accordance with the statute, contractors must be required to pay wages to laborers and mechanics at a rate not less than the prevailing wages specified in a wage determination made by the U.S. Secretary of Labor.
- All labor and materials shall be installed compliant with Township, DPW, EGLE, EPA and manufacturer's recommendations.
- Contractor shall be responsible for obtaining all local regulatory permits, completing inspections and payment of all associated fees which include but are not limited to plumbing, mechanical, electrical.
- The site can be accessed by an existing temporary access drive, entrance off of E Deerfield Rd. Contractor shall be responsible to perform any additional clearing / drive improvements to accommodate equipment access as needed. Provide a one (1) year full labor and material warranty on all workmanship, material and equipment furnished for this project.
- It is strongly recommended that you make a site visit and perform an evaluation of the existing conditions and proposed scope of work. Coordinate with the DPW for site access:
 - Kim Smith, Public Services Director (989) 772-4600, Ext 224
 - o Shawn McBride, Water Operator (989) 621-1361

Terms of Agreement:

General:

- To hold bid open for 90 consecutive calendar days from the bid due date
- To enter into and execute a contract with the Charter Township of Union Insurance:
- Contractor will have Worker's Compensation Insurance in limits required by state law and Comprehensive General Liability Insurance coverage in force for all of its operations under this contract.
 - Insurance shall list Charter Township of Union and Gourdie Fraser as additional insureds.

Bonds:

- The Contractor shall include in the proposal price the cost to provide the following:
 - Maintenance and Guarantee Bond in the amount of 50% of the proposal amount, guarantying for a period of one (1) year from final acceptance of the project work
 - Letter of Surety, licensed to business in the State of Michigan, stating ability to obtain a Performance Bond, and Labor and Material Bond for 100% of the proposal amount.

Shop Drawings/O&M Submittals:

- Provide four (4) copies of material specification sheets and warranty information to Engineer. Do not proceed until written approval is received.
- Coordinate all work with Engineer

Schedule:

• To be completed by October 1, 2024



• All work must be completed within thirty (30) calendar days from the beginning of removal to final clean up. Delays by inclement weather shall be approved by the Engineer.

Drilling and Aquifer Testing

Test Well Construction

Installation of one (1) test well capable of producing up to 800 GPM and installation of one (1) monitoring well. The contractor shall be responsible for coordinating final location with engineer and DPW. The test well shall be used to verify water quality and aquifer capacity to meet proposed operation conditions for facility. This well shall be converted to a production well upon demonstrating satisfactory aquifer results as coordinated with the Township, Engineer and approved by EGLE.

The well shall be constructed in accordance with the State of Michigan Well Construction Code (Rules to Part 127 of Act 368 of the Public Acts of 1978, as amended). All materials in contact with drinking water shall meet ANSI/NSF approval and shall include the following:

Monitoring Well

- 2-inch Schedule 80 Steel casing and be installed in the following manner:
 - Total depth of the well is to be approximately 100 to 200 feet
 - Total length of casing not to exceed 190 feet +/-
 - The annulus is grouted with neat cement grout from the top of the gravel pack to the surface.
 - The static water level in the well is expected to be roughly 3 feet.
- Stainless steel screen
 - Length to be 10 feet +/-
 - Driller shall be responsible for determining sizing and submit to owner for review prior to installation
- Well seal, cap and vent

Test Well

- 12-inch Schedule 80 Steel casing and be installed in the following manner:
 - Total depth of the well is to be approximately 100 to 200 feet
 - Total length of casing not to exceed 180 feet +/-
 - The annulus is grouted with neat cement grout from the top of the gravel pack to the surface.
 - The static water level in the well is expected to be roughly 3 feet.
- Stainless steel screen
 - Length to be 20 feet +/-.
 - Driller shall be responsible for determining sizing and submit to owner for review prior to installation.
- Well shall be equipped with a means to measure the water level.
- Well seal, cap and vent.

Duties

Well Driller shall be responsible for performing the following, in addition to the work outlined above in the Well Construction section. Testing shall be completed compliant with High-capacity wells are subject to DWEHD policy and procedure ODWMA-399-003, *"Aquifer Test Requirements for Public Water Supply Wells,"* under Act 399:

Mobilization



- Performance of well construction log and static water including documentation provided to owner in accordance with the state EGLE Well Code.
- Development of well including conducting a well capacity test at various discharge rates to determine available aquifer capacity for a future production and determine potential influence on adjacent and regional water levels (Mount Pleasant City Wells and Wells #8 / #9 are approximately a quarter mile north of the intersection of Mission / Deerfield Road) as required by EGLE.
 - Driller shall be responsible for monitoring static water levels in proposed well and surrounding existing wells with respect to capacity test.
 - DPW and Engineer will assist driller with communication and coordination with existing well owners.
 - Documentation of all testing and water level observations shall be provided to owner
 - Driller shall be responsible for discharging water to acceptable location that will not cause any soil erosion or sedimentation
- Chemical and radiological water quality sampling shall be performed for proposed well in accordance the state EGLE Well Code including documentation of results to owner including a full Unit 36 Scan, Radiological and PFAS samples, and all sampling required by EGLE for new Type I Water Supply Well.
 - All costs incurred with the sampling and testing shall be the drillers' responsibility
- Well driller shall provide site clean-up upon completion of duties including restoration and/or repair.
- Complete Aquifer Test Analysis and report by a professional Geologist per EGLE Aquifer Testing requirements.

Equipment

Driller shall provide all equipment and materials necessary to complete the work outlined above in the Well Construction and Duties to provide for the well installation, development, yield and drawdown testing, disinfection, water quality sampling, mobilization, and clean-up. They shall include, but are not limited to, the following not stated previously:

- Site access including tree clearing and temporary access drive.
- Temporary Pumping and means of operation.
- Temporary Water and Power Supply
- Flow monitoring and water level measuring devices (pressure transducers accurate to 1/100th) with data logging capabilities.
- Piping, valving and appurtenances
- Discharge hose

Services / Materials Not To Be Included:

The proposal shall not include providing and/or installation of the following items:

- Permanent Pumps / Motors
- Site Electrical
- Distribution Piping
- Drop Pipe

Contractors Proposal Form

Bidders are instructed to submit bids for this project on a unit cost basis as stated in the Proposal. All labor, materials and equipment are considered incidental and to be included in total bid price. All work shall be in compliance with specifications and terms identified in the RFP and applicable laws.



No.	Item	Unit	Est. Qty.	Unit Price	ltem Cost
			T		
1	Mobilization, Max 5%	LS	1	\$8,640	\$8,640
2	Monitoring Well, 2-inch	LF	200	\$60.00	\$12,000
3	Test Well, 12-inch	LF	200	\$622.20	\$12,4440
4	Aquifer Analysis	LS	1	\$17,740	\$17,740
5	Water Quality Analytics	EA	1	\$5,100	\$5,100
6	Site Cleanup and Restoration	LS	1	\$10,000	\$10,000
				TOTAL BID	\$177,920

Schedule 40- 12 inch ASTM-A53 Grade B Casing, seemless casing

Bidders Signature Dale Stewart Dale Alerra
Printed Name: Northern Pump & Well
Business Name: 6837 W Grand River Ave, Lansing MI 48906
Address: 19-2285
Contractor / Well Driller License No.: (517)322-0219
Telephone:
Dstewart@northernpwco.com
Email:

The Owner may make such investigations as deemed necessary to determine the ability of the Bidder to perform the Work and the Bidder shall furnish to the Owner all such information and data for this purpose as the Owner may request. The Owner reserves the right to reject any / all bids if the evidence submitted by, or investigation of, such Bidder fails to satisfy the Owner that such Bidder is properly qualified to carry out the work as requested.

Charter Township of Union reserves the right to accept or reject any or all proposals.





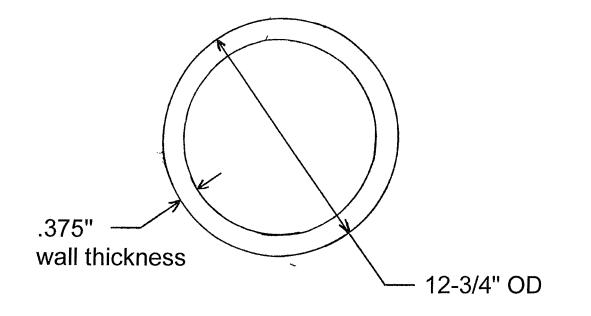
Fence Division: Lannis Fence

1611 Clara Street Jackson, MI 49203

www.MidwaySupply.com

Phone 517.787.1350 Fax 517.787.4537

SHOP DRAWING



Mat'l: Carbon steel pipe ERW per ASTM A53, Grade B Material is Melted & Made in the USA



Proposed Site Plan





Technical Specifications



SECTION 02520 - WATER WELLS AND TESTING

PART 1 - GENERAL

1.01 SECTION INCLUDES:

- A. This section encompasses all the work required for water wells including well performance testing. The general scope of the drilling and testing will be as follows;
 - 1. **Construction of one (1) 2-inch diameter observation wells** at an assumed depth of up to 200 feet. The construction will consist of approximately 2-inch steel casing with up to 10 feet of 2-inch PVC filter packed well screen.
 - 2. Construction of one (1) 12-inch diameter production well at an assumed depth of of up to 200 feet. The construction will consist of approximately of steel casing with up to 20 feet of SSWW filter packed well screen.
 - 3. **Performance testing** consisting of a constant rate well performance test of 24-hours in duration.
 - 4. Plumbness and Alignment Testing.

1.02 REFERENCES:

- A. Groundwater Quality Control Act 368 of the Public Acts of 1978, Part 127. Water Supply and Sewer Systems
- B. American Water Works Association (AWWA) Section A100 Deep Wells.
- C. AWS D1.1 Structural Welding Code
- D. ASTM specification A589-89a, Standard Specification for Seamless and Welded Carbon Steel water well pipe
- E. ASTM F480 14 Standard Specification for Thermoplastic Well Casing Pipe and Couplings Made in Standard Dimension Ratios (SDR), SCH 40 and SCH 80
- F. American Petroleum Institute (API) Specification 5L
- G. Part 127 of the Public Health Code Act 368 of 1978, Water Supply and Sewer Systems, and Administrative Rules, which are collectively known as the "Michigan Water Well Construction and Pump Installation Code."
- H. Grouting of Community Water Supply Wells, ODWMA- Public Water Supply Program, ODWMA-399-016

1.03 QUALITY ASSURANCE

- A. Contractor shall provide at least 3 different references of successful well drilling projects of similar nature/size in the State of Michigan for Municipal Type I Systems.
- B. Contractor must have been in the pump and well business for a minimum of ten (10) years and must be a licensed well driller in good standing and current certification with the state of Michigan.
- C. Safety is of the highest importance, therefore all crew members working on site must be OSHA 40 hour trained and current on certification. Documentation must be provided prior to starting any work.

- D. All well construction shall conform to the Michigan Water Well Construction and Pump Installation Code (Part 127, Act 368, PA 1978 and Administrative Rules).
- E. Materials:
 - 1. Shall bear label, stamp, or other markings of specified testing agency.
 - 2. Comply with NSF 14 for plastic potable-water-service piping. Include marking "NSF-pw" on piping.
 - 3. Comply with NSF 61 for materials for water-service piping and specialties for domestic water.
- F. Well Testing shall conform to EGLE Policy and Procedure WD-03-003: AQUIFER TEST REQUIREMENTS FOR PUBLIC WATER SUPPLY WELLS
- 1.04 SUBMITTALS:
 - A. Well Casing: Mill certificates required, or mill markings shall be clearly visible on all casing sections.
 - B. Well screen: provide sieve analysis and screen selection basis.
 - C. Drilling Logs: 1 set to ENGINEER.
 - D. Well Performance Tests: Report raw data only.

1.05 JOB CONDITIONS:

- A. Contamination: Cap well using threaded, flanged or compression seal when unattended. Prevent contamination of existing water system.
- B. Cleanup: Promptly following well installation. Fill pits and return jobsite to original grade. Ground immediately surrounding casing shall be sloped away from well to prevent surface runoff from ponding around completed well.

1.06 SCHEDULES

- A. Details:
 - 1. Site Location Map/Site Map
 - 2. Existing 6-inch well analysis
 - 3. EGLE Test Well approval

1.07 GUARANTEE

A. The Contractor shall provide a guarantee for their work according to the specifications.

PART 2 - PRODUCTS

2.01 CASING (2-inch Observation Well):

A. Diameter-2-inches, AWWA A100, Section 4.3 Table 3, and ASTM Specification A-589 - heaviest new black steel pipe. Mill stencils shall be clearly visible on all pipe sections.

- B. Joints: Standard solvent weld couplings and fittings.
- C. The casing shall extend from two feet above finished grade to depth of up to 300 feet. Casing shall be placed to provide unobstructed, uniform placement of grout.

CASING (12-inch Test Well):

- A. Conform to AWWA A100, Section 4.3 Table 3, and ASTM Specification A-589 heaviest new black steel pipe. Mill stencils shall be clearly visible on all pipe sections.
- B. Joints: Standard threaded couplings or standard AWS butt welding. Conform to AWWA C206.
- C. The casing shall extend from two feet above finished grade to depth of up to 300 feet.

2.02 GROUT:

A. Neat Cement Grout for all wells. Proportioning: Conform to AWWA A100, Section 7, and Grouting of Community Water Supply Wells, ODWMA- Public Water Supply Program, ODWMA-399-016

2.03 CENTRALIZERS:

A. Material: PVC or stainless steel placed at the bottom and top of the screened section, and at every 40 feet of casing from the top of the screened section to the surface.

2.04 SCREEN:

- A. Continuous slot, wire wound design. Johnson Screen Company or equal.
- B. Material: AISI Type, 304 Stainless Steel with threaded, recessed couplings or welded connections.
- C. End fittings: Provided with screen, shall be type 304 stainless steel, threaded or welded.
- D. Screen Fittings: Same material as the screen. Shall be welded or threaded, watertight, and straight.
- E. Screen slot size: Screen shall be designed based upon the results of the grain size analyses.
- F. Length:
 - a. Monitoring Well: 10 feet
 - b. Test Well: 20 feet but may be field adjusted according to encountered conditions.
- G. Depth Interval: The approximate screen setting will be from 170 to 190 feet below existing grade for Test Well.
- H. Diameter: twelve (12)-inch diameter pipe size for test Well
- I. CONTRACTOR shall ensure that the screen has adequate collapse and tensile strengths.
- J. Centralizers shall be securely attached to the top and bottom of the screen section.
- K. Submit sieve analyses results to ENGINEER for final selection of slot opening.

2.05 GRAVEL PACK:

- A. Selection: In accordance with screen manufacturer's recommendations based on sieve analyses of the formation, and AWWA A100, Section 6.
- 2.06 CAP, VENT, & SEAL
 - A. Shall be watertight and tightly secured to casing. Vent shall be screened.

PART 3 - EXECUTION

3.01 INSTALLATION:

- A. Install permanent casing plumb enabling discharge column, bowl assembly, and fittings to hang free of contact with permanent casing. Seat and seal permanent casing to prevent infiltration of sand, silt and water.
- B. Pressure Grouting Method: Force grout using the tremie method from the bottom of the casing toward the surface continuously in one operation while keeping tremie pipe submerged in grout at all times during the operation.
- C. Well Development Method: Yield maximum water per foot of available draw down and extract maximum practical quantity of sand from water bearing formation such that water produced under normal operating conditions is free of sand.
- D. After completion, cap well with screwed, flanged, or compression seal cap.
- E. Plugging or abandonment requires review by the ENGINEER.

3.02 TESTING AND INSPECTION:

- A. General:
 - 1. Complete, develop, clean and arrange with ENGINEER for required inspections and tests.
 - 2. Provide all equipment, power, water supply and assistance necessary to conduct the performance tests, including suitable gate valve, orifice, pressure gauge, water sample tap, and at least 200 feet of discharge piping and splash pan.
- B. Drillers Log: Provide all information as applicable and in accordance with EGLE Wellogic Water Well and Pump Record Submittals
- C. Bore Hole Surveys:
 - 1. General: The completed well shall be constructed round, plumb, and true to line as defined in this section of the standard. Test for plumbness and alignment will be required by ENGINEER after completed construction of the well. The well must meet AWWA Standards for plumbness and alignment. Testing shall be performed in accordance with AWWA A100-Appendix D.
 - 2. Tolerances: The following tolerances shall be maintained by the CONTRACTOR:
 - a. Plumbness: The maximum allowable horizontal deviation (drift) of the well from the vertical shall not exceed two thirds of the smallest inside diameter of that part of the well being tested per 100 ft of depth.
 - b. Alignment: The alignment must be satisfactory for the successful installation and operation of the permanent pumping equipment such that pump and column hangs freely without contact with permanent casing.

- 3. Departures from the above tolerances shall be corrected by CONTRACTOR at CONTRACTOR'S expense.
- E. Aquifer Testing:
 - 1. Test Procedure:
 - a. Water levels readings will be measured by ENGINEER.
 - b. Pumping rate will be established by ENGINEER, however, the test pump shall be capable of producing up to 800 gpm.
 - c. The pumping duration will be 24 hours with a 24 hour recovery period. The pump shall remain in the production well throughout the recovery period.

3.03.1 ADJUST AND CLEAN:

- A. Chlorination:
 - 1. All well disinfection shall be in accordance with AWWA C654 latest edition.
 - 2. Chlorinate immediately following pumping testing work. Chlorine gas will not be permitted on job site.
 - 3. Procedure: prepare and apply chlorine solution to produce chlorine concentration of 100 ppm residual free chlorine in all parts of the well.
- B. Fill, stabilize and grade all pits and well spoils.
- C. The discharge from all test pumping shall not cause any soil erosion or sedimentation. Location to be coordinated with owner.
- D. Contractor shall be responsible for all site cleanup including restoration.

END OF SECTION 02520



DWSRF Certification Forms



Certification Regarding Debarment, Suspension, and Other Responsibility Matters

The prospective participant certifies, to the best of its knowledge and belief, that it and its principals:

- (1) Are not presently debarred, suspended, proposed for debarment, declared ineligible, or voluntarily excluded from participation in transactions under federal nonprocurement programs by any federal department or agency;
- (2) Have not, within the three year period preceding the proposal, had one or more public transactions (federal, state, or local) terminated for cause or default; and
- (3) Are not presently indicted or otherwise criminally or civilly charged by a government entity (federal, state, or local) and have not, within the three year period preceding the proposal, been convicted of or had a civil judgment rendered against it:
 - (a) For the commission of fraud or a criminal offense in connection with obtaining, attempting to obtain, or performing a public transaction (federal, state, or local) or a procurement contract under such a public transaction;
 - (b) For the violation of federal or state antitrust statutes, including those proscribing price fixing between competitors, the allocation of customers between competitors, or bid rigging; or
 - (c) For the commission of embezzlement, theft, forgery, bribery, falsification or destruction of records, making false statements, or receiving stolen property.

I understand that a false statement on this certification may be grounds for the rejection of this proposal or the termination of the award. In addition, under 18 U.S.C. §1001, a false statement may result in a fine of up to \$10,000 or imprisonment for up to five years, or both.

Dale Stewart, President

Name and Title of Authorized Representative

Northern Pump & Well

Name of Participant Agency or Firm

Signature of Authorized Representative

07/19/2024

Date

□ I am unable to certify to the above statement. Attached is my explanation.



Project Number: 2024-1C22

Period From: ______To: _____

Davis-Bacon Act Compliance CERTIFICATION

I certify to the best of my knowledge and belief that the above referenced project:

Complies with Davis-Bacon and Related Acts and U.S. Environmental Protection Agency policy memo dated March 2, 2012, and the Fiscal Year 2012 Consolidated Appropriations Act (P.L.112-74) and that all laborers and mechanics employed by contractors and subcontractors during the above referenced period were paid wages at rates not less than those listed on the prevailing wage rate contained in the contract documents and that all applicable provisions of the Davis-Bacon and Related Acts have been met.

Name of Loan Recipient

Date

Signature of Authorized Representative

Print Name and Title of Authorized Representative

DATE AND ATTACH TO ORIGINAL BOND AUTO-OWNERS INSURANCE COMPANY

LANSING, MICHIGAN

NO. BD160085

POWER OF ATTORNEY

KNOW ALL MEN BY THESE PRESENTS: That the AUTO-OWNERS INSURANCE COMPANY AT LANSING, MICHIGAN, a Michigan Corporation, having its principal office at Lansing, County of Eaton, State of Michigan, adopted the following Resolution by the directors of the Company on January 27, 1971, to wit:

"RESOLVED. That the President or any Vice President or Secretary or Assistant Secretary of the Company shall have the power and authority to appoint Attorneys-in-fact, and to authorize them to execute on behalf of the Company, and attach the seal of the Company thereto, bonds and undertakings, recognizances, contracts of indemnity, and other writings obligatory in the nature thereof. Signatures of officers and seal of Company imprinted on such powers of attorney by facsimile shall have same force and effect as if manually affixed. Said officers may at any time remove and revoke the authority of any such appointee."

Does hereby constitute and appoint Niki Conway

its true and lawful attorney(s)-in-fact, to execute, seal and deliver for and on its behalf as surety, any and all bonds and undertakings, recognizances, contracts of indemnity and other writings obligatory in the nature thereof, and the execution of such instrument(s) shall be as binding upon the AUTO-OWNERS INSURANCE COMPANY AT LANSING. MICHIGAN as fully and amply, to all intents and purposes, as if the same had been duly executed and acknowledged by its regularly elected officers at its principal office.

IN WITNESS WHEREOF, the AUTO-OWNERS INSURANCE COMPANY AT LANSING. MICHIGAN, has caused this to be signed by its authorized officer this 22nd day of December, 2023.

ande Holl

Brandi Holly

Vice President

STATE OF MICHIGAN SS.

On this 22nd day of December, 2023, before me personally came Brandi Holly, to me known, who being duly sworn, did depose and say that they are Brandi Holly, Senior Vice President of AUTO-OWNERS INSURANCE COMPANY, the corporation described in and which executed the above instrument, that they know the seal of said corporation, that the seal affixed to said instrument is such Corporate Seal, and that they received said instrument on behalf of the corporation by authority of their office pursuant to a Resolution of the Board of Directors of said corporation.

2029 January 26th My commission expires _

Notary Public

STATE OF MICHIGAN Ss. COUNTY OF EATON

I, the undersigned First Vice President. Secretary and General Counsel of AUTO-OWNERS INSURANCE COMPANY, do hereby certify that the authority to issue a power of attorney as outlined in the above board of directors resolution remains in full force and effect as written and has not been revoked and the resolution as set forth is now in force.

2024 Signed and sealed at Lansing, Michigan. Dated this _____1th ____ day of _ July

WHERS INS CORPORATE SEA SING. MICH

Woodbury, First Vice President, Secretary and General Counsel



LIFE . HOME . CAR . BUSINESS

BOND NUMBER:

BD160085

BID BOND

KNOW ALL MEN BY THESE PRESENTS:

That we, <u>NORTHERN PUMP & WELL INC 6837 W GRAND RIVER AVE LANSING</u>, <u>MI 48906-9145</u> as Principal, hereinafter called the Principal, and Auto-Owners Insurance Company as Surety, hereinafter called the Surety, are held and firmly bound unto <u>UNION TOWNSHIP 2010 S LINCOLN RD</u>, <u>MT PLEASANT MI 48858-9036</u> as Obligee, hereinafter called the Obligee, in the penal sum of <u>Five</u> percent of bid dollars (<u>5</u>% of attached bid) for the payment of which the Principal and the Surety bind themselves, their heirs, executors, administrators, successors and assigns, jointly and severally, firmly by these presents.

THE CONDITION OF THIS OBLIGATION IS SUCH, that WHEREAS, the Principal has submitted or is about to submit a proposal to the Obligee on a contract for DRILL A 12 IN TEST WELL

NOW, THEREFORE, if the said contract be timely awarded to the Principal and the Principal shall, within such time as may be specified, enter into the contract in writing, and give bond, if bond is required, with surety acceptable to the Obligee for the faithful performance of the said contract, then this obligation shall be void; otherwise to remain in full force and effect.

SIGNED AND SEALED this 11TH day of JULY, 2024.

		NORTHERN PUMP & WE	LL INC Principal
David Finkbeiner		By Dale Stewart	·
	Witness		
		Auto-Owners Insurance Co	ompany
	FARING, MICHER		Surety
Susan E. (Thusen		By Miki Conway	
	1 # 4 ¹ 2	Niki Conway	Attorney-in-Fact

Witness



ACKNOWLEDGEMENT BY SURETY

STATE OF MICHIGAN

County of Eaton

On this <u>11TH</u> day of <u>JULY</u>, <u>2024</u>, before me personally appeared <u>Niki Conway</u>, known to me to be the Attorney-in-Fact of Auto-Owners Insurance Company, the corporation that executed the within instrument, and acknowledged to me that such corporation executed the same.

IN WITNESS WHEREOF, I have hereunto set my hand and affixed my official seal, at my office in the aforesaid County, the day and year in this certificate first above written.



7 P. Many lany

Notary Public in the State of Michigan County of Ingham

JEFFREY P MANY NOTARY PUBLIC-STATE OF MICHIGAN COUNTY INGHAM My Commission Expires Jan 26, 2029 Acting in the County of

-	of Union	REQUEST FOR BOARD ACTION
То:	Board of Trustees	Date: August 8, 2024
FROM:	Mark Stuhldreher, Township Manager	DATE FOR CONSIDERATION: 8/14/2024
formal	REQUESTED: Consider approving a Participation ize the prior commitment to provide up to \$ an/GKB Pathway North Connection Project.	č

(Current Action	Х	Emergency	
Funds Budgeted: If Yes	s Acco	unt #	If No	

BACKGROUND INFORMATION

The City of Mount Pleasant is planning to link City parks by adding a one-mile paved pathway connecting the GKB Riverwalk Trail to Mission Creek Park, in part through land within the Township's boundaries along N. Harris Street/Crawford Road north of W. Pickard Road. The city is responsible for project execution.

In 2022, the Township provided \$9,000.00 to support City preparation of the preliminary pathway design plans. On January 25, 2023, the Board of Trustees adopted a Resolution of Intent to collaborate as a funding partner with the City of Mount Pleasant to fund this pathway project (See attached Resolution).

The following is a summary of anticipated project funding amounts and sources:

MDOT Transportation Alternatives Program Grant:	\$400,000.00
City of Mount Pleasant Funding Commitment:	\$525 <i>,</i> 000.00
Charter Township of Union:	Up to \$375,000.00
Estimated Total Project Cost to Mission Creek Park:	\$1,300,000.00

SCOPE OF ACTIVITY

The Participation Agreement commits the Township as a funding partner and will meet the requirement that American Rescue Plan Act (ARPA) funds be committed by December 31, 2024.

JUSTIFICATION

The scope and location of the pathway is consistent with the Township Master Plan and the Greater Mt. Pleasant Area Non-Motorized Plan for development of a regional pathway system.

BOARD OF TRUSTEES GOALS ADDRESSED

Board of Trustees goals addressed (From Policy 1.0: Global End):

- 1. Community well-being and common good
- 2. Prosperity through economic diversity, cultural diversity, and social diversity
- 3. Health and safety

Construction of the pathway will help residents and visitors to engage in a vibrant community life and take pride in their community. Expansion of the Mid-Michigan regional pathway system can further enhance the quality of life in this community that is attractive to a diverse population.

The new pathway will help to provide safe, accessible routes for pedestrians and bicyclists and enhanced access to Mission Creek Park facilities, including Hannah's Bark Park.

<u>Costs</u>

The Township's obligation to support completion of the portions of this pathway project in the Township would be \$375,000.00 with funding provided by the American Rescue Plan Act (ARPA)

TIMETABLE

Final design plans are in the process of being completed. The city plans to complete construction of the pathway in 2025.

RESOLUTION

To approve the Participation Agreement with the City Mt. Pleasant to formalize the prior commitment to provide up to \$375,000 in funding for the Mid-Michigan/GKB Pathway North Connection Project.

Resolved by

Seconded by

Yes: No:

Absent:

CHARTER TOWNSHIP OF UNION ISABELLA COUNTY, MICHIGAN

RESOLUTION OF INTENT OF THE BOARD OF TRUSTEES TO COLLABORATE WITH THE CITY OF MOUNT PLEASANT TO FUND THE 2023 MID-MICHIGAN/GKB PATHWAY NORTH CONNECTION PROJECT

At a regular meeting of the Board of Trustees for the Charter Township of Union, Isabella County,

Michigan held on the <u>25th</u> day of <u>January</u>, 2023:

WHEREAS, in collaboration with the Charter Township of Union (Township), the City of Mount Pleasant, Michigan (City) has initiated a project to link City parks by adding a one-mile paved pathway connecting the GKB Riverwalk Trail to Mission Creek Park that would extend along N. Harris Street/Crawford Road in part through land within the boundaries of the Charter Township of Union (Township); and

WHEREAS, in collaboration with the City, the Township has further proposed to extend this paved pathway north of Mission Creek Park along Crawford Road through land in the Township to establish a new northerly connection point for the Mid-Michigan regional pathway system at or near the Crawford. Road - E. River Road intersection; and

WHEREAS, the City will be responsible for hiring of a professional engineering consultant, preliminary pathway design, and pathway engineering and construction; and

WHEREAS, the City plans to apply for a Transportation Alternatives Program (TAP) Grant from the Michigan Department of Transportation for to help fund this pathway project; and

WHEREAS, this pathway project is consistent with the Township's Master Plan and the Greater Mt. Pleasant Area Non-Motorized Plan for development of a regional pathway system.

NOW, THEREFORE, LET IT BE RESOLVED that the Charter Township of Union Board of Trustees fully supports completion of a paved pathway through land in the Township along N. Harris Street/Crawford Road to Mission Creek Park and further north along Crawford Road to establish a new northerly connection point for the Mid-Michigan regional pathway system at or near the Crawford. Road - E. River Road intersection.

BE IT FURTHER RESOLVED that the Board of Trustees fully supports the City's application for a Transportation Alternatives Program (TAP) Grant from the Michigan Department of Transportation to help fund this pathway project.

BE IT FURTHER RESOLVED that the Board of Trustees commits to the inclusion of an amount not to exceed \$375,000.00 in the Township budget to support completion of the portions of this pathway project in the Township, subject to an annual appropriation action and to a cost allocation plan approved by the Township Manager.

1|Page

The foregoing resolution was offered by <u>Cody</u> and supported by <u>Brown</u>.

Upon roll call vote, the following voted:

Board of Trustees	Aye	Nay	Absent	<u>Abstain</u>
Supervisor Bryan Mielke	X		-	
Clerk Lisa Cody	X			
Treasurer Kim Rice			Χ	
Trustee Connie Bills			Χ	
Trustee Jeff Brown	X			
Trustee James Thering	X		7(

RESOLUTION DECLARED ADOPTED.

Bryan Mielke, Supervisor

27 JAN 2023

Date

CERTIFICATION

I, Lisa Cody, Clerk for the Charter Township of Union, do hereby certify that the foregoing is a true and complete copy of the action taken by the Board of Trustees at a regular meeting held on the <u>25th</u> day of <u>January</u>, 2023. I further certify that public notice was given and the meeting was conducted in full compliance with the Open Meetings Act (Public Act 267 of 1976, as amended).

Lisa Cody, Clerk

1-26-23

Certification Date

Charter Township of Union Participation Contract

This Agreement is made and entered into by and between the Charter Township of Union Board of Trustees, County of Isabella, hereinafter referred to as the "Township Board," and the City of Mt. Pleasant, County of Isabella, hereinafter referred to as the "City," for the following improvements:

Pathway installation between N. Harris St./Crawford Rd. and Mission Creek Park and installation of a crosswalk into the Park across N. Harris St./Crawford Rd.

Funding commitment not to exceed:

\$375,000

Payment to the City in the amount stated above will be made upon receipt of the invoice following completion of the work.

The undersigned City Commission official, by executing this agreement, certifies they are authorized to enter into this agreement on behalf of the City Commission.

City

Township

By: _____ Bryan Mielke, Supervisor

By: _____ Amy Perschbacher, Mayor

City Approval on:

Board Approval on: